15.3.5

Cordova District Fishermen United



P.O. Box 939 Cordova, Alaska 99574 (907) 424-3447 FAX (907) 424-3430

October 5, 1994

Bruce M. Botelho, Attorney General 123 4th Street Dimond Courthouse, 4th Floor Juneau, AK 99811-0300

Dear Mr. Botelho:

Enclosed is a copy of a petition to the Exxon Valdez Oil Spill Trustee Council to hold its upcoming meeting in Cordova. At the time the petition was drafted, it was understood that the meeting would be held on October 31. We now understand that the meeting has been rescheduled for early November.

If there is anything we can do to further encourage you to come to Cordova, please let us know. Thank you for your consideration.

Sincerely,

CORDOVA DISTRICT FISHERMEN UNITED

Dr. Ha 728

Dorne Hawxhurst, Executive Director

cc: Craig Tillery

RECEIVED
Department of Low
AM OCT 17 1994
PM
7/8/9/10/11/12/12/8/4/5/6

PETITION

TO THE EXXON VALDEZ OIL SPILL TRUSTEE COUNCIL TO HOLD ITS UPCOMING OCTOBER 31 MEETING IN CORDOVA

Whereas, the City of Cordova is situated in Prince William Sound and Prince William Sound was the area most affected by the Exxon Valdez oil spill disaster;

Whereas, most residents of the City of Cordova cannot afford to travel outside of Cordova to attend important meetings of the EVOS Trustee Council;

Whereas, the Trustee Council will be considering many important projects for Fiscal Year 1995 funding (such as the SEA research program and the Eyak habitat acquisition) that directly concern the residents of Cordova;

Whereas, the Trustee Council has not met in Cordova before and has never experienced Cordova's hospitality firsthand;

Therefore, be it resolved that we, the undersigned, hereby request that the Exxon Valdez Trustee Council conduct its upcoming October meeting in the City of Cordova.

Name	Signature	P.O. Box	Telephone
Elizabeth Senear	Elydoldh Seren	Box 762	(907) 424-5611
Bill REID Jr	Wm R Reid	BX 1234	424 744 8
MONICA D. RIEDEL	Moniea Rude	Bx 1005	424-3241
SAMES L. Myk	14nd Jams 1. Wille	Box 124	11 424-3421
	PSON Conald Cont	•	1
HEIDI BABIL	1 . 0 00		8 424 7244
Russell E		0.185	424-5102
Every Pertugal	y P.C), BUX 916	7211
Before lo	of p	0 8 0/8/	r 3507
They will	B. P.C	S BOX21S	<u> 5500</u>
Margaret Belle Miche	hon Belle A	tichelson 32	5 5111
Patricia Kallan	der Statuin Ka Michael C. Anders	Dander 227 Be 16	
Heather Mcl	early flatter D.	α	W 2368 7485
Nancy Biro	Janey to	Berel Box	1185 7466
CRAJA BLAU	Chang Bl	an Bo)	c 1562 7555
Chair sho			424-3197
Paul Sm	fortybart B	×233 9	4243421
Mary Jan Jan	Bo	x 15 52.	424-3694
	, ,		

PETITION

TO THE EXXON VALDEZ OIL SPILL TRUSTEE COUNCIL TO HOLD ITS UPCOMING OCTOBER 31 MEETING IN CORDOVA

Whereas, the City of Cordova is situated in Prince William Sound and Prince William Sound was the area most affected by the Exxon Valdez oil spill disaster;

Whereas, most residents of the City of Cordova cannot afford to travel outside of Cordova to attend important meetings of the EVOS Trustee Council;

Whereas, the Trustee Council will be considering many important projects for Fiscal Year 1995 funding (such as the SEA research program and the Eyak habitat acquisition) that directly concern the residents of Cordova;

Whereas, the Trustee Council has not met in Cordova before and has never experienced Cordova's hospitality firsthand;

Therefore, be it resolved that we, the undersigned, hereby request that the Exxon Valdez Trustee Council conduct its upcoming October meeting in the City of Cordova.

Name	Signature	P.O. Box 3ex 2676	Telephone
Christine &	Holmes Chite	EHOL CORDOVA	424-3328
Mark House	John Mach	Hoven cordo	4 424-3143
Fred NEWIRT	4 Food Name	D Box 11	02 424-7670
Jon Betre	nds gan But	ryach Box 14	
/	/ V	/ //	4 424-7170
Kuth HANS	EN Buth	lansen Box 2	302 424-3889
Kay adam	s Kay Ada	ms Box 9	1 4
DONNIS MY	Juice DOM	1/ P.O. B.x	16/1 424-3884
•	ich Robert C.S.	<i>y</i>	
	MEINTS The	/ /	
	EN SIFTA		645 424-4383
	ROCKERT tele		x 2326 424-3204
1	rnard Sol	N// // Y	
Mails Jean &		BN41	424-7311
Juiton A	Jouicki /	& BOX	2232 14.5492
	ERAN My	d - Bt 1	14 424-53/3
RON AND	erson konfin	Duson Box16	194 424-7304

PETITION

TO THE EXXON VALDEZ OIL SPILL TRUSTEE COUNCIL TO HOLD ITS UPCOMING OCTOBER 31 MEETING IN CORDOVA

Whereas, the City of Cordova is situated in Prince William Sound and Prince William Sound was the area most affected by the Exxon Valdez oil spill disaster;

Whereas, most residents of the City of Cordova cannot afford to travel outside of Cordova to attend important meetings of the EVOS Trustee Council;

Whereas, the Trustee Council will be considering many important projects for Fiscal Year 1995 funding (such as the SEA research program and the Eyak habitat acquisition) that directly concern the residents of Cordova;

Whereas, the Trustee Council has not met in Cordova before and has never experienced Cordova's hospitality firsthand;

Therefore, be it resolved that we, the undersigned, hereby request that the Exxon Valdez Trustee Council conduct its upcoming October meeting in the City of Cordova.

Name	Signature	P.O. Box	Telephone
Michael Ohear	y Wikal Olas	1052	7758
C.K. WEAVERLIN	& Mark mas	5. 895	5565
DORNE HAWXHURS	or Dir Hange	t 856	5757
J. Michael No	own Ohlol	ma 130	3564
JUSAN J. DG	u / 8	895	5565
	n Evelyn Brow		5314
	s-Kopchak Banday		126/9178
\sim	er Lap	Beer	<u>3915</u>
	Sadrada		3373
Linden O'To		0 100/e 1875	3123
James N. 6	11.	7010	578/
Steve Wo		Tellow 1371	5765
Rosen J. R.	00 121	- 3×17	1 5657
RSSA	A	12°	31 -3146
Parla 4	Oswalf Pendone	4. Oswalt 130	
<u> </u>		110	
90-	black SEAWA	<i>1</i>	, ,
	oil Jac	and the second of the second o	· 1
	ēy John Kapl	. `	· ·
HORN STOR	Journaph		

Opinion

Support keeps Kenai Fjords whole

By Mark Luttrell

Lucky us. We have the chance to influence a major win-win situation. If we Sewardites act quickly. we can ensure that Seward's major tourist draw, Kenai Fjords National Park, remains whole.

As it stands, about 60 percent of the total park acreage will be conveyed to the Port Graham and English Bay corporations soon. All of that acreage is along the park's coastline, which is the beating heart of the park: That's why a growing number of people visit Seward, With money released by the Exxon Valdez Oil Spill Trustee Council, we can buy a major portion of this land or selection rights to it and keep the park whole."

It's truly a win-win for all parties: A whole ecosystem benefits biodiversity. A whole park protects park-resources. A park free from logging attracts visitors, and visi-

02:07PM

Commentary

tors enhance our community.

So far 1994 has been a recordbreaker for visitation to the park-204,000 people. Sixty-two percent of them came here primarily to see the park. And they didn't come empty-handed. They brought their wallets. The average visitor spent \$72 in Seward. That's \$14,688,000 that was deposited into our economy. Not an amount to put into jeopandy.

On Nov. 2 the trustee council will meet to decide whether they should fund a buyback of these private landholdings. We have the ability to influence their decision. They've been hearing a lot about the Alaska Sea Life Center from Sewardites but not about the buyback. More voices are needed.


By the way, it's not an either/or situation between the Sen Life Center and the buyback. The two are separate decisions to be made by the trustee council. You can help, Write a postcard or letter to the Exxon Valdez Oil Spill Trustee Council at 645 G St., Anchorage, AK 99501.

Tell them that the economy of ... Seward is enhanced by an intact Friends of Kenai Fjords.

park. Tell them that visitors come here to experience pristine nature. Tell them this is a win-win decision for Seward and the sellers, and a good use of the money for which they are entrusted. We need your voice.

Mark Luttrell is a member of

TO: Trustee Council FOR DISTRIBUTION



Mountain Goat (Oreamnos americanus)

Photograph by © D. Robert Franz

Occupying steep mountain slopes of the Rocky Mountains into western Canada and solutheast Alaska, the Mountain Goat can move along hairline ledges of nearly sheer cliffs with relative ease. Single kids are usually born on narrow ledges in May or June and remain with being a large state of the large state of th mother until next year's young is born.




I am vert much in support of the Kene: Foods National Part & DEC But Back proposel - This properties in the Notional Pard's Coastling TRUSTEE GOULCIL area and againstin is Vital for the Continuation of Seward's active Progressive tourism Industry Margaret Anderson P.O. Box 87: Seward MM- 95664

FXXON VALDEZ OIL SPILL TRUSTEE COUNCIL G STREET ANCHORAGE AK 99501

Produced by Beautyway, Box 340, Flagstaff, AZ 86002

Cooperative Publisher with Museums, Parks, and Travel Organizati



Black Bear (Euarctos americanus)

Black Bears, while classed as carnivorous, are actually omnivores. They are found all over Canada, M Alaska, in the West down to northern California, in the Rocky Mountains, and throughout most of the Fast.

Photograph by © Tim Black

Jim Black

Wildlife and scenic photographer Tim Black has photographed subjects from bighorn rams in Canada to orchids in Florida. His images have appeared in Outdoor America, American Forests, Sierra Club calendars, and game and fish publications. He teaches at photo workshops and now lives near Great Smoky Mountains National Park.

whom it concerns

the impact development has on tourism, but more than anything i will be said to see all this industry, as opposed to numerous recreational activities that take place in the Kenai Fjords National Park. I am all for the purchase of this National park don't think there is a better idea. I Am also interested in seeing the seward sea life center project receive Funding. Thank you for putting taking time to acknowledge my letter - you know my views and i hope it pulls toget

Sincerel


EVOS TRUSTEE COUNCIL. 645 G STREET **ANCHORAGE AK 99501**

OCT 2 4 1994

Produced by

Beautyway, Box 340, Flagstaff, AZ 86002

Cooperative Publisher with Museums, Parks, and Travel Organizations. 206



Tufted Puffin (Lunda cirrhata) Photograph by John W. Warden

The Tufted Puffin is characterized by the down-curved yellowish tufts hanging behind the eyes. P N Feeding at sea, this pigeon-sized bird can most often be found perching on a sea cliff.

I whom It may concern:

I am so impressed with

the Park Service a Kinai Fjords

Park. Please fund generously

to evable them for additional

loud parchase.





DECEIVE OCT 24 1994

TRUSTEE COUNCIL

EXXON UALDEZ OIL SPILL TRUSTEE COUNCIL 645 G STREET ANCHORAGE AK 99501


Lincenty, Rumany Devlin

Produced by

Beautyway, Box 340, Flagstaff, AZ 86002 Cooperative Publisher with Museums, Parks, and Travel Organizations.







Black Bear (Euarctos americanus)

Black Bears, while classed as carnivorous, are actually omnivores. They are found all over Canada.M Alaska, in the West down to northern California, in the Rocky Mountains, and throughout most of the Fast 22 OCT



OCT 2 4 1994

TRUSTEE CAMPON

Photograph by © Tim Black

Jim Block

Wildlife and scenic photographer Tim Black has photographed subjects from bighorn rams in Canada to orchids in Florida. His images have appeared in Outdoor America, American Forests, Sierra Club calendars, and game and fish publications. He teaches at photo workshops and now lives near Great Smoky Mountains National Park.


am vert much in support of the Here: Evords National Parts But Back proposel. This properties in the National ford Court ligne area and acquisition is Vital Efor the continuation of seward's action progressive towism Industry -Margaret Anderson 1.0.130 87; Seward AM- 95664

EVOS TRUSTEE COUNCIL 645 G STREET ANCHORAGE AK 99501

Produced by

Beautyway, Box 340, Flagstaff, AZ 86002

Cooperative Publisher with Museums, Parks, and Travel Ortun.



CSPS 1993

Please support fends for Killer Whorle Monitor in the Sovel because of continuly by Professional AK Scientists and 1 Me Cost-effectiveness of proposal # 95013 - Please also support Judy for studying the vole of Killer wholes in the prince wither sond ecosysten -Neietle Bour



October 20, 1994

Daken Valdez oil SPILL Tenstee Council

Exxon Valdez Oil Spill Trustee Council 645 G Street Anchorage, Alaska 99501

To the Exxon Valdez Oil Spill Trustee Council,

I am writing to express my concern about the future of the Kenai Fjords National Park land that will soon be conveyed to the villages of Port Graham and Nanwalek. Since the oil spill in 1989, habitat acquisition has been one of the foremost solutions in helping to reestablish the ecologic and economic balance of southcentral Alaska. The National Park Service does not have the money to buy much land to do this, but the Oil Spill Restoration Fund does, and now has the opportunity, with both Port Graham and Nanwalek interested in selling all or part of their land back to the Park. Since the land in question is also some of the area's most often frequented recreational land in one of Alaska's most popular parks, this would be the best thing that that money could buy to protect both the area's economy and the area itself. I am urging you to please keep these issues and the future of this land in mind as you decide upon the allocation of the Fund monies at the November 2 meeting.

Sincerely,

Xantha S. Bruso P.O. Box 221147

Anchorage, AK 99522

X.Bruso
POBOR221147
Anchorge, AK
99522

Exxon Valdy Oil Spill Trustee Council


645 G. St.

Anchorge, AK 99501

PLEASE COPY THIS LETTER TO ALL COUNCIL MEMBERS.

THANK YOU. S.R.B.

GERALD R. BROOKMAN. 715 MUIR AVENUE Kenai, Alaska 99611 October 21, 1994



To:

The Exxon Valdez Settlement Trustee Council 645 "G" Street Anchorage, Alaska 99501

EXXON VALUEZ OIL SPILL TRUSTEE COUNCIL

Dear Sirs:

I am writing to you at this time to express my concern about certain areas which I believe are deserving of protection, and which I urge the council to act favorably on, as soon as possible.

In the Cordova area, I strongly urge that the council act to protect Port Gravina, Sheep Bay, and Simpson Bay. I urge that the council purchase all of the timber rights belonging to the Eyak Native Corporation, in this area.

In the Kodiak-Afognak Island group area, I urge that the council act to purchase all of North Afognak Island, giving the highest possible priority to the Pauls and Lauras Lakes area.

I have spent time in the above mentioned areas, beginning in 1958, and I consider them very important wildlife habitat. I believe that their value as wildlife habitat is as important to the public as their economic value as timber sources for monetary income to their owners. For the council to purchase them to protect their wildlife habitat values would benefit both the public at large, and their owners, monetarily, a "Win-Win" situation.

I realize that the financial resources available to the council are limited, particularly relative to the amounts which would be necessary to pay for all the projects and ideas brought before it. I do appreciate the good work and great efforts by the council in the past, and hope that they will continue; I would like to express my thanks for these efforts.

Sincerely.

Gerald R. Brookman

GERALD R. BROOKMAN 715 MUIR AVENUE KENAI, ALASKA 99611





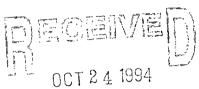
Exxon Valdez Settlement Trustee Council
ATTENTION: Jim Ayers, Executive Director
645 "G" Street
Anchorage, Alaska 99501

Pam Vincent

October 20,1994

Jein Ayera, Execuline Director
Exxon Valdez Settlement Truster Couxuil
645 G Street
Anchorage, AR 99501

Re: Exxon Valdez Frends



CENSUES COUNTY

Dear Mr. ayers:

I appreciate your efforts in negotiating to truf to protect the fish, wildlife, and recreational areas in the spill affected area.

The following are my feelings regarding use of the support from the Existen Valdez oil spiel. I emphatically support the purchase of timbered wild lands that support the best wildlife habitat in the spill zone. are the best wildlife habitat in the spill zone. I swould like to see you purchase the northern

Afognak Island section of forest, including the Paul's and Laura's Lakes area (the highest fislogically rated area in your study).

I would additionally like you to purchase the Eyak Corporation lands near Cordova including Port Gravina, Sheep Bay, and Simpson Bay, and I wrong you to spurchase all of Eyaks timber rights. I feel that Clearlettings is so devastating and severe that the land is never the same again, and timber harvesting also destroys the valuable wildlife habitat which can sever (at least in our or our children's lifetimes) be replaced. Once its gone, its gone forever!

Enclosed are six additional copies of my letter. They are for each of the council members. Thoules again for your time and effort in these negotiations.

Pan Vincent (resident of alaska) 233 East 23 rollie, since 1963) Onchorage, ak 99563 Pam Vincent 233 East 23rd Avenue Anchorage, AK 99503





Jim Ayers, Executive Director Exxon Valdez Settlement Trustee Council 645 G Street Anchorage, AK 99501 To Jim Ayers, Director of the Exon Valdez Oil Spill Council and its six trustees:

I'ld like to express my concern over the future of the Kenai Fjords National Park lands. As I understand it, there is a very real possibility that much of the Park is to be turned over to the Port Graham and Nanwalek Native Corporations as a result of the Native Claims Settlement Act of 1971. If this happens, these now protected lands would be open for development. This would not only alter the near pristine state they are in now, but could also threaten the marine life that is so closely connected to the Park. We already know the future of the sealions in southcentral Alaska is at risk. More boat and land traffic would not help bring back their numbers. The Exon Valdex oil spill weakened the fragile chain of life on the outer coast as well as some of the fjords. We must continue to protect and preserve these unique lands that so many marine species depend on.

Seward has witnessed Kenai Fjords National Park grow and develop as a positive addition to the health and economy of the people here. Many make their livelihoods from the visitors that come to enjoy the Park. And, the visitors leave with an experience that probably will never be duplicated. I count myself among the lucky ones to have experienced an overnight trip there. Watching a Minke whale swim just offshore of my camp and feeling the excitement as a huge bull sealion trailed

behind my kayak are images and feelings I will never forget.

Kenai Fjords National Park is everyones to enjoy and watch over. It must remain that way for future generations of people and sealife. I hope the Trustee Council sees it that way too and uses its financial resources to insure the future of the Park as we know and love it now.

Liz Poletti

a concerned Seward citizen

cc: The Seward Phoenix Log



Liz Poletti PO Box 2068 Seward, AK 99664







EXXON VALDEZ OIL SPILL TRUSTEE COUNCIL

Jim Ayers, Executive Director Exon Valdez Oil Spill Trustee Council 645 G Street Anchorage, AK 99501 October 13, 1994

Jim Ayers, Executive Director Exxon Valdez Settlement Trustee Council 645 G Street Anchorage, Alaska 99501

RE: Exxon Valdez Funds

ENXON VALUEZ ON SPILL TRUSTEE CONTROL

Dear Mr. Ayers:

Thank you for your efforts in your negotiations thus far in trying to protect the fish, wildlife and recreational areas in the spill affected area.

I am writing to let you know my feelings regarding use of the funds from the Exxon Valdez oil spill. I very strongly support the purchase of timbered wild lands that are the best wildlife habitat in the spill zone. Please purchase the Northern Afognak Island section of forest to include the Pauls and Lauras Lakes Area (the highest biologically rated area in your study).

I would also like you to focus on purchasing the Eyak Corporation lands near Cordova to include Port Gravina, Sheep Bay and Simpson Bay and I urge you to purchase all of Eyaks timber rights. Clearcutting is so devastating and severe and the land is never the same again. Timber harvesting destroys valuable wildlife habitat which can never (in our lifetime and our childrens) be replaced. Once gone, it is lost forever.

I am enclosing 6 copies of this letter for all of the council members. Again I thank you for your time and efforts thus far in these negotiations.

Sincerely),

Terry L. Cummings

6740 East 10th

Anchorage, Alaska 99504

Alaska resident of over 30 years

T. Cummings 6740 E. 1044 Anchorage, AK99804



Jim Ayers, Executive Director Exxon Valdez Settlement Trustee Council 645 G Street Anchorage, Alaska 99501

Exxon Valdez Oil Spill Trustee Council Restoration Office 645 G Street, Suite 401 Anchorage, Alaska 99501-3451

October 17, 1994

To whom it may concern,

I am writing to express my support for the Exxon Trustee Council to allocate money from the oil spill restoration fund for the buying of Termination Point, 1028 acre tract of land located on the northeast end of Kodiak Island.

I recently became concerned over this past year when I heard of the planned logging of Termination Point by the owners, Lesnoi Inc. Lesnoi Inc. have been currently logging their land on Afognak and at the other end of the road system at Chiniak and are now scheduling to log Termination Point in 1995. I have witnessed the destruction that this logging is doing to Kodiak Island and suggest that you strongly consider this proposal to save Termination Point.

Termination Point represents a unique habitat of Sitka spruce with a variety of understory shrubs and wildflowers. Wildlife includes seabirds, raptors, bears, Sitka deer and the marbled murrelet. Not only does this land support a diversity of flora and fauna but for many of the residence of Kodiak, Termination Point has become a remote recreational area that is accessible by the road system. The recreational uses range from hiking, birding, cross country skiing to hunting and fishing on the adjacent anadromous salmon stream.

The logging of this area would mean the elimination of this ecosystem and an unmeasurable loss to the people of Kodiak. The devastation from the logging of the other areas around Kodiak is an example of the consequences of this liquidation of timber. It is clear that Kodiak and Alaska are not immune to clearcutting but the devastation is even more severe in such a pristine environment. Alaska represents one of the last of the truly pristine places in North America and everything should be done to preserve this place for the future.

I believe the Trustee Council has the unique opportunity to secure the quality of this environment and if funding for habitat restoration is available to acquire this property or the timber rights this should be done.

Sincerely,

Carrie Worton Kodiak Resident

D) [[] /[] D] OCT 2 1 1994

Film ISBAZ GL SPILL TRUSTEE COUNCIL Carrie Worton
2987 Spruce Cape Road, #3
Fooliak, Ak
99615





DOCT 2 1 1994

EXXON VALDEZ CH. SPILL

EXXON VALDEZ CH. SPILL

Exxon Valdez Oil Spill Trustee Council Restoration office 645 & Street, Suite 401 Anchorage, AL 99501-3451 To: Jim Ayers, Executive Director
Exxon Valdez Settlement Trustee Council
645 G Street
Anchorage, Alaska 99501
Please copy to all Council Members, thanks.
Fax: 276-7178

My name is Erick Carpenter, and I would like to start by saying "thank you" for the work you have done. I would like to throw in my two cents worth and ask that you on the council give some serious thought into purchasing the lands of Port Gravina, Sheep Bay, Simpson Bay, and Northern Afognak Island. I used to live in Cordova, and I have recently seen the results of the clear cutting around Sheridan Glacier.... I worked in the canneries and I would often go out to Sheridan to sleep for a few hours before returning to the plant. Needless to say, it is no longer a view that I would recommend to anyone.

I have a hard time with the fact that, one, this wood isn't even being kept in the U.S. and ,two, is being sold at a loss to the Far East. I also noticed that most of the "Alaska Loggers" are now living in Washington where they moved from, in order to harvest the trees. I probably wouldn't mind clear cutting a few acres either, as long as it was not in My backyard. Well, it isn't their backyard, and I too would raise a stink if some "tree hugger" was trying to take away my \$70,000.00 a year job.

Well, I'll get down off my soapbox, and ask that you folks go out to these areas (if you haven't already) and take a close look, not off a boat or in a plane, but go into the woods and see it up close, it has a beauty that is something else. I would really appreciate it if you could find a way to keep these lands preserved and ask these folks that are logging it to find a less traumatic way of developing our resources. I once again thank you for your time and wish you all the luck.

Godspeed Erick N. Carpenter

2611 Lyvona Lane Anchorage Alaska 99502-5454

Mary's Message

October 23, 1994

Jim Ayers, Executive Director

Exon Valdez Settlement Trustee Council

This note is in regard to land in Prince William Sound and Northern Afognak Island. Please prevent clearcuts in these areas!!!

Please do not let human greed destroy Port Gravina, Sheep Bay and Simpson Bay. Purchase all of Eyaks timber rights, especially North Afognak Island, priortizing the "Pauls and Lauras Lake Area". Remember that this is the highest biologically rated area in your study!

Deforestation is a threat to the human race. Help mankind survive by saving the few remaining forests on earth. Keep trees alive and perhaps we will survive.

Thank you for your efforts!

Sincerely,

Mary Alta Buckingham

To: Exon Valdez Settlement	From : Joe & Mary Buckingham
For Information Call: 907-243-6561	At: Alaskan Renaissance Booksearch
Pages: 1	My Fax Number : 907-243-6561

Mary's Message

October 23, 1994

Council Members

Exon Valdez Settlement Trustee Council

This note is in regard to land in Prince William Sound and Northern Afognak Island. Please prevent clearcuts in these areas!!!

Please do not let human greed destroy Port Gravina, Sheep Bay and Simpson Bay. Purchase all of Eyaks timber rights, especially North Afognak Island, priortizing the "Pauls and Lauras Lake Area". Remember that this is the highest biologically rated area in your study!

Deforestation is a threat to the human race. Help mankind survive by saving the few remaining forests on earth. Keep the trees alive and perhaps the human race will survive.

Thank you for your efforts!

Sincerely,

Mary Alta Buckingham

To: Settlement, Exon Valdez	From : Joe & Mary Buckingham
For Information Call: 907-243-6561	At: Alaskan Renaissance Booksearch
Pages: 1	My Fax Number : 907-243-6561

Afognak Wilderness Lodge

SEAL BAY, ALASKA 99697

CATERING TO ADVENTUROUS VACATIONERS . PHOTOGRAPHERS . FISHERMEN . HUNTERS

Radio Phone Contact: (907) 486-6442

FAX: (907) 486-2217

ROY & SHANNON RANDALL
Owners & Operators

October 21st, 1994.

Jim Ayens, Executive Dinector, EXXON VALDEZ TRUSTEE COUNCIL, 645 "G" Street, Anchorage AK 99501

FAX: 276-7178

RE: North Afognak Island purchase

Dean Mr. Ayens,

We have Lived and operated our lodge in the heart of North Afograk Island for the past 21 years and have lived here for 9 years previous to that...since 1964. We ourselves know that it is one of the choicest pieces of real-estate in the State of Alaska and through the years, this has been often confirmed by our international clientele (who have seen most of the better portions of this globe). As you know, the ADFGG habitat staff that works with the Trustee Council has also rated N. Afograk as the highest quality lands in the State.

Because of this up-front knowledge of the high quality of these lands, the

initial punchase of 42,000 acres was made in the Last year.

Please vote to ADD ON these contiguous lands for an even larger State Park preserve that will be protected from logging. This is all that is left of this great jewel...which all the Kodiak Island area inhabitants great prize.

Afograk Joint Venture is eagen to sell. The local people are eagen to have you buy. You have all the data that proves it to be a wise choice. Please follow through.

We are all arxious to see the desires of the people met in our area and trust that your good judgement will align with ours.

Condially,

Shannon Randall,

Afognak Wildenness Lodge.

10-17-94

Regards to the Trustee Council:

I am writing about the purchase of Northern Afognak Island, I am well aware of the logging operations here on Kodiak Island, the Native Corporations are logging their resources for capital gains, and I would hate to see that happen to beautiful Afognak. Already there are more plans to log Chiniak, and I have a beautiful acre in Monashka Bay I have been trying to keep in a pristine state.

Please purchase all of North Afognak Island especially the Pauls and Lauras Lakes area, it is the highest biologically rated area in your own study.

Thank you for your time and effort and please make sure my letter is copied to the Council Members.

Sincerely Corinne Estelle Ferre'

DEC.E.VED 0CT 2 1 1994

EXMON V. - 1. ON THELE LAUSTEE STREET

BOX 3321 Kodiak Jim Ayers, Executive director

Alaska Painforest Campaign Hotto tot. Exxon Valdez Settlement Trustee Counsil 645" 6" Str. Anchorage, AK 99501 The Exxon Valdez Trustee Council 625 G Street Anchorage, AK 99501



EXXON VALDEZ OIL SPILL TRUSTEE COUNCIL

Re.: Land Acquisition North Afognak Island

Two years ago I visited the Laura Lakes area near the northern shore of Afognak Island and was very impressed with the great natural beauty of this area. An old Forest Service cabin still tells of the past history of public ownership of this old growth forest. This wooded lake district and the adjoining coast is still pristine habitat for wildlife of a great variety. It is now acutely threatened by logging. I hope this area can become part of the adjoining State Park at Seal Bay to create a more intact coastal ecosystem for the many species of animals that have become impacted by devopment and exploitation of the adjacent land and streams.

I hope that in the long list of proposed land aquisitions this area of northern Afognak Island, Shuyak Strait and the small parcel at Monashka Bay/Termination Point near Kodiak feature prominently as candidates for purchase with Exxon money.

Sincerely.

Hans U. Tschersich

HU Tschesich 1423 Baranof Kodish AK99615



Exxon Voldez Trustee Conna? 625 G Street Anchwage, All 99501 Jim Ayers Executive Director Exxon Valdez Oil Spill Trustee Council 645 G Street Anchorage, AK 99501

Dear Mr. Avers, and Trustee Members,

I support the Kenai Fjords National Park buyback of parklands from the Port Graham and Nanwalek Native Corporations. The coastlands of the Fjords are truly the heart of the park. It is a rich and productive habitat for wildlife, as well as the part most accessible and visible to most visitors.

I have lived in Seward for 14 years. Eleven years ago, I was fortunate to kayak with my husband from the beach in Seward around Aialik Cape and into Harris Bay, Northwest Lagoon, over to Pederson Glacier and back. Shortly after leaving Seward, I saw few further signs of human activity, save an occasional fishing boat. It was a fantastic trip. Our USGS maps showed solid land where we paddled up to the face of tidewater glaciers in NW Lagoon. The glaciers had retreated so quickly, that mapping couldn't keep up with the dynamic ice. We felt like explorers on the barren landscape.

In contrast, on a recent tour of Resurrection Bay by tour boat up the other side of the bay, we saw beautiful stretches of coastal rainforest as expected. Then, suddenly, buildings popped into view. These, I understand, are parcels obtained by the homesteading act. I was not pleased to see them, nor to motor directly up to one home site, thanks to the deep water, and peep around. They could not be delighted to see tour boats every day either. Knowing these people lived there, and seeing copious evidence of that fact certainly detracted from the wild experience we were expecting.

This is what could happen to the other side of the bay if private inholdings such as fish camps, cabins, lodges or other building activity in the Park are allowed. It disrupts the integrity of the ecosystem and the visitor's experience as well.

This issue has not received as much coverage as it should. Many residents and visitors from both Alaska and around the world would appreciate the protection of as much of this beautiful fjord lands as possible for now and future generations.

Sincerely, Carol Susuold Carol Griswold P.O. Box 1342 Seward, AK 99664 224-5620

OCT 2 1 1994

EXX. UH. SPILL

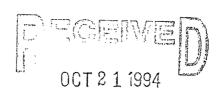
1342 The American 122 Seward AK 99664 Jim Ayers Executive Director Erron Valdez Oil Spill Trustee Council Trustees 645 G Street Anchorage AK 99501



Aerial View of McCarty Fjord The American Music Kenai Fjords National Park, Alaska McCarty Glacier in the distance and Dinglestadt Glacier on the left tumble toward McCarty Food, the longest (23 miles) glacial fjord in the park. Fjords are formed by glaciers carving out valleys below sea level. 20 OCT bar Council Members " OCT 2 1 1994 TRUSTEE COUNCIL continue to have visitors increase **EVOS TRUSTEE COUNCIL** 645 G STREET **ANCHORAGE AK 99501** Produced by Beautyway, Box 340, Flagstaff, AZ 86002 WOOD Friday Hong Kong Cooperative Publisher with Museums, Parks, and Travel Organizations.

Oct. 17, 1994

Jim Ayers, Exxon Valdez Settlement Council 645 G St. Anchorage, Ak 99501



EXXON VALDEZ OIL SPILL TRUSTEE COUNCIL

Dear Jim:

This is our second letter, but we feel very strongly about this issue of using Exxon settlement monies to purchase Native corporate forest lands so they may be saved for the enjoyment of future generations.

We ask you to continue negotiating with Eyak Corporation for a complete buy back of their lands, especially including Port Gravina, Simpson Bay and Sheep Bay. We feel the same about North Afognak Island. Please purchase all of this area with a priority—on the Pauls and Lauras Lakes Area since it is regarded as the highest biologically rated area in your own study.

Thank you very much.

Sincerely,

Frank and Jennifer Keim

Box 54

Marshall, Alaska

99585

P.S. Also a hearty thanks from both of us for your past negotiations and purchases.

F. Kleus Marshall 99585

Jim Ayers, Efec. Director Kexx on Valdey Settlement Council 645 Eg St. Anchorage, AK 99501 * LaDonna J. Stafford P.O. Box 509 Kodiak, AK 99615

Jim Ayers, Executive Director
Exxon Valdez Settlement Trustee Council
625 "G" Street
Anchorage, AK 99501

October 21, 1994

This is in response to the ads and articles that have been in the Kodiak Daily Mirror and arrived in mail boxes in Kodiak.

I am strongly opposed to the Exxon Valdez Trustee Council buying any more land on North Afognak and closing it to logging.

How can the Council justify buying timber land and putting hundreds of people out of work, with money awarded to restore damage done to property and wildlife by the oil spill? Timber lands and wildlife located miles from the beach suffered no harm from the spill. The flyer that came in the mail stated "the road system has led to ever shorter seasons," (hunting) "tighter permitting systems, and lost hunter opportunities." I have lived on Afognak since 1986. The deer season has never been shortened. has been some adjustments to the elk seasons. However, I have not seen evidence that the logging activity on Afognak is the cause for that. There is no evidence given to support the statements printed in the flyer. Perhaps such events as someone flying above a herd of elk and causing a large number of the elk to run off a rocky cliff has something to do with the decline of numbers. If there is actually a decline. Or perhaps it is because of certain people bringing in influential people to hunt and shooting their elk for them. One person is responsible for shooting three elk for the people he brought over. Has anyone thought that maybe the hunters are hurting the hunting? Not the responsible hunter , but the ones who come here and take illegal numbers of both deer and elk. Then they leave and go back to their cozy wood homes, enjoying the heat from their wood burning stoves and sit around and condemn the logging activities. Activity most of them have no first hand knowledge of. It is these acts listed above that have affected the hunting seasons and the animal count, not the logging. I an not sure who is doing the counting, but in the eight years I have lived here, I have not seen a decline in the numbers. Any drive out the roads at any time of the year, has rewarded us with sightings of wildlife.

The logging activities on Afognak are carefully monitored and regulated by several state agencies. Koncor spends thousands of dollars reseeding the logged area. They monitor the regrowth and of an area is growing back thin, they reseed or replant that area.

Has anyone taken the time to spend a couple of days out here to see the care that is taken as the timber is harvested? Or rosee the work that is done to insure the trees grow back healthy?

The logged areas allow an abundance of tender green growth, which provide excellent feeding ground for the deer and elk. An over mature forest doesn't allow the green growth on the forest floor. The spruce trees on Afognak are so limby it is hard for the sun to shine through. Yes, the trees are need to provide a canopy of protection in the winter. That is why considerable time and money is put into the selection of each area to be logged. Areas are left to provide that protection.

There is a lot of wrong information being presented by people who do not live in the forest of Afognak. Most of these people have never even seen the island.

Timber is a newable resource providing jobs to hundreds of people on Afognak. We take pride and care in doing our work here. We, too, want to enjoy the beauty of the forest and wildlife for years to come.

When will the American public wake up to the problem. The "environmental" groups main concern is not protecting the environment or wildlife, it is to stop industry in America. I worked in Washington, D.C. for a few years and saw first hand their tatics. It is just not the logging that they are opposed to, it is also mining, oil development and fishing.

Unfortunately, we can not all became government employees when the logging jobs are stopped. The people involved in the industry are going to have to stand up against these attacks.

Using Exxon Oil Spill settlement money to acquire land and making that land a state park...great. But who pays for the management of that park? And at a time that seventeen State Parks were closed for lack of funds. A numbers of these closed parks were ones that were accessible to be enjoyed by all. The Afognak State Park is not accessible to the majority of the people. Most of us could not afford to charter planes to the area. Living on Afognak, I know first hand the cost of flying to the island. Just from Kodiak to Afognak, the cost can be as high as \$200.00 one way. So all the State has done is created a rich man's playground. Afognak Wilderness Lodge was a big promoter for the purchase of the Seal Bay area for the Afognak State Park, as their lodge is located there. This makes their lodge and guide services more attractive to attract more hunters to kill more deer and elk. Where is the justice!!

As I was typing this, the Kodiak Daily Mirror printed a letter from Tim Bristol of The Alaska Rainforest Campaign. In that letter he states what the Afognak area looks like from a jet as he flew over. That's just the point, as he flew over. Has he taken the time and the effort to see what is really happening on Afognak?

LaDonna Hataford

TO: EXXON DALDEZ TRUSTER COUNCIL
RE: LAND PROTECTION

I am SCHDING YOU a Short NOTE to express my CONCERD for PROTECTIALS DUR ENDIRON MEDT.

Please CONSIDER FUNDING the following AKEAS that AKE IN APPARENT RISK of beiNG domaged.

- POET GRADINA, Sheep Bay, Simpson Bay - EYAK CORPORATION lands Mear CORDODA - Please purchase All of AfogDOK Island especially the Pauls & Lauras Lakes Area.

Thank you for All your hars work And ATTENTIOD IN these MOTTERS.

Side of Mark



ALASKA OUTDOOR COUNCIL

2932 C Street, Suite B Anchorage, Alaska 99503 (907) 563-4AOC FAX: (907) 561-0800

OCT 2 0 1994

EXX SEE GOUNGIL

October 18, 1994

James Ayers, Executive Director Exxon Valdez Settlement Trustee Council 645 "G" Street Anchorage, AK 99501

Re: Letter of support for North Afognak game habitat acquisition

Mr. Ayers,

The Alaska Outdoor Council (AOC) supports proper management of coastal and interior forest, fish and wildlife habitat located within the Exxon Valdez spill affected area and elsewhere.

The AOC is an umbrella organization of over 40 Alaskan outdoor clubs, plus individual members. Our membership numbers approximately 10,000 Alaskans. AOC's first goal is to perpetuate the natural resource base upon which members activities depend. Our second goal is to insure equality of access and use of these natural resources.

Currently public support is being solicited for three large parcels located on Northern Afognak and Central Shuyak Island, KIB01, AJV01 and AJV03. Each of these three parcels has been assigned a ranking of high potential restoration benefit.

AOC supports the state purchase of these three parcels with Exxon Valdez spill settlement funds.

AOC will lobby the state legislature to protect access to and sustained yield consumptive uses of renewable resources located on these three parcels, if indeed these lands are acquired by the State of Alaska.

Thank you for considering our interest in the wise use of Alaska's habitat and resources

Please, I would ask that this letter of support be forwarded to all the Exxon Valdez Settlement trustee Council members.


Sincerely

Rod Arno


President, Alaska Outdoor Council

C.C.

Grea Petrich







JAMES AYERS EXXON VALLEZ SETTLEMENT TRUSTEE COUNCIL 645 "G" STREET ANCHORAGE, AK 99501

Kristian H. Erickson 19629 Sunnyside Dr. N., #N-101 Seattle, WA 98133-2716

October 17, 1994

Jim Ayers, Executive Director Exxon Valdez Settlement Trustee Council 645 "G" Street Anchorage, AK 99501



Dear Mr. Ayers:

I grew up hearing frontier stories of my relatives who figured prominently in the history of early Washington State and the Territory of Alaska. I enjoyed the wilderness of western Washington-but throughout my life I watched it disappear to logging and development. In a few regions, the foresight of community leaders helped save big blocks of land, especially in the North Cascades. In other places, the salmon and wildlife habitat vanished before anyone really understood what was happening and how valuable it all was.

One thing nearly everyone agrees on these days: Not enough was saved to preserve the quality of life we all want, to say nothing of fishing and hunting resources.

In recent years, on my trips to South-central and Southeast Alaska, I have watched the wilderness be devoured with the same type of ignorance that we showed in the Lower 48 a few decades ago. It has been deeply distressing.

But now, there has been a small but wonderful stroke of luck. Through the Exxon Valdez disaster, money has become available to save some of the most valuable rainforest! You and your committee have a wonderful opportunity to make a great and lasting contribution to the future of Alaska.

I urge you focus high priority on setting aside by purchase as much of the coastal rainforest ecosystem as possible. I urge you to purchase all of North Afognak Island. Once that is accomplished, then I urge you to pursue the Eyak Corporation lands in the Cordova area, especially Port Gravina, Sheep Bay and Simpson Bay.

You are charged with a great responsibility, and you are doing a good job. Remember that you have an opportunity to mark Alaska's historical development. The finest praise of your actions won't be heard until well into the next century. Act with this in mind.

(May I ask that you circulate this letter to the other members of the committee?)

Sincerely.

(Mr.) Kristian H. Erickson

KRISTIAN ERICKSON)
19629 SUNNISIDE DR. N. #NIOI
SCATTLE WA 98133





Tim Ayers, Executive Director

Exxon Valdez Settlement Trustee

Council

645 "G" 5t.

Anchorage AK 9950/

9 1 2 9 0 1 1 1

Wavetamer Kayaking

KAYAK KODIAK TOURS - KAYAK KATMAI ADVENTURES FEATHERCRAFT FOLDING KAYAKS - NECKY KAYAKS - ACCESSORIES POB 228, Kodiak, Alaska 99615 - PH & FAX: 907-486-2604

October 19,1994

Jim Ayers, Executive Director Exxon Valdez Settlement Trustee Council 645 G Street Anchorage, AK 99501

EXXON VALDEZ OIL SPILL

TRUSTEE COUNCIL

Dear Mr. Ayers,

I hope I am one of many Alaskans concerned about the acquisition of Eyak Corporate lands at Port Gravina, Simpson Bay and Sheep Bay and the timber rights for all of Eyak's holdings. I am equally concerned about the acquisition of lands at Paul's Lake and Laura Lake on Afognak Island.

All one has to do is to fly over these areas that are still in their natural state and then fly over areas clear cut to understand the esthetic and spiritual value of these lands. Researching the biodiversity of these same areas and the potential for long-term, sustainable and non-consumptive use gives one an even clearly understanding of the need to protect these areas.

I encourage you to express these concerns to the members of the council. I appreciate their regard in other issues that have arisen and hope that the areas mentioned above can be secured for future generations.

Thank you for your positive and successful efforts to this point.

Sincerely,

Wavetamer Kayaking

TRADE ASSOCIATION OF SEA KAYAKING ALASKA WILDERNESS RECREATION & TOURISM ASSOC.
KODIAK ISLAND CONVENTION & VISITORS BUREAU ALASKA VISITORS ASSOCIATION/KODIAK CHAPTER

WAVETAMER KAYAKING

KAYAK KODIAK TOURS P.O.B. 228 KODIAK, ALASKA U.S.A. 99615



M. Jim Ayers, Eser. Dir. Exxon-Valdey Settlement Trustene Council



Holgate Arm Kenai Fiords National Park, Alaska The / Photograph Courtesy National Park Service Holgate Arm, located on the west side of Aialik Bay, is a destination for visitors on one and wildlife boat trips. This glacier, unnamed, is seen by visitors on the way to Holgate Glaciers From the Oil Spill Restoration Jures purchase This land in the KE Aialik Bay and see the Hanty it gim Kinnes EVOS TRUSTEE COUNCIL. Alaska Natural History Association P.O. Box 375 645 G STREET **ANCHORAGE AK 99501** Co-Producer Post Office Box 1727 Seward, Alaska 99664 Produced by Beautyway, Box 340, Flagstaff, AZ 86002 C710 Cooperative Publisher with Museums, Parks, and Travel Organizations.



Aerial View of McCarty Fjord Kenai Fiords National Park, Alaska McCarty Glacier in the distance and Dinglestadt Glacier on the left tumble toward McCarty Fjord, PM the longest (23 miles) glacial fjord in the park. Fjords are formed by glaciers carving out valleys below sea level. 19 OCT Please buy back the land 1994 the Kenai Tyrkerai Fjords
National Park The Community of OCT 2 0 1994 TRUSTEE COUNCIL McCarty Fiord in Seward. People **EVOS TRUSTEE COUNCIL** 645 G STREET **ANCHORAGE AK 99501** Produced by Beautyway, Box 340, Flagstaff, AZ 86002 Cooperative Publisher with Museums, Parks, and Fave Organization



Pederson Glacier

Kenai Fjords National Park, Alaska Photograph by © Maria Gillett, NPS

Pederson Glacier and Pederson Lagoon are popular among kayakers in Kenai Fjords National 18 OCT Park's Aialik Bay. Fjords are formed as glaciers slowly retreat, carving steep-walled valleys which fill with ocean water. The large blocks of ice at the terminus of the glacier are called serace 1994 which form as the glacier calves along crevasse systems.



10/12/94

DEAR TRUSTER COUNCIL,

I support the boy back of notice lands within Kenin tjonds National Park I do not support development or logging along the coast of the Park which has been so appreciated by tourists and residents alike

finerely, Bell Hearn POBOX 2612 SEWARD AX 99664.2612

Co-Producer

Alaska Natural History Association

Post Office Box 1727 Seward, Alaska 99664

Produced by

Beautyway, Box 340, Flagstaff, AZ 86002


Cooperative Publisher with Museums, Parks, and Travel Organizations.

OCT 2 0 1994

TRUSTEE COUNCIL

EVOS TRUSTEE COUNCIL 645 G STREET ANCHORAGE AK 99501





10/17/94 Tufted Puffin (Lunda cirrhata) Photograph by John W. Warden The Tufted Puffin is characterized by the down-curved yellowish tufts hanging behind the zeyes. PM Feeding at sea, this pigeon-sized bird can most often be found perching on a sea cliff. 19 OCT Year EVOS Trustees: By all means, please release money to penchase landholdings OCT 2 0 1994 within Alnai Fords NA. Seward's economy, my brilihood EVOS TRUSTEE COUNCIL depends on a steady tourism 645 G STREET ANCHORAGE AK 99501 flow. Without a whole lauk or a park That's logged and restricted, the foursts wont come. This is a worthy project. Sincerely, mark Juttrell Beautyway, Box 340, Flagstaff, AZ 86002 Cooperative Publisher with Museums, Parks, and Travel Organizations. 301

190x 511 Seward 99664

C817

Rachel A. Berninger, 3401 Lakeshore Dr. #2, Anchorage AK 99517

Alaşka Airlines_

October 16, 1994

OCT 2 0 1994

Dear dim dyers:

I am a flight attendant for Alaska Aulines who frequently flies to Kooliak Island. I am very concerned about the premium wildlift habitat that is threatened by logging on

Z CIL SPILL

north afognak Island.

I personally look forward to kayaking and exploring these areas, and I know that many of the people who fly to Kodiak and proceed on to the authoring areas are there solely to experience the unique untouched beauty of its rainforests, rivers, mountains and inlets. I unge you to buy and protect the Shuyak Straits as well as the Pauls/Lauras Lakes area of Porth Afognak.

I truly believe that it will be in Alaska's best interest to. Stop the logging on monthern Afogmak by buying it and making it visto the North Afogmak State Fame Reguge.

Suncerely,

Rochel d. Berninger

Rachel A. Berninger 13401 Lakeshore Dr. #2 Anchorage AK 99517





Jim Ayers, Executive Director
Exxon Valdez, Settle ment Trudes Council
625 G Street
Anchorage AK 99501

TOBWE!

Dear Sins: OCT 19 1994

We strongly orge the Exxon Valdez Trustee

Council to purchase Eyek lands in the Port Graving

Sheep Boy, and Simpson Boy areas near Cordova, and

the forested northern Afagnak Island grea. These heavily

forested lands with salmon spawning streams are an integral part

of ecosystems that would suffer dramatically from large scale

clearcutting. Public opinion strongly favors purchasing These

forested lands and habitats to preserve these ecosystems intact.

We thank you for your efforts and ask for your

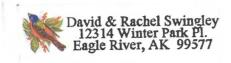
consideration of those timely issues

Sincerdy,

David & Levingley

Rachel Swingler

Could you please send a copy of this letter to the other members. of the Council.








Jim Ayers, Ex. Director

EXXON Valdes Settlement Trustee Council 645 "G" St.

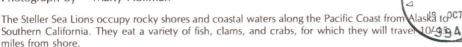
Anchorage

A laska

99501



Steller Sea Lions (Eumetopias jubatus)
Chiswell Islands, Alaska Marine National Wildlife Refuge,
near Kenai Fjords National Park, Alaska
Photograph by Marty Hoffman





PLEASE PURCHASE THE LAND IN KENAI FJORDS NATIONAL PARK FROM THE VILLAGES OF PORT GRAHAM AND NANWALEK. I HAVE NO OBSECTION TO PEOPLE LIVING OFF THE LAND AND MAKEING PRODUCTIVE USE OF RESOURCES, BUT I FEAR THIS WILL NOT HAPPEN, WE ARE TO FAR IGNORANTE TO UTILIZE THIS PRISTINE ENVIRONMENT IN A SUSTAINABLE WAY, I BELIVE IN MY HEART IT SHOULD ONLY BE USED FOR MONITORED RECREATION UNTIL WE ARE INTELLIGENT ENOUGH NOT TO THRASH ITW/INDUSTRY, THAN

DECEIVED OCT 1 9 1994

EXXON VALUEZ OIL SPILL TRUSTEE COUNCIL

EVOS TRUSTEE COUNCIL 645 G STREET ANCHORAGE AK 99501

Produced by

Beautyway, Box 340, Flagstaff, AZ 86002

Cooperative Publisher with Museums, Parks, and Travel Organizations. 007

Dear Council,

Erro J. Still.

I'm writing to say thank-gos for your efforts in land parchase negotiations. This has to be a most difficult task. I also wish to encourage you to try to furchase all of North Afognak Island, with special priority on the fauls and
Lauras Lakes Area, Please remember that this area
has the highest biological rating of the study done by
the Council.

In addition please try to purchase all timber rights from the Eyaks. If this can't be done fut special emphasis on fort Gravina, Sheap Bay, and Simpson Bay. Again Thank you for your efforts with these difficult negotiations.

Sin covely

Dope Cline

Hope Cline P.O. BOX 727 Cooper Landing, A/K 99572



Exxon Valdez Settle mont Trustoe Council
645 "6" Stroot
Anchorage, AK. 99501

10/18/421

Exxon Valdez Settlement Trustee Council 645 'G' Street Anchorage, AK 99501

Attn: Jim Ayers, Executive Director

Re: EVOS Trust Fund

Gentlemen.

I am writing to request that the Trustees consider using the trust funds to acquire additional land to protect wildlife and fish habitat. Areas that I believe are valuable are as follows:

- 1. Cordova Area/Eyak Corporation Lands: Port Gravina, Sheep Bay, and Simpson Bay. This should include the Eyak timber rights.
- 2. Kodiak: All of North Afogonak Island, with emphasis on the Pauls and Lauras Lakes Area.

I wish to thank the Trustees for their efforts to date and in the future. Although I do not follow the efforts of the Trustees on a regular basis, it is good to know that someone is working to save wildlife habitat for future generations.

Sincerely

Nan Heiche

3410 Alexander Ave Anchorage, AK 99508

Please copy council wenters







DECEIVED OCT 18 1994

EXXON VALDEZ OIL SPILL TRUSTEE COUNCIL

Jim Ayers / Trustee Council
645 "E"st.

Anc. AK 99501

Please Distribute!



Aerial View of McCarty Fjord Kenai Fjords National Park, Alaska McCarty Glacier in the distance and Dinglestadt Glacier on the left tumble toward McCarty Fjord, P № the longest (23 miles) glacial fjord in the park. Fjords are formed by glaciers carving out valleys below sea level. 17 007 Kenai Fjords **National Park McCarty Fjord**



EXXON VALDEZ OIL SPILL TRUSTEE COUNCIL

Beautyway, Box 340, Flagstaff, AZ 86002 Produced by

Printed in Hong Kong Cooperative Publisher with Museums, Parks, and Travel Organizations.

EVOS TRUSTEE COUNCIL 645 G STREET **ANCHORAGE AK 99501**

C627*



Hello

My name is Kevin Hufford. I'm the owner of PWS EXPRESS. We have remote rental cabins in Port Fidalgo. I'm writing to urge you to use some of your money for the purpose for which it was intended...preservation/restoration of Prince William Sound, namely land aquisition to save habitat from logging in Port Fidalgo. This is a truly spectacular and picture book pretty place. It's an unconcienable crime against our planet to continue this destruction especially when there exists the means to prevent it. How can this money be diverted to concrete pork barrel projects when ancient rain forest continues to be cut? The argument of economics is pure bunk when loggers paychecks are sent south to thier families in the lower 48 where they depleted thier own forests and salmon runs. Is no place sacred? Why is this continuing?

My business is directly affected by logging. I cannot get return business to a wilderness retreat where you awake to chainsaw sound and huge trees crashing down! We have a sustainable business with minimal impact on the environment. The future of our business is in doubt with continued logging. We must be able to provide our guests with a quality experience. Please help us preserve this fjord and with it our incomes and future recreational opportunities for everyone.

Sincere

Kevin Hufford



EXXON VALDEZ OIL SPIL'
TRUSTEE COUNCIL



Pederson Glacier

Kenai Fjords National Park, Alaska Photograph by © Maria Gillett, NPS

Pederson Glacier and Pederson Lagoon are popular among kayakers in Kenai Fjords National, Park's Aialik Bay. Fjords are formed as glaciers slowly retreat, carving steep-walled valleys which fill with ocean water. The large blocks of ice at the terminus of the glacier are called serves 99 A which form as the glacier calves along crevasse systems.



This note is to encourage you to use the fores, ght to use a portion of the Spill settlement to buy logging right to land adjacent to konai Fjords National Part. This land is truly unique of development needs to maintain the integrity of the north Gulf Coast environment. I'm sure future governtions will praise the decision to include the land in the park sytem. thank you fore your consideration. fare (warson

Exxon Valdez Oil Spill Treustee Councilo 645 G. St.

Anchorage, Ak 99501

DECEIVE DOCT 18 1994

EXXON VALDEZ OIL SPILI

Co-Producer

Secures, AK 9966 & Alaska Natural History Association

Post Office Box 1727

Seward, Alaska 99664

Produced by Beautyway, Box 340, Flagstaff, AZ 86002

Cooperative Publisher with Museums, Parks, and Travel Organizations.

0 9 6 7 8 7 1 0 8 2 2

C822

RAVEN CHARTERS P. O. Box 2581 Voldez, AK 99686



EXXON VALDEZ OIL SPILL
TRUSTEE COUNCIL

October 15,1994

Jim Ayers, Director EVOS Trustee Council 645 G Street Anchorage, AK 99501

Dear Councilmembers:

We urge you to give priority to the purchase and protection of timbered wild lands in the Port Gravina, Sheep Bay and Simpson Bay areas near Cordova. We support the acquisition of these important habitat areas. As a minimum, purchase the timber rights of the Eyak Corporation on these lands.

We are part of the tourism economy that engages in non-consumptive use of Prince William Sound resources and depend on the continuation of the wilderness qualities of this region.

Thank you for your continuing efforts to mitigate the impacts of the Exxon Valdez oil spill.

Please distribute this letter to the council members.

Sincerely.

William H. Copeland

Raven Charters

W. of . Copeland

RAVEN CHARTERS P. O. Box 2581 Valdez, AK 99686








. EXXON VALDEZ OIL SPILL
TRUSTEE COUNCIL

Vim Ayers, Director EVOS Trustee Council 645 G Street Anchorage AK 99501 7806 Linda Lane Anchorage, AK 99518 October 17, 1994



EXXON VALDEZ OIL SPILL TRUSTEE COUNCIL

Jim Ayers, Executive Director Exxon Settlement Trustee Council 645 "G" Street Anchorage, AK 99501

Dear Mr. Ayers:

I am writing you, at this late stage in the process, to once again urge you to increase spending on habitat protection, specifically the parcels on Afognak and Shuyak Islands. I also strongly urge you to purchase holdings from Lesnoi to protect Kodiak's Termination Point Trail. I have hiked this trail several times. It is probably Kodiak's only road accessible rain forest trail. It is a scenic stretch of trail that winds through rain forest and along the coast. I understand it suffered some oiling, which would qualify it for purchase. It is also of some historic value as there is an old cabin built during World War II at the end of the trail. It has considerable recreational value, with documented use by people from all over the country.

Thank you for your consideration in these important issues.

Sincerely, William M Cox MD

William M. Cox M.D.

William M. Cox, M.D. 7806 Linda Lane Anchorage, AK 99518








EXXON VALDEZ OIL SPIL!
TRUSTEE COUNCIL

Mr. Jim Ayers, Executive Director Exxon Settlement Trustee Council 645 "G" Street Anchorage, AK 99501



Audubon Society, Inc.

A CHAPTER OF THE NATIONAL AUDUBON SOCIETY

Post Office Box 101161 Anchorage, Alaska 99510

Jim Ayers, Executive Director Exxon Valdez Settlement Trustee Council 645 G Street Anchorage, AK 99501

Dear Sir:

The Anchorage Audubon Society urges the Trustee Council to seize the unique opportunity now available to acquire outstanding forested wildlife and recreation land in Prince William Sound and on northern Afognak Island. Although there are many worthy projects lined up for the settlement dollars, it is hard to think of one with more long-lasting benefits than the simple rescue of wilderness lands from future damage and exploitation.

In particular, please focus your efforts on Eyak Corporation lands near Cordova, such as Port Gravina, Sheep Bay and Simpson Bay; and the northern Afognak lands which your own studies have rated as the best wildlife habitat in the spill zone.

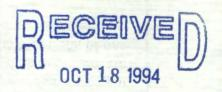
In spite of the huge amounts of wild lands in the state, the most population pressure is located in coastal regions, which are also affected by what takes place at sea (like oil shipments). It seems appropriate, therefore, to take extra measures to assure that we retain this unique type of habitat for the wildlife for which we are so famous.

We appreciate the delicate negotiations required for these land acquisitions and wish you success.

Sincerely,

Chrisime Maack

Christine Maack, President



EXXON VALDEZ OIL SPILL TRUSTEE COUNCIL



Anchorage Audubon Society, Inc.

P.O. Box 101161 • Anchorage, Alaska 99510







EXXON VALDEZ OIL SPILL TRUSTEE COUNCIL

Jim Ayers, Executive Director Exxon Valdez Settlement Trustee Council 645 G Street Anchorage, AK 99501

ALASKA RAINFOREST CAMPAIGN

Alaska Center for the Environment; American Rivers; Natural Resources Defense Council;
Sierra Club; Sierra Club Legal Defense Fund; Southeast Alaska Conservation Council;
The Wilderness Society; Trustees for Alaska
1016 W. Sixth Avenue, Suite 200
Anchorage, Alaska 99501
(907) 274-7246 (voice)
274-7247 (fax)

October 16, 1994 (Transmitted by Fax)

Phil Janik
Regional Forester
U.S. Department of Agriculture
Forest Service
709 West 9th Street, Room 249
Juneau, AK 99802

Dear Mr. Janik

I am writing you to ask for a clarification on an issue which falls under your jurisdiction as the United States Forest Services representative on the Exxon Valdez Oil Spill Restoration Trustee Council.

It is my understanding that the Forest Service has played an important if not critical role in the appraisal and evaluation of lands which the Trustee Council has linked to the restoration of species and services injured during the oil spill. The Forest Service has assisted the process by providing guidance and expertise on timber evaluations in critical habitat areas.

Mr. Janik, I am troubled by a report the Trustee Council's highest rated, and ranked land parcels on Afognak Island have never received an appraisal. One account of this situation notes that to date, a appraisal has not even been initiated. Given the length of time that the Trustee Council has had to deal with the Afognak conservation land issues, the Council's knowledge of these lands importance to the restoration process (Pauls & Lauras Lake - highest rating in spill area), and the amount of interest that the public has shown in their acquisition, I'm at a loss to explain to people why things have never even gotten started.

In my capacity as an Activist Coordinator for the Alaska Rainforest Campaign I work directly with concerned people in the spill affected communities. I assist in the supervision and coordination of ARC staff who also frequently travel to, and meet with, people in the spill affected communities. The dissemination of educational materials relating to the Exxon Valdez Oil Spill Restoration Trustee Council process constitutes the majority of our work. The ARC staff is asked questions on the status of Afognak Island conservation acquisitions on pretty much a daily basis, and we have little or no information to provide to inquiring parties on the subject of the Afognak appraisals.

U.S. Forest Service, Afognak. Page 2.

I would appreciate it if you could provide a written chronology of the Forest Services involvement in the Afognak Island appraisals since the beginning of calendar year 1994. Please include any additional information, such as, interagency memorandum, or documentation, which would help clarify and understand the Forest Services involvement in the Afognak Island appraisal process.

Thank you very much for your assistance. I would greatly appreciate if you or your staff could respond to this information request at your earliest possible convenience.

Sincerely,

Greg Petrich

Activist Coordinator

Alaska Rainforest Campaign

Bruy Petruck

cc Afognak Joint Venture
George Frampton, U.S. Dept. of Interior
Craig Tillery, Alaska Dept of Law
James Ayers, EVOS Restoration Trustee Council

Dist. ARC



Mountain Goat (Oreamnos amendo)

Photograph by © D. Robert Franz

Occupying steep mountain slopes of the Rocky Mountains into western Canada and southeast Alaska, the Mountain Goat can move along hairline ledges of nearly sheer cliffs with relative 15 OCT ease. Single kids are usually born on narrow ledges in May or June and remain with their 1994 mother until next year's young is born.



The approve of the buy back by the Matines of Kenti Fjord National Sach . The defenithy oppose to gaing or any decelopment that evaluate after the coast line. This area bring than who enjoy it in every year who enjoy it in

OCT 17 1994

EXXON PALACE OIL SPILL


EXXON VALDEZ OIL SPILL TRUSTEE COUNCIL 645 G STREET ANCHORAGE AK 99501

Morathy Thrack





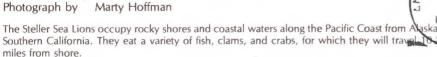
Pederson Glacier Kenai Fjords National Park, Alaska Photograph by © Maria Gillett, NPS Pederson Glacier and Pederson Lagoon are popular among kayakers in Kenai Fjords National Park's Aialik Bay. Fjords are formed as glaciers slowly retreat, carving steep-walled valleys which 13 OCT fill with ocean water. The large blocks of ice at the terminus of the glacier are called serac which form as the glacier calves along crevasse systems. I am writing in hopes the committee will strongly concider using a portion of the Oil spill settlement money to purchase (lad buyback) in the Kensi Frords National Park. As I'm sure you are all aware of - both Port Graham 20 English By are willing to sell substraid part of their tand coastal and that booders the Notional Park. Eleve this lad should be placed into the Park to assure it will not be logged or overly developed. Thus protectly natural habitat for manine life. This area at the Park is also becoming more & more popular 10: Co-Producer Alaska Natural History Association Post Office Box 1727 EXXON VALDEZ OIL SPILL TRUSTEE COUNCIL Seward, Alaska 99664 645 G STREET Produced by ANCHORAGE AK 99501 Beautyway, Box 340, Flagstaff, AZ 86002 Cooperative Publisher with Museums, Parks, and Travel Org Michael Olson, P.O. Box 2152 - Seword, Ak 99664



Steller Sea Lions (Eumetopias jubatus) Chiswell Islands, Alaska Marine National Wildlife Refuge,

near Kenai Fjords National Park, Alaska

Photograph by Marty Hoffman








Buy back Jenai Sjords National Park from Port Graham and Manwalek. Please use the Oil Spill Restoration Fund for the preservation of alaskas most beautiful national Park.

> Susan M. faust BOX 1404 Seward als

Exxon Valdey Vil Spill 645 & Street



Black Bear (Euarctos americanus)

Black Bears, while classed as carnivorous, are actually omnivores. They are found all over canada M Alaska, in the West down to northern California, in the Rocky Mountains, and throughout most of the East.

The Appendix of the Appendix o

Photograph by

© Tim Black

Jim Black

Wildlife and scenic photographer Tim Black has photographed subjects from bighorn rams in Canada to orchids in Florida. His images have appeared in *Outdoor America, American Forests,* Sierra Club calendars, and game and fish publications. He teaches at photo workshops and now lives near Great Smoky Mountains National Park.



EXX. OIL SPILL


EVOS TRUSTEE COUNCIL 645 G STREET ANCHORAGE AK 99501

Produced by

Beautyway, Box 340, Flagstaff, AZ 86002

Printed in Ho

11 11 9 6 7 8 7 11 3 0 0 8 4 11 11 6



Holgate Arm Kenai Fjords National Park, Alaska Tire American Missic Photograph Courtesy National Park Service Holgate Arm, located on the west side of Aialik Bay, is a destination for visitors on one-day wildlife boat trips. This glacier, unnamed, is seen by visitors on the way to Holgate Glacier. Kenai Fiords ase buy back **National Park** the land from the villages of Port Grahams & Nanwalek. OCT 17 1994 We need to keep this lands for our wild life. Aialik Bay anchorage, AlC Alaska Natural History Association Co-Producer Post Office Box 1727 Seward, Alaska 99664 Produced by Beautyway, Box 340, Flagstaff, AZ 86002 Printed in Hong Kong C710 Cooperative Publisher with Museums, Parks, and Travel Organizations. 102



Kenai Fiords National Park, Alaska Photograph by @ Maria Gillett, NPS Pederson Glacier and Pederson Lagoon are popular among kayakers in Kenai Fjords National Park's Aialik Bay. Fjords are formed as glaciers slowly retreat, carving steep-walled valleys which fill with ocean water. The large blocks of ice at the terminus of the glacier are called serace 199 Mat which form as the glacier calves along crevasse systems. OCT 17 1994 ALUEZ OIL SPILL FXX RUSTEE COUNCIL SewardAIC 99664 Co-Producer Alaska Natural History Association

Pederson Glacier

Post Office Box 1727

Seward, Alaska 99664 Produced by Beautyway, Box 340, Flagstaff, AZ 86002

Cooperative Publisher with Museums, Parks, and Travel Organi

EXXON VALDEZ OIL SPILL TRUSTEE COUNCIL 645 G STREET ANCHORAGE AK 99501



Aerial View of McCarty Fjord Kenai Fjords National Park, Alaska

McCarty Glacier in the distance and Dinglestadt Glacier on the left tumble toward McCarty flord. PM the longest (23 miles) glacial fjord in the park. Fjords are formed by glaciers carving out valleys below sea level.

DEAR COUNCIL:

PLEASE USE THE MONEY

FROM THE OIL SPILI

BUY BACK LAND

FROM PORT GRAHAM

NANWALEK

Mike Smith

P.O. ROX 684 SEWARD AK 99664

Produced by

OCT 17 1994

McCarty Fiord

Kenai Fiords National Park

> Exxon Val des Oil Spill Trojustee Council Unchorage, 17K 99501

Beautyway, Box 340, Flagstaff, AZ 86002 Cooperative Publisher with Museums, Parks, and Travel Organizations. 002

* Printed in Hong Kong

C625



Pederson Glacier

Kenai Fjords National Park, Alaska Photograph by © Maria Gillett, NPS

Pederson Glacier and Pederson Lagoon are popular among kayakers in Kenai Fjords National Park's Aialik Bay. Fjords are formed as glaciers slowly retreat, carving steep-walled valleys which fill with ocean water. The large blocks of ice at the terminus of the glacier are called served. 19 which form as the glacier calves along crevasse systems.



Loughout the buy back of lands Dinth Kenai Fjords National Park Than the willages of Port Graham

to Nanwolsh.

P.O. Box 2231

Sevend, AK. 98664 - OCT 17 1994

EXEXON VALUEZ OIL SPILL
TRUSTEE COUNCIL

94

Co-Producer

Alaska Natural History Association

Post Office Box 1727


Seward, Alaska 99664

Produced by

Beautyway, Box 340, Flagstaff, AZ 86002

Cooperative Publisher with Museums, Parks, and Travel C

EXXON VALDEZ OIL SPILL TRUSTEE COUNCIL 645 G STREET ANCHORAGE AK 99501



Steller Sea Lions (Eumetopias jubatus)
Chiswell Islands, Alaska Marine National Wildlife Refuge,
near Kenai Fjords National Park, Alaska
Photograph by Marty Hoffman

The Steller Sea Lions occupy rocky shores and coastal waters along the Pacific Coast from Alaska to Southern California. They eat a variety of fish, clams, and crabs, for which they will travel to 1994 miles from shore.



I support the brujag of lands olong the horai fjords National Pak (softline Please seame this lad Namwoled In Seward, we support the Sewand Sea Life Center project and the buy back project

OCT 17 1994

TRUSTEE COUNCIL


EVOS TRUSTEE COUNCIL 645 G STREET ANCHORAGE AK 99501

Produced by

Beautyway, Box 340, Flagstaff, AZ 86002

Printed in Hong Kong

Cooperative Publisher with Museums, Parks, and Travel Organizations. 007



Steller Sea Lions (Eumetopias iubatus) Chiswell Islands, Alaska Marine National Wildlife Refuge, near Kenai Fjords National Park, Alaska Photograph by Marty Hoffman The Steller Sea Lions occupy rocky shores and coastal waters along the Pacific Coast from Alasl Southern California. They eat a variety of fish, clams, and crabs, for which they will travel. 1stions miles from shore. yes, please buy back the land in the Kenai Fjords National Park. It is Some of the most beautiful land God ever created. Every one should have the opportunity to live in peace with EVOS TRUSTEE COUNCIL

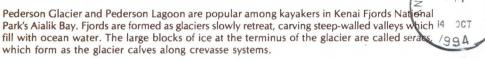
Produced by Beautyway, Box 340, Flagstaff, AZ 86002 Produced Security Publisher with Museums, Parks, and Travel Organizations. 1007

EVOS TRUSTEE COUNCIL 645 G STREET ANCHORAGE AK 99501



Pederson Glacier

Kenai Fjords National Park, Alaska Photograph by © Maria Gillett, NPS





Buy Back Kenai Jjorels
Notional Park from Port Shaham Sure and Narwalek. Flease use
the restoration funds for preserving this most Beautiful sure of ATEAS

Erwin Valdey (lil Spill Grustee Council 645 L. Street Anchorage Ak

Wheele Book Rek

EXXON VALUEZ OIL SPILL TRUSTEE COUNCIL

Co-Producer

Alaska Natural History Association

Post Office Box 1727

Seward, Alaska 99664

Produced by

Beautyway, Box 340, Flagstaff, AZ 86002

Cooperative Publisher with Museums, Parks, and Travel Organizations.



C822

. Dear Trustee Council,

I am sending you a photograph of Cordova and its surrounding forest. Our whole community enjoys this forest and what it has to offer in the way of bird watching, sightseeing, fishing, and hunting. I urge you not to let this area be destroyed by clearcutting. Please negotiate a deal with the Eyak people and let Cordovans and tourist enjoy this beautiful forested area in the generations to come.

Sincerely,

Karen St. Jean

KAREN St. Jean P.O. Box 233 Cordoval AK.99514 (907) 424-3421

OCT 17 1994

ver on soul grocessi



TAKEN From Mt. Sheilds Sep. 1994



ATERS, DIRECTOR EVOS TRUSTEE COUNCIL 645 6, Street ANCHORAGE ALASKA

PLEASE DISTRIBUTE"

Dear Council,

When it comes time to decide which lands to try to parchase, I hope that North Afogust is given high privrity. Particularly important is the fauls and Laura Lakes area, which lie adjucent to Seal Bay.

These lands will provide important habitate
for wildlife, while giving tremendous recreational
opportunities

Sincerely

Mithell B. Chin

OCT 17 1994

TRUE SE COURTE

Mitchell B & Hope M Cline PO Box 727 Cooper Landing AK 99572-0727



Exxon Settlement Trustee Council
645 "6" Street
Anchorage, AK 99501

October 10, 1994 1404 Carroll Street Durham NC 27707

Exxon Valdez Oil Spill Trustee Council 645 G Street Anchorage, AK 99501



Dear Madames and Sirs:

I write to provide input concerning the question of how to spend the \$900 million dollars resulting from the civil settlement in the case of the Exxon Valdez oil spill. I wish to urge you to use the largest portion of the funds, at least \$500 million dollars, for habitat protection. Presently the preservation of wildlife habitat on a large scale is still possible, provided the huge amounts of money needed are well spent. Since logging and developement are proceeding at a rapid pace, postphoning purchases to an unspecified later time would not insure habitat protection, since by that time it would be too late. Unfortunately, wildlife habitat is not presently assured even in the natural parks and monuments, in part because of large private holdings inside or nearby park boundaries. Purchasing such lands would be a great service to all Americans. The significance of such an act would be increasingly appreciated as the years pass. This has been the case with essentially all of the national parks and wilderness areas in the lower 48, although few of these were established without considerable opposition.

A second reason to devote at least \$500 million dollars to habitat protection is the recent settlement of a second suit involving the Exxon Valdez oil spill which, if confirmed on appeal, will pump vast quantities of money to businesses in the southern Alaska coastal region. This will only speed up the pace of exploitation and developement. Given how much the region has changed in the short period of 25 years since I first set eyes on it, the problem of habitat protection and ecosystem preservation has reached a level of urgency which requires an immediate response on a large scale. I hope that you will respond accordingly.

Sincerely yours,

had Schoen

Chad Schoen

The Book Exchange

107 W. CHAPEL HILL ST.

DUNHAM, N. C

"The South's Great Bookstore"

27701 3283

Schoen 1404 carrollst Dunham HC 27707





DIRE BOOK ENGHANGE NOT W. SHAPEL WAS STREET BURNING, NO. BOOK-3082

Exxon Valder Oil Spill


Trustee Council

645 G Street

Anchorage Ak 99501

D. LYNN MICKLESON, M.D.

P.O. Box 2288
Palmer, Alaska 99645
Phone & Fax (907) 745-0828



October 14, 1994

ENTON VALDEZ ON SPILL

Jim Ayers, Executive Director
Exxon Valdez Settlement Trustee Council:
645 "G" Street
Anchorage, AK 99501

Dear Mr. Ayers:

Please provide funding to buy back lands in Prince William Sound and along the coast to Kodiak. Try if possible to make comprehensive deals on Afognak and with the Eyak Corporation.

As a physician and long term resident of Alaska, I feel the greatest long term benefit and economic promise is keeping the forest intact in these areas. Intact forests will provide years of sustainable income from tourism, fishing and other local forest based industries. Clearcutting these lands is a short-sighted way to make a buck and will take a century or more to recover.

Specifically:

- 1.) Please focus attention on the Eyak Corporation lands near Cordova --- Port Gravina, Sheep Bay and Simpson Bay. Also please consider the purchase of all Eyak timber rights.
- 2.) Please purchase all of North Afognak Island especially the "Pauls and Lauras Lakes area". As your own study revealed, this is the highest biologically rated area.

Thank you for all your efforts so far. I know that negotiations and fund distributions can be a painfully complicated and slow process at times.

Sincerely,

DY (1)ynn Mickleson

P.S. Please copy this letter to other council members.

* WISE GROCERY SHOPPING

- Avoid over-packaged products
- · Avoid packaging in non-recyclable containers
- · Buy in bulk
- Bring your own cloth or net grocery bags -ORreuse paper and plastic bags
- Avoid disposable, single-use items such as nonrechargeable batteries and plastic shavers.
- Buy recycled products with high post-consumer waste content. The recycling loop is not closed until we purchase these products.

SAVE ENERGY AT HOME

- · Make your home energy-tight
 - Weatherstrip and caulk
 - Use adequate insulation
- · Heating
 - Tune and adjust gas furnace every 2 years; oil furnace every year.
 - Keep furnace filter clean
 - Use clock thermostat

Buy energy efficient appliances

- Read "Energy Guide" labels
- Install an insulation blanket over your water heater
- Set refrigerator: 38 to 42 degrees F -AND- Set freezer: 0 to 5 degrees F
- . Use compact fluorescent bulbs
- For more information on energy conservation, contact the Energy Resource Information Center: 564-9170 (Anchorage) -OR-(800) 478-INFO (Statewide)

SJUNK MAIL

 Keep your name off new mailing lists - write to: Direct Marketing Association PO Box 9008; Farmingdale, NY 11735 "Overpopulation of the earth is a danger to the planet's life-support system and to the people themselves."

David Brower

POPULATION

· Planned Parenthood: 277-4822

CONSERVE WATER

- Turn off the faucet when brushing teeth and shaving
- · Repair leaking faucets and toilets
- Install low-flow shower heads and faucet aerators
- · Use a plastic bottle or other displacement

device in your toilet

. Buy a low-flush toilet

PROTECT THE OZONE LAYER

- When servicing your refrigerator demand that the repair person capture and recycle the CFC's
- Buy dry chemical fire extinguishers, not the Halon type
- · Do not purchase products in aerosol cans
- Do not purchase styrofoam or order takeouts that use styrofoam

SAVE ENERGY IN YOUR CAR

- · Drive less walk, bike, carpool, use mass transit
 - Anchorage Share-a-ride: 562-7665
 - Valley Express Commuter: 892-7993
 - People Mover: 343-6543
- · Drive a fuel-efficient car
- Tune-up every 3,000 to 5,000 miles
- · Inflate tires properly
- Fix car oil leaks and recycle motor oil



















^{*} Special thanks to Lynn Mickleson.* This project courtesy of the Green Star program through the Alaska Center for the Environment.

Program support is provided by AKEEEF through AHFC, the U.S. EPA, and the State of AK Office of the Governor.

















RECYCLE.

- Anchorage Recycling Center: 6161 Rosewood.

 Phone: 562-2267
- Alaska Metals Recycling: 97th and King.
 Phone: 349-4833
- Payless and Safeway: accept plastic shopping bags and newspaper sleeves
- · Compost your organic waste
- Anchorage Regional Composting Facility: Point Woronzoff. Phone: 349-6429

GET INVOLVED

- Your opinion counts! Call or write the Governor, your legislators, and municipal assembly person
 - Office of the Governor State Capitol, PO Box 110001, Juneau, AK 99811 Phone: 465-3500
 - State Legislators Representative ______, State Capitol, Juneau, AK 99801
 - Call collect -OR- your local Legislative Information Office (LIO): 258-8111 (Anchorage)
- Video or report a local polluter (illegal dumping, air quality violators)
 - Department of Environmental Conservation: 349-7755 (Anchorage)
 - Oil & hazardous substance spills: 800-478-9300
 - Contact local radio, newspaper and TV Stations
- Join AND Volunteer for an environmental organization
- Enroll your business, school, or organization in the Green Star Program
 - Alaska Center for the Environment: 274-3621
 - Anchorage Chamber of Commerce: 272-2401

 Printed with vegetable oil inks on non-deinked recycled paper
 with 100% post consumer waste

"I pledge to protect the earth, and to respect the web of life upon it, and to honor the dignity of every member of our global family. One planet, one people, one world, in harmony. With peace, justice and freedom for all."

Earth Pledge

•REDUCE •REUSE •RECYCLE•

KEEP A NON-TOXIC HOME

- Clogged Drains: 1/4 cup baking soda, 1/2 cup vinegar, boiling water
- All-Purpose Cleaner; 1 gallon hot water, 1/4
 cup vinegar, 1 tbl baking soda, 1 tbl borax,
 lemon
- Use non-chlorine bleach and non-chlorine scouring powder.
- Find non-toxic alternatives to pesticides & weed killer.
- Take your household hazardous waste (waste oil, batteries, cleaners, paint, stripper, pesticides, etc.) to the Hazardous Waste Collection Center.
 - Address: Anchorage Regional Landfill

Glenn Hwy. and Hiland Road

Central Transfer Station-54th & Juneau


Phone: 428-1742 Hours: 8 a.m. to 5 p.m.

Cost: Free (including up to 40 lbs. or 5 gallons

of waste oil)

· Hazardous Waste Hotline: 561-1906

D. Lynn Mickleson, M.D. P.O. Box 2288 Palmer, AK 99645







Jim Ayers, Executive Director
Exxon Valdez Settlement Trustee Council
645 "G" Street
Anchorage, AK 99501

2767178 2767178

3 pages

To TRUSTEES

Diease distribute to au
Trustees and
Mr. Agers
Thankyon.

Copy for Ayers then distribute to TC on 1/2 Archorage Daily News 10/17/94

LETT

Spill-area work not enough

Residents of Kachemak Bay are appreciative of the Trustee Council's work to purchase the inholdings of Kachemak Bay State Park. Many interest groups worked long and hard to support the park buyback. We thank them for understanding the importance of habitat protection and

restoration.

We cannot sit back and rest, though. We realize there are many habitat areas in the Exxon Valdez oil spill zones that need aid in the recovery of fish and wildlife species. Just like Kachemak Bay, there are many residents of Cordova and Kodiak who are working together with the community and private land owners to accomplish positive habitat protection. So many Alaskans are concerned about habitat issues; and it has been over five years now. We all encourage the Trustee Council to do everything in its power to expedite and assist in accomplishing habitat protection.

Many of us young Alaskans hope to look back with a sense of accomplishment — knowing that we have helped preserve and protect our future — the habitat of Prince William Sound and Kodiak areas.

- Shannon McBride Homer

Support Kohring for House

I'm writing in support of Vic Kohring, who's the new state House candidate for District 26 (Wasilla and Peters Creek). I've known Vic for many years both personally and professionally, and will vouch that he's a person of many qualities, and one I would be proud to have representing our district.

What's critical to the district is someone who's not afraid of hard work and commitment, and who is willing to go to bat for us in Juneau. We need the capital moved, which Vic enthusiastically supports, but we also need a leader who would be committed to developing our economy and improving our roads and schools, as he has stated, and also one who maintains a conservative viewpoint on the issues. I see Vic as being such a leader.

I urge my fellow voters to support Vic Kohring for state House.

- Dick Stoffel Wasilla

Rotary, changes positive

Kudos to Sheila Toomey for describing



24-year-member of the cluthese internal changes mibetter able to meet Rotal service to the community vancement of internationaling, goodwill and peace.

The men and women of toward those goals in co Internationally through the dation — one of the wo foundations — we administ assistance programs throworld. Here in Alaska, the Rexchange program has seen young Alaskan "ambassado study in countries other that College scholarships from the Rotary clubs total thousand annually. Rotarians citywid in dozens of volunteer and activities throughout our contary is truly a positive frommunity and the world. covering this trend-setting tal—Lloyd Morris, pa

Put a stop to hate

Hate's cozing out of that se "temple" again, poisoning Ar spreading. "Prevo's not invehis creature. Well, there's no mountains, either.

Anchorage

mountains, either.
Attacks on homosexuals
ugly to vicious. Certainly they
itable and dangerous: ih
whipped-up emotion led to





ne to Bay

'he

ınd.

ick

/ct.

brc

วก-

ity

fe.

a's

in

Barbara Fleming inquired about the cast traveling to Seward to perform part of the show.

After many telephone calls, Fleming realized a performance of any type would be impossible because of contracts. Undaunted by the setback, Fleming started the wheels in motion that led to Tom Tougas offering a special cruise for the production's cast and crew. The cruise also included 25 Seward High School drama club members, seven high school art students, and several members of the Port City Players.

"We've been invited to big, fancy, officialtype galas before, but this is so different. It's fantastic. It's the closest thing I could imagine of being in a 'Northern Exposure' episode," Wolfe

See Phantom, page 2

seeks to keep Switch land together

By Eric Fry

LOG Staff

Nearly 80,000 acres in Kenai Fjords National Park, including much of the coastline, awaits conveyance to two Native village corporations. But Park Service officials hope to buy the land or the selection rights to it with money from the Exxon Valdez Oll Spill Trustee Council.

The Park Service might be ready to present an acquisition package to the trustee council at its Nov. 2 meeting, if it can set a price with the village corporations of English Bay and Port Graham, said Chuck Gilbert, lands chief for the agency.

The trustee council, funded with \$900 million to be paid over 10 years by Exxon, works to restore resources damaged in the 1989 oil spill. An undefined amount of that money, perhaps several million dollars, will be spent buying habitat, according to the final restoration plan.

Anné Castellina, park superintendent, said the agency wants to keep the park intact as a single ecosystem. "It would be a blow to lose the coastlands. They're the heart of the park."

Land conveyed to the Native corporations could be developed as private property or put off limits, she said. Port Graham is considering a wilderness lodge at Pederson Lagoon, said Peter Pitzmaurice, supervisory park ranger.

Under the Alaska Native Claims Settlement Act of 1971,

Native village and regional corporations were given the right to select land. Port Graham selected 45,670 acres in what would become Kenai Fjords National Monument in 1978 and a national park in 1980. And English Bay selected 31,458 acres.

Although the Native selections produce the park, the land is still federal land, managed by the Park Service. "We have a great obligation to consult with them if we plan to do something." Fitzmaurice said.

There has been some prehistoric use of the park area by Natives for fishing and whale bunting, and there is one village site on the lands, Castellina said. "Some older folks in English Bay and Port Graham were told of grandparents born in Aialik Bay," she said.

The Park Service has been working on the land deals for the past two years, Gilbert said. The first appraisals were rejected by the Park Service because they weren't done correctly, he said. They have been revised and resubmitted. Officials would not give dollar figures for the appraisals.

Representatives of the village corporations did not return telephone calls. Castellina said Port Graham Natives want to have the land conveyed before selling any of it, because they want to retain some of it. English Bay Natives originally wanted to sell all of their land but are now having second thoughts, she said.

See Land, page 15

e is narrowly rejected by voters

position to bond \$11.7
tild a new elementary
mer was too close to
sday night, with one
eporting, and absentee
ad ballots uncounted.
mits. completed on
e the bond a 28-vote
to 3,124 The borough
at estimates the bond

out and never got their ballots counted. The Native village of Nanwalek at English Bay mailed its 34 ballots the day after the election, and they were never received at the borough clerk soffice, said Borough Clerk Gaye Vaughan.

In the Seward municipal election there were 16 questioned ballots, 10 of which were not accepted. Seven



prior to publication

LIC NOTICE

IAL DISTRICT AT KEHAL

fthe Guardianship of

ne age of 18 years 1-94-103 PR/G

BSENT PARENT

ent upointment of a Guardian inamed minors has been asa. You are hereby not-pring has been achestical 10, 1984 at 2:30 p.m. in v. Kensi Superior Court Jonathan Link.

20, 27, 1994 (23370)

LIC NOTICE

IT OF ALASKA WISERVATION

AND OF GOVERNMENTAL DORDINATION

as been réceived by the of Environmental i for a water quality certifiant to Section 401 (a) of the Act of 1977, PL 55-217 and ission of Governmental for a consistency determinent to Section 307 of the Management Act of 1972.

eward Association for the nt of Marine Science thi; Daryl Scheefermeyer, 30x 1329, Seward, Alaska

applicant proposes to extra-of 1,900 cubin yerds (cyl): I wave benire, removal or birls, and minor reshaping ine between slavators 13.6 s high tide line, ETT) and can righ water, MHW) and CW MHW beneath the build-the key section (approxi-



PUBLIC NOTICE

mately 150 test long) and for the searwalet intake won-well (26 feet deep, 20 feet by 50 feet wide), and 200 cy below MHW for the intake pipes. Further, the applicant proposes to place a total of 4,240 cy of sprap for the 150-local long wave barrier, of this, 1,500 cy would be between the EHT and MHW on D.8 acre below the MHW. Two duplicate intake pipelines, each 400 feet long and 2,440 cy on lapproximately 0.5 acre below the MHW. Two duplicate intake pipelines, each 400 feet long and 24 inches in diamnter, would enter the water at minus 10 feet elevation below mean lower low water and entend down to the sea bottom by approximately 40 concrete anchor blocks, each approximately two leave by four feet by two leaves by two leaves by four feet by feet four feet and further feet below mean fewer low water. These improvements are urrent and future efforts of the excepting Institute of Marine Sclenca, as reful as having a wildlife rehabilitation component and a public seducation and visitation component. These are to help focus and cony out a forgatern reaserich and monitoring program for the Exxon Valdez of Griff by feet by help four fine by fines and enhance income feet by fines and enhance in figured by the Enxon Valdez of Griff By feet by Marine Sclences (IMS), Section 10, T.15. H. W., Seward Meridian, Seward, Alaska.

The certification and the consistency determination into requested because the applicant has applied for a permit, identified as Resumetion Bay 100, 2-400818, from the Alaska District, Corps of Engineers and a discharge may result from the proposed activity. The certificate lies statement of reasonable sestimates that the idearably permitted activity will comply with the requirement of the Clean Water Act and the Alaska Water Cusliny Standards. The consistency determination is a statement of assurance that the federally permitted activity, which will affect the costal zone, will be conducted in a manner consistent with the standards of the Alaska Coastal Management Program.

The Division of Governmental Coordination and the Department of Environmental Conservation request your comments on the proposed projects consistency with the Alaska Coastal Management Program and the Alaska Water Guality Standards. For more information on the consistency review process and the comment deading process and the Division of Covernmental Coordination, 3501 C Street, Suite 370, Anchorage, Alaska 99503-5930, telephone (907) 531-6101, and/or the Department of Environmental Conservation, Region II, 3501 C Street, Suite 1350, Anchorage, Alaska 99503, telephone (907) 583-6529.

The State of Alacka, Division of Governmental Coordination and the Department of Environmental Conservation, comply with Talle 10 and Americans with Disabilities Act of 1990, Individuals with disabilities who may need auxiliary aids, services, or special collisions on conficients in this review

PUBLIC NOTICE

Alaska District Corps of Engineers for Jenice Adair Regional Supervisor

Department Conservation of Environmental Project Coordinator

Division of Governmental Coordination AO 18-5521 (23376) Pub: Oct. 13, 1994

STATE OF ALASKA TRANSPORTATION AND PUBLIC FACILITIES

ALASKA MARINE HIGHWAY SYSTEM TASK FORCE MEETING

The State of Alaske, Department of Transportation and Public Facilities, Alaske, Marine Highway System Task Forte will hold a meeting in Juneau on Manday, October 17, 1994 commencing at 10:00 a.m. in the Commissioner's Conference Room on the third floor of the DOT Headquarters Building (3132 Channel Crive).

crica representation and a comprehensive intermediation and scheduling, larifis, fiscal condition, tabor issues. Information management of vessel maintenance and parts inventories and a comprehensive intermedel plan.

Gregory A. Dronkert, System Director Department of Transportation and Public Facilities

Alaska Marine Highway System AD 288 (23713) Pub: Oct. 13, 1994

IN THE SUPERIOR COURT FOR THE STATE OF ALASKA AT ANCHORAGE

IN THE MATTER OF A CHANGE OF NAME FOR:

LISA DIANE MCRAE, Pelitioner(current CASE NO. JAN-94-08305 CI

JUDGEMENT ON PETITION, FOR CHANGE OF NAME

This Court finds:

Preper notice has been given and a hearing has been held in the manner required by law.

There is no reseasable objection to positioner assuming the legal name requested.

it is ordered that:

Patitioner's name is changed from Lies Diane VoRee to Lies Diane Bryant effective 30 days after the date shown in the clark's certificate of distribution

2. A copy of this judgement shall be pub-lished once in the Seward Phoenix Log newspaper white 10 days after the date shown in the deric's certificate of distrib-

3. Posting of the judgement is not nonthired.

4. Proof of publication and any required e, most of published and any required posting must be filed with the oligit with 120 days after the date shown in the clark's certificate of distribution below. This requirement must be met before a certificate of change of name will be issued.

Date: October 5, 1994 le/ Brien Steffel

From page 1

يبد و استاد المساد الأيان الاست

It would be quicker to buy the selection rights, rather than go to conveyance and buy the land. Castellina said. But if the Park Service gets funding from the trustee council, it could hold onto the money until conveyance, she

A further complication is that if the land is obeveyed, the Park Service will have to negotiate easements for public access to park uplands, even if it intends to buy the land later. "There are sevctal things going on at once," Fitzmaurice said. "It's our optimistic hope that the trustee council will buy the lands."

The trustee council has a working group that rates poten-tial land buys as they relate to restoring resources damaged in the oil spill. "We have spent endless hours working with the trustee council in terms of rating parcels in the park, seeing which ones have the most species affected by the spill," Castelline said

Of the parcels over 1,000 acres, only 3,800 acres at James Lagoon, selected by English Bay, are ranked high by the trustee council for restoration value. But six parcels, totaling 44,500 acres, are ranked of moderate value.


A 1990 Park Service study estimated that about 11 miles of the park's 430-mile coast were oiled by the spill, and there were offects on marine life as the oil moved along the coast.

But oily lands are not the oriteria for trustee council land buye. The trustees are looking for pristing habitat that supports species damaged in the spill. Land acquisition and land protection is really a good way to see these populations come back, said Tabitha Gregory of the Alaska Center for Environment.

The Seward oil spill zone from Cape Puget to Gore Point has gotten nothing from the trustee council so far, except for a few bird studies, Castellina said... "We really haven't seen anything for our portion of the spill."

Both the park land buys and the proposed Alaska Sea Life Center are good restoration efforts for the Seward zone, Castellina said. "And both are extremely significant for the economy of this town."

She said anyone interested in supporting the land buys should contact the trustee council before Nov. 2. It can be reached at 800




Dear Trustee Council

I'm a Manylander, but in my heart of feel that allastre is part of all af us, that is why I am interested in the allocation of the noney from the Erron spill A visited alastre a few years ago t it was one of the highlight of my life due manly to the noturnel beauty

Lunge you to take advantage of this wonderful opportunity to ensure this beauty endures. Please support spending of at least \$500 million on habitat protection in alosha we are counting on you to protect our treasures. Charle you for you time

Rise Mayo



ANTO LOVE SIL SPILL

12602 Gray Eagle C+ 43 Gernantown had 20874 Exxon Valdez Oil Spill Trustee Council Anchorage, AK 1994

Walfredo Reyes Carolina Reyes P.O. Box J26 Manhattan Beach, CA 90266

Exxon Valdez Oil Spill Trustee Council 645 G St. Anchorage, AK 99509

Dear Trustees,

Government studies show that, five years after the Exxon Valdez oil spill, most populations of injured wildlife, including sea otters, seals, harlequin ducks, murrelets, and wild salmon, have not yet begun to recover. These species depend on the rain forest for their continued existence. However, large areas of forest along the 1500 mile stretch of coastline affected by the spill are scheduled for clearcutting in the near future.

The \$600 million from the settlement paid by Exxon that the Council controls can be utilized to permanently protect this unique and precious region along the Gulf of Alaska. Many of the Native-owned corporations that control inholdings scheduled for logging would prefer to sell the lands or timber rights for habitat protection, rather than see them logged.

We strongly urge you to spend ALL of the settlement funds to acquire the private lands within Chugach National Forest, Kenai Fjords National Park, Afognak Island, and Kodiak National Wildlife Refuge. Only in this way can the wildlife populations of the region recover.

sincerely,

Walfredo Reyes

Carolina Reves

DEG 00T 14 1994

EXXON TO THE SPILL SPILL









Exxon Valdez Dil Spill Irustic Council
645 G Strut
Anchorage, AK 99509





EXXON VALDEZ DIL SPILLTRUSTE CONELLE

ANCHORAGE, AK 995091

Mandalahalahallahallahallah

00 10,19ery DEAR COUNCIL MEMBERS, I AM WRITHA TODAY TO URAE FOX THE UBE OF ALL THE SETTLE MENT FUNDS TO ACQUIRE THE PRIVATE LAWOS WITHOU CHUGALLY NATIONAL FOREST, KENIN FJORDS NATIONAL PARK, ATOGNAR ISLAMS AND CODIAL NATIONAL MUDULE REPUGE. THIS WOURD ALLOW FOR THE OPPORTUDING to make up For some OF THE DAMANE DONE BY THE EXXON VALLOCZ WILDLIFE populations such As: SEA OTHERS SEALS HARLEWIN DUKS, MURRELOTS AND USUD SALMON COULD RECOVER, PLEASE RESIST PRESSURE TO SPEND MONEY ON RESEARCH PACILITIES. SINCERELY, CILMBY PACILITIES.

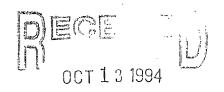
6-8-94 DERKSIR-PLEASE BULAR OF NORTH HPOGRAR +MAKEIT INDOTHE MORTH ARBGNAR STATE CAME REFURE THANKYOU, AMADO YC IDDI BR ROSIDOYT HUSEKER YELL BOTHER UBV25/2 Poplachie 99615 486-4026







EXON VALPEZ TRUSTER COUNTRY JIMAYERS Z= Xe. DIRECTOR EXUN VACPERSOTTLE METTRUSTICH 625 GST. ANCHORAGE A/C 9950/



ENNOW VALUEZ OIL SPILL October 10, 1994

Dear EVOS Trustee Council Members,

I am writing to you to express my support for the current negotiations between yourselves and the Eyak Corporation.

As I understand it, the Trustee Council is attempting to purchase timber rights from the Eyak Corporation to prevent the clear-cutting of major parcels of land in Prince William Sound and adjacent areas.

I would like to offer you my wholehearted support in this endeavor and encourage you to do what ever is necessary to prevent further unsustainable logging in this area.

I worked for the ironically dubbed Sound Development, Inc. which was logging here until the fall of last year. And while I would potentially have much to gain, financially, if logging were to continue in this area, I am no longer able to support the unsound logging practices that the Eyak Corporation has permitted to take place on their lands.

I have seen first-hand the disregard for stream boundaries as clear-cuts engulfed creeks that contained salmon which had returned to spawn. There can be no doubt that practices such as this can only further damage the already suffering wildstock returns in these waterways.

We must never forget that there is an incredibly delicate balance between the land, the water, and the skies. And that by doing something to protect one of them you are invariably helping the world as a whole.

Another concern that I would like to express is the likely impact that the clear-cutting of these tracts would have on the community of Cordova. While a certain amount of revenue would be generated for the city throughout the timber extraction process, it is probable that this would last but a few short years. The effects, however, would last for generations.

The City of Cordova is currently engaged in efforts to build a deep-water port at Shepard's Point. This is a major investment by, not only our community, but the state as well, to stimulate tourism in this region. The logging of this terrain would not only offer an appalling welcome mat to any visitors entering via Orca Inlet, but also destroy the optimum destination for day-trips out of Cordova.

Some of the proposed tracts are favorite places of mine for boating, fishing, and hiking. Simpson Bay and Nelson Bay are places of unimaginable beauty and I hope that someday I will be able to take my children and even grandchildren to these areas.

It is within your power to see to it that some kind of agreement is forged. I am aware that there are many details that still need to be worked out and that a deadline is rapidly approaching. If nothing else, I implore you to at least reach an agreement on the timber rights so that this incredible region retains its pristine splendor forever.

THANKYOU!


Sincerely,

Cordova, Alaska

Kevin Tritt

Kevin Tritt Box 2755 Cordova, AK 99574





EVOS Trustee Council 645 °G" Street Suite 401 Anchorage, AK 99501-3451

STATE OF ALASKA

DEPARTMENT OF LAW

OFFICE OF THE ATTORNEY GENERAL

WALTER J. HICKEL, GOVERNOR

PLEASE REPLY TO:

- 1031 WEST 4TH AVENUE, SUITE 200 ANCHORAGE, ALASKA 99501-1994 PHONE: (907) 269-5100 FAX: (907) 276-3697
- KEY BANK BUILDING 100 CUSHMAN ST., SUITE 400 FAIRBANKS, ALASKA 99701-4679 PHONE: (907) 451-2811 FAX: (907) 451-2846
- P.O. BOX 110300-DIMOND COURT HOUSE JUNEAU, ALASKA 99811-0300 PHONE: (907) 465-3600 FAX: (907) 465-6735

October 10, 1994

Molly McCammon Exxon Valdez Oil Spill Restoration Office 645 G Street Anchorage, Alaska 99501

Dear Molly,



EXXOR SOL SPILL

I am enclosing, for consideration by the Trustee Council, several letters sent to either Governor Hickel or Attorney General Botelho requesting the Trustee Council to take various actions.

Very truly yours,

BRUCE M. BOTELHO ATTORNEY GENERAL

By:

Alex Swiderski

Assistant Attorney General

Enclosure


AMS:mes

\mm.ams

I am writing to wal you to please consider a comprehensive purchase of all of the Eyak timber righty in the Cordona orea. At a life-long Alaskan, a mother of fine, and a concerned and actively involved citizen, d'feel strongly that it is wital to preserve our fem remnaing boreal perests. Alaska has a great and priceless resource of wilderness, one that should be prestected, rather than auctioned off to short-sighted prinate interests. Thouk you, her AIC Jusen Rught, AKANG SUSAN Kraft
P.O. BOX 878887
Wasillo, AK 99

SEP 4

PALMER, ALDUM



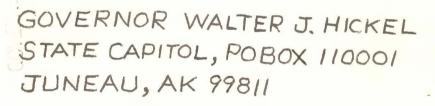
Governor Walter J. Hickel P.O. Box 110001 Juneau, AK 99811

September 27, 1994 CAW. POM Lovenor Walter J. Hickel State Capital, P.O. Box 110001 Juneau, ax 99811 Dear Lovernor Hickel, I have two concerns I would like to bring to your attention; 1. I would urge you to support the allocation of a minimum of \$500 million for habitat protection and preservation. Some costly surveys and studies are of value but too many end up mouldering away in some obscure file storage with little lenefit to anyone. I'm referring to dispersal of Exxon Valdey Oil Spill Restoration monies. Habitat is key to wildlife well being, more so than any other single factor. 2. a popular, well used, and readily accessible recreptional trail available to the people of Kodish now faces endangerment by logging and or development. Im referring to the 3 mile trail out to Termination Point. & urge you to use whatever means at your dyposal to protect the integrity of the volumble recreational facility, both for the people of Lodial, and for all alaskans who visit there. Sincerely JAMES R. MAHAFFEY James & Mahaffey 9601 MIDDEN WAY Anchorage,AK 99507

MAHAFFEY 9601 MIDDEN WAY ANCHORAGE, AK 99507







gov. Hichel - d have just written in Evas Trusta Council all DELS comments. 1) Strangthon the "Hables Protoclier budget to a least 500 million 2) Slash the bodget for " general Ristington" boordoggle, 3 Suppor large ocquisettos, mel puny parcels secretarded by dear outs, 4) Dans the area - Kenai Fjords North Park, chenego lando, 120, glil delando, Ejak lando, afognat delend, Modern Nove Welalez Refuge Then am All USRY important. Thank you mus Koraum Turad MRS. RICHARD H. TISDA

MRS. RICHARD H. TISDA 43 GREENWAY ST. CRANSTON, RI 02910-5913

MRS. RICHARD H. TISDA 43 GREENWAY ST. CRANSTON, RI 02910-5913





governor Waller of Hickel

State Capital

POBY 11000 DEGET VIEN

JONEAU. AR 99811

© USPS 1991

GOVERNOR'S CETYCH

September 12, 1994

LAW POM

AM SEP 26 1994
7,8,9,10,11,12,12,12,13,14,5,16

Governor Walter J. Hickel PO Box 110001 Juneau, AK 99811-0001

Re: Sea Life Center

Dear Governor Hickel:

I am writing to state my objection to the Sea Life Center project that you and others are trying to push forward with the help of funding from the Trustee Council of the Exxon Valdez oil spill.

Your efforts to try and open this center under the guise of a marine mammal research and rehabilitation center is outrageous. Put simply, the plan is a fake and the real intention of the center is just to capture and exploit wild sea mammals. At the present time, there are dozens of day cruises that roam the waters in Alaska allowing the public to see orcas, sea otters, sea lions and the rest of the animals planned for this center. There is absolutely no need to further disrupt their lives as they are still desperately trying to recover from the oil spill.

A study of the feasibility of this project performed by the Alaska Industrial Development and Export Authority show that the center would need \$4 million tourist dollars a year just to break even.

Thank you for your time and attention.

Sincerely,

Kathy C. Peirce 46 Dubuque Street

Manchester, NH 03102

DECEIVED)

GOVERNO -NOE

Tom and Kathy Peirce 46 Dubuque St. Manchester, NH 03102



Haladalahadhadhadhadhaadhadh



GOVERNOR WALTER J HICKEL DO BOX 110001 JUNEAU AK 99811-0001

HORNED BLADDERWORT, CALVERTON PONDS Horned Bladderwort, Utricularia cornuta, is a characteristic coastal plain pond species within the Peconic River Headwaters which includes Calverton Ponds, An underwater plant that catches small aquatic insects in sacs on its roots, the Horned Bladderwort sends a flower stalk above the water to bloom in late summer. (Photo: Don Sias) Pear Trustees I have just recieved the final EIS for the Restoration Plan. It is a monumental document. Once again, I urge you to support an Increase spending on Habitat protection to at least 500 million. Sincerely Yours P. 2. 2adis, 115-64 220St. Queens. N.7. 11411



POST CARD

Exxon Valdez Oil Spill Trustee Council 645 G Street Anchorage AK 99501 OCT 1 1 1994

October 12, 1994

To: The Exxon Valdez Advisory Committee.

Fax:907-276-7178

Dear Committee Members:

Alaska's economic future and prosperity depends on its renewable natural resources, especially those of its Oceans and Forests. In support of research to improve the growth and yield of the renewable resources, please establish a long-term investment fund under the auspices of the Alaska Science and Technology Foundation, or similar organization, to manage the earnings for resource development.

Sincerely,

John N. Alden

1117 Galena Street

Fairbanks, Alaska 99709

FAX: (305) 443-6074

3608 Royal Palm Avenue Miami, Florida 33133-6227 October 2, 1994

Exxon Valdez Oil Spill Trustee Council 645 G Street Anchorage, Alaska 995091

DEGEIVED OCT 1 1 1994

Dear Council Member:

EXXON VALDEZ OIL SPILL TRUSTEE COUNCIL

The Exxon Valdez oil spill was a dreadful disaster that never should have happened and whose effects will be felt forever. I am concerned about these effects. Although I live in Florida, I care about what is going on worldwide. I recently read that you received settlement funds for the case. However, the fragile Alaskan ecosystem is deteriorating quickly and your funds could be useful.

The Chugach National Forest is being bought out by developers, miners and loggers at a rapid rate. The same is true for Kenai Fjords National Park, Afognak Island and the Kodiak National Wildlife Refuge. I am urging you to use a portion of the settlement funds to buy out the private land in these areas. This would reduce the mining and oil traffic in these areas that could cause another such spill.

Environmentalists, ecologists and scientists are facing a great problem these days...

funds. We are losing these funds to the government and national administrations. When funds appear, such as in this case, they must be used wisely. Why not use them to protect the very areas the spill damaged? This issue is of immense importance and needs to be addressed.

Awaiting your comments,

Sincerely,

Oliver Bernstein

Oliver Bernstein 3608 Royal Palm Avenue Miami, Florida 33133-6227



Exxon Valdez Oil Spill Trustee Council 645 G Street Anchorage, Alaska 995091

Elizabeth Senear Box 762 Cordova, AK 99574

September 29, 1994

Jim Ayers EVOS Trustees Council 645 G St., Suite 402 Anchorage, Ak. 99574

Dear Mr. Ayers:

I urge you to accept the offer of the Eyak natives to sell their timber rights, and in some cases the land itself (Power Creek and Eyak Lake lands), as part of the habitat acquisition relating to the Exxon Valdez oil spill. I feel this is extremely important to the town of Cordova which was severely affected by the oil spill, as well as being personally important. The logging of these areas could have deleterious affects on fish and wildlife habitat in the Sound, both or which were damaged in the spill.

I have been a resident of Cordova since 1987, and reside here year round. I am a commercial fisherman, who has been a herring pound permit holder since 1988, in addition to participating in the salmon purse seine fishery and the halibut fishery in Area E. I also have a Bristol Bay drift permit.

Sincerely,

Elizabeth Senear

Chalath Luca



Senecer - Bix 7.62 - Cordorey Dk. 99574 MAIL DELAYED DUE TO INCORRECT ZIP CODE Jim Ayers EVOS Trostees Council 645 6. 5t. Svite 402 prchorage, pk 9757

4

Elizabeth Senear Box 762 Cordova, AK. 99574

September 29, 1994

EVOS Trustees Council 645 G St., Suite 402 Anchorage, AK 99574

Dear Council members:

I urge you to accept the offer of the Eyak natives to sell their timber rights, and in some cases the land itself, as part of the habitat restoration relating to the Exxon Valdez oildspill. I feel this is extremely important to the town of Cordova which was severly affected by the oil spill, as well as being personally important to me. The logging of these areas could have deleterious effects on fish and wildlife habitat in the Sound, both of which were damaged in the spill.

I have been a resident of Cordova since 1987, and reside here year round. I am a commercial fishermen, who has been a herring pound permit holder since 1988, in addition to participating in the salmon purse seine fishery and the halibut fishery. I also have a Bristol Bay drift permit.

Sincerely,

Elizabeth Senear

Elyabeth Seven



Seneer Box 762 Cardora DK 99574



MAIL DELAYED DUE TO INCORRECT ZIP CODE

EVOS Trosteas Council 645 6. St Svite 402 Anchorase, Ak 9 Sheldon I Morris
425 Grant St.
Bridgeport CJ06610-3222
October 6 th

Ethon Valdez Oil Spill

Trustee Council
645 A Street

Anchorge, ak

Dentlemen:

Jurge you to protect alaska's rain

forest from logging and other development
threats, and Jurge you to support spinding
at least \$500 million on habitat protection

yours truly,

Sheldon Drippin Morris



Morris
425 Grant St
Bridgeport CT 06610

7 007 8

Starry Cilicity Fallegiance...

Eddon Valdez Dil Spill Grustee Council 645G Street Anchorage ax 99501.

P.O. Bot 215/2 Juniary al 99802 October 8,1984

Dear Sin:

Le surge your committee to authorise the highest possible amount, hopefully \$500 million, to war for habitat ACQUISITION. Such acquisition is for more permanent and significant than studies or restoration.

I have worked on Kodiah Refuge; in areas of puget birt and memmal (not to mention fishing) I tolitat - which are currently Native owned. The refuge is pretty much a shell without inclusion of much of their now Native selected land. Venait forda National Park has outstanding bird habitat, merine manual rookines, and good salmon streams, must of which are on Native selections. Both of these areas, to my astonishment, were damaged by the spill, por they are justifiable for acquisition. There is they are justifiable for acquisition.

Sincerdy, Richard & Gordon



EXXC. AL OIL SPILL

RICHARD GORDON BOX 1512 JUNEAU, ALASKA 99802





Exxon Valder Oil Spill I moter Council 645 S. Street anchorages ak 99501



369 S. Franklin Street, Suite 200 Juneau, Alaska 99801 (907) 463-3466 Fax (907) 463-4453

September 6, 1994

Jim Ayers, Executive Director
Exxon Valdez Settlement Trustee Council
645 "G" Street
Anchorage, AK 99501

Dear Mr. Ayers:

Alaska Rainforest Tours is a central tour booking and trip planning service specializing in wilderness and wildlife watching experiences using local owner/operated tour businesses. We work with over 100 independent tour operators, lodge owners, charter skippers and B&B owners throughout the state on a regular basis. As the wilderness tourism industry continues to grow (which it will--Alaska is one of the premier wilderness destinations in an evershrinking world) demand for more pristine bays, coves, valleys and mountains will grow as well. This past year we saw a significant increase in the number of people specifically wanting to visit the Kodiak area to see wildlife (bears, sea otters and sea birds especially). With careful protection and stewardship we can protect fishery and wildlife habitat, forest diversity and provide jobs for many generations to come.

I thank the Trustees for their efforts in protecting areas to date and urge the Trustees to purchase all of North Afognak Island (I understand that your study rated this area as having the highest biological priority in the study area) and all of the Eyak timber rights in the Cordova area.

Thank your for your consideration.

Sincerely,

Karla Hart

Partner

DEGETYED OCT 11 1994

ENVOY VE SET OIL SPILL

P.S. Would you please see that my letter is copied to the Council Members.



Alaska Rainforest Tours

369 S. Franklin, Suite 200 Juneau, AK 99801



Jim Ayus, Exec. Director Exxon Valdey Settlement Truster Council 645 "G" Street Anchorage AK 9950) From : Kachemak Bay Wilderness Lodge PHONE No. : 907 235 8911

Oct.08 1994 2:32PM P01

PLEASE COPY THIS FOR ALL COUNCIL MEMBERS.

EVOS Trustee Council 645 G St. Anchorage, AK 99501 Box 956 Homer, AK 99603

Jim Ayers, Director

Oct.3, 1994

Dear Trustee Council,

Residents of Kachemak Bay are appreciative of your work to purchase the inholdings of Kachemak Bay State Park. Many interest groups worked long and hard to support the park buyback. Thank you for understanding the importance of habitat protection, and restoration.

We cannot sit back and rest though. We realize there are many habitat areas in the Exxon Valdez oil spill zones that need aid in the recovery of fish and wildlife species. Just like Kachemak Bay, there are many residents of Cordova and Kodiak that are working together with the community and private land owners to accomplish positive habitat protection. So many Alaskans are concerned about habitat issues; and it has been over 5 years now. We all encourage the Trustee Council to do everything in their power to expedite and assist in accomplishing habitat protection.

Many of us young Alaskans hope to look back with a sense of accomplishment - knowing we have helped preserve and protect our future - the habitat of Prince William Sound and Rodiak areas. Thank you.

Shannon McBride Shannon Homer, AK McBride

phone - 235-6175

PS:

On North Afognak Island, Pauls and Lauras Lakes area has your highest biologically important rating in your study. Could you please buy all of North Afognak Island?



Kachemak Bay Wilderness Lodge • China Poot Bay Homer, Alaska 99603-0956 • radio/phone (907) 235-8910 Diane and Mike McBride — Wilderness guide/naturalist

Attn: Mr. Jim Ayers. Director EVOS Trustee Council Anchorage, Alaska

FAX - 276-7178

Dear Council Members,

October 8, 1994

We have been in the tourism industry since 1971, and employ up to twenty Alaskans for six months or more. Our business has been viable due to the integrity of Kachemak Day. We thank you for the purchase of the park buyback.

We have been fortunate. There are other areas that deserve purchase as well - North Afognak Island, Simpson Bay, Sheep Bay and Port Gravina. We ask that your purchase all of Eyak Corporation timber rights. The land, streams, and wildlife need this habitat protection.

As members of the Alaska Wilderness Recreational Tourism Association (AWRTA) we recognize that many Alaskan businesses provide significant income into this state because of the integrity of the ecosystems. We strongly urge you to continue your good work towards more habitat acquisition. It means a lot to the tourist industy.

Thank you

Michael and Diane McBride

Could you copy this to distribute to all council members?





Ever since I was in high school, I wanted to come to Alaska and become a bush pilot. Today, not only have I left the midwest to fly, but also to fish. I have my own airplane and gillnet boat. Pretured is my favorite place on the west end of Hawkins Is.. There's a little lake I fly into. The trout fishing and deer hunting are world class. I take my kids and wife there, and my folks when they're in from Ohio every summer. The way the wind has sculpted the trees, it's like walking in a bonsail forest. Kind of enchanted look, Everyone in Prince William Sound hopes that negotiating points don't stand in the way of a comprehensive timber buyback. My family and friends hope you'll cut a deal with the Natives.


I hanks,

Jim Burn






EXXON VALDEZ OIL SPILL TRUSTEE COUNCIL







EXXON VALUE OF SPECE UNDERSTEE OF SPECE

Exxon Valdez Oil Spill Trustee Council Restoration Office 645 G Street Anchorage, AK 99501

Re: Sea Life Center

Dear Sir/Madam:

I am writing to state my objection to the Sea Life Center project that Governor Hickel of Alaska and others are trying to push forward with the help of funding from the Trustee Council.

Their efforts to try and open this center under the guise of a marine mammal research and rehabilitation center is outrageous. Put simply, the plan is a fake and the real intention of the center is just to capture and exploit wild sea mammals. At the present time, there are dozens of day cruises that roam the waters in Alaska allowing the public to see orcas, sea otters, sea lions and the rest of the animals planned for this center. There is absolutely no need to further disrupt their lives as they are still desperately trying to recover from the oil spill.

In addition, a study of the feasibility of this project performed by the Alaska Industrial Development and Export Authority show that the center would need \$4 million tourist dollars a year just to break even.

Please do what is necessary to ensure that this center does not get the funding from the Council. Although Exxon is responsible for the oil spill and all the pain and suffering that followed, they now have a chance to make a decision that will eliminate further suffering for the animals by refusing to fund such a hypocritical theme park.

Thank you very much for your time and consideration.

Sincerely,

Kathy C. Peirce 46 Dubuque Street

Manchester, NH 03102

SEP 19 1994

EXXON VALUEZ OIL SPILL TRUSTEE COUNCIL

68 Mill Road Extension Woodcliff Lake, NJ 07675

Exxon Valdez Oil Spill Trustee Council Restoration Office 645 G Street Anchorage, Alaska 99811-0001 September 6, 1994

Dear Sirs:

Thank you for your wisdom in refusing to contribute the the construction of the Alaska Sea Life Center, described by some as "Sea World North." As the film Free Willy pointed out, marine animal containment centers are interested in one thing, and the welfare of the animals they hold captive is not it. The excuse that the center is being constructed for scientific reasons is a fairly old lie. Japan has used it for justify its whaling expeditions. However, even if this park was being constructed for scientific reasons, this would still be no excuse to remove animals from their natural habitats. Scientific curiosity is no ore morally significant than public curiosity. Frankly, just the fact that Governor Hickel endorses this plan is proof enough that the interests of animals are being compromised, based on his record on animal issues. If you are interested in protecting marine mammals, I would suggest contributing to an organization that works in their defense, such as the American Cetacean Society, PO Box 2639, San Pedro, CA 90731. As for land animals, the Alaska Wildlife Alliance, PO Box 202022, Anchorage, AK 99520-2022 struggles to defend Alaska's embattled wild animals, and could undoubtedly use the funding. I hope you find these suggestions useful and choose to support on or both of these excellent organizations.

Sincerely.

Adam Weissman





EXXON VALDEZ OIL SPILL TRUSTEE COUNCIL

ANDERSON TUG & BARGE CO.

BOX 1315 • SEWARD, ALASKA 99664 (907) 224-5506

September 08, 1994

Exxon Valdez Oil Spill Trustee Council 645 G St., Suite 401 Anchorage, AK 99501-3451

Dear Sirs:

I highly recomment and endorse the Alaska SeaLife Center for full funding from the 1995 restoration program. The triad of research, rehabilitation and teaching/education will be a valuable addition to the restoration of the food chain and habitat of the Prince William Sound/North Gulf of Alaska regions.

Policies regarding Fisheries Management, Oil and Gas Exploration, Forest Management and the impact of Tourism on our marine life and habitat should be based on sound data and not emotional reactions. The Alaska SeaLife Center would provide a "home-port" for this information.

Please include the SeaLife Center in your funding.

Tharm E. Andenson

Thank you.

Sincerely,

Sharon E. Anderson

P. 01

situation leve.

To Everyone this loes Concern: (that you) my names Ken Bice. Live Been on afognack In for seven yes. Ive Been employed by mike valentine, tom Thomas, and now Dick Bukler for Silver Bay Logging, as a cutter Ive worked the woods in Mn. Int. Id. Tila, and here on afognack to dive worked in various types of trees, landscapes, weather Conditions, and wildlife habitato. Sately Live read articles, and heard people talk about the logging on afognack (mostly all Bull & might say) the last people to want all the trees cut is the loggis. what would we do then? Being here for seven you I can truthfully say that the Elk, Deer, and Bear are doing better, because of the Syging. Elk are naturaly a shyprainic animal In the Western States, they moved to the mountains because of the people in the valleys.

They declined in numbers for the lack of the feed neided. When logging came in the numbers increased Because of the grass in the logged off areas.

(This is not a secret all anyone has to do is check I+ 21 state.) The Elk & Over Population here havencreased quite well, the Better grass quality that's provided on account This also provides Bigges & Better Lighty horns, which in twin, with better Elk& Peur numbers, mean more feed for Bear when fish & Berries aren't as avsilable It doesn't take a Brain surgeon to figure out, Just Common serice, which some people are quite short of. Clear Cutting on afognock is the Best way for the

The volcanic and that settled here in the lary

ma e comme "manife

g commercial extension of a

manufacture of

g * 1

cassagain cuita se muna:

1900's has effected the tree's quite bad, Strenting there growthon quite a bit of the Ofter a tree has reached a certain point, they don't give off the oxigen that a young tiel thats healthy would. Koncor is doing a wonderfull job of reserving and making sure a new growth is coming back and is healthy for the future. at all they care whate going on, not just for tomorow, but for the long term efect for all Fish & Same, and Forest practices are always aware of what goes on around and along our rivers and lakes, for they OK, or reject and Change the way we cut along the waterways so we can take care of our water shels. Its a shame that a lot of people, will lose so much, if they believe what one person without insite says about logging on afograck Ex you vally money's wasn't meant for what its about to be used for we're about to lose not once but three times if we don't stop (1) By stopping the logging (2) By spending money for land (400 many trees were covered with oil) 3. By losing money intended to do good for people and there gamilys. opened an eyeball or two also,

Son't let things layeren here as they ided in the lower states.

If you've a point of vein please write to the truster bonneil for logging and let them know. Before you lose out.

Itank you Then Bice POBOX 509

Kodeick, AK

Cheri Woods 1016 Indiana Ave. Venice, CA 90291

DEGEIVED

Exxon Valdez Oil Spill Trustee Council 645 G St.
Anchorage, AK 99509

Dear Trustees,

EXXIDE VALUEZ OIL SPILL
TRUSTEE COUNCIL

Government studies show that, five years after the Exxon Valdez oil spill, most populations of injured wildlife, including sea otters, seals, harlequin ducks, murrelets, and wild salmon, have not yet begun to recover. These species depend on the rain forest for their continued existence. However, large areas of forest along the 1500 mile stretch of coastline affected by the spill are scheduled for clearcutting in the near future.

The \$600 million from the settlement paid by Exxon that the Council controls can be utilized to permanently protect this unique and precious region along the Gulf of Alaska. Many of the Native-owned corporations that control inholdings scheduled for logging would prefer to sell the lands or timber rights for habitat protection, rather than see them logged.

I strongly urge you to spend ALL of the settlement funds to acquire the private lands within Chugach National Forest, Kenai Fjords National Park, Afognak Island, and Kodiak National Wildlife Refuge. Only in this way can the wildlife populations of the region recover.

Sincerely,

Cheri Woods

Their Words





Exxon Valdes Oil Spill Trustee Council 645 G. St. Anchorage IAK 99509 Woods 1016 Indiana Ane Verice, CA 90591

Cordova District Fishermen United



P.O. Box 939 Cordova, Alaska 99574 (907) 424-3447 FAX (907) 424-3430

October 5, 1994

Steven Pennoyer, Director U.S. Department of Commerce National Marine Fisheries Service 709 West 9th Street, Room 453 Juneau, Alaska 99802-1668 RECEIVED

EXXON VALDEZ OIL SPILL
TRUSTEE COUNCIL

Dear Mr. Pennoyer:

Enclosed is a copy of a petition to the Exxon Valdez Oil Spill Trustee Council to hold its upcoming meeting in Cordova. At the time the petition was drafted, it was understood that the meeting would be held on October 31. We now understand that the meeting has been rescheduled for early November.

If there is anything we can do to further encourage you to come to Cordova, please let us know. Thank you for your consideration.

Sincerely,

CORDOVA DISTRICT FISHERMEN UNITED

Dorne Hawxhurst, Executive Director

cc: Jim Ayers

PETITION

TO THE EXXON VALDEZ OIL SPILL TRUSTEE COUNCIL TO HOLD ITS UPCOMING OCTOBER 31 MEETING IN CORDOVA

Whereas, the City of Cordova is situated in Prince William Sound and Prince William Sound was the area most affected by the Exxon Valdez oil spill disaster;

Whereas, most residents of the City of Cordova cannot afford to travel outside of Cordova to attend important meetings of the EVOS Trustee Council;

Whereas, the Trustee Council will be considering many important projects for Fiscal Year 1995 funding (such as the SEA research program and the Eyak habitat acquisition) that directly concern the residents of Cordova;

Whereas, the Trustee Council has not met in Cordova before and has never experienced Cordova's hospitality firsthand;

Therefore, be it resolved that we, the undersigned, hereby request that the Exxon Valdez Trustee Council conduct its upcoming October meeting in the City of Cordova.

Name	Signature	P.O. Box	Telephone
Elizabeth Senear	Clydoth Senson	Box 762	(907) 424-5611
Bill REID Jr	Wm R Rid	BX 1234	4247448
MONICA D. RIEDEL	Moniea Rudel	Bx 1005	424-3241
SAMES L. Myki	1And Jams 1. Willing	Box 124	11 424-3421
	Pero Conal Mind		
HEIDI BABIL	1 . 0 70	luc 120	8 424 7244
Russell E	P.	.C. 133	424-5102
Every Pertugis	y P.O	112 x10	7211
before, lo	of po) B 0x3/	r 3507
Mry well	1. P.O	BOX21	<u>~ 55</u> 07
Maxaret Belle Michel	Iron Belle Mi	chalson 32	5 5111
Aprilian Knillan	der Jatuin Kall Michael C. Anderson	lander 22	12 424-7603
Mar C. Aul.	mark c.finderso.	B416	,03 3142
Heather McC	costy flatter D. T	Mcleuty B	W 2368 7485
Nancy Bird	Janey B	rerel Box	1185 7466
CRAJA BLAU	Chang Bla		× 1562 7555
Chair sho	p.o.300		424-3197
Paul Sm	fortsbart Bu	×233 °	124 3421
	Box	1552	424-3654
') (

PETITION

TO THE EXXON VALDEZ OIL SPILL TRUSTEE COUNCIL TO HOLD ITS UPCOMING OCTOBER 31 MEETING IN CORDOVA

Whereas, the City of Cordova is situated in Prince William Sound and Prince William Sound was the area most affected by the Exxon Valdez oil spill disaster;

Whereas, most residents of the City of Cordova cannot afford to travel outside of Cordova to attend important meetings of the EVOS Trustee Council;

Whereas, the Trustee Council will be considering many important projects for Fiscal Year 1995 funding (such as the SEA research program and the Eyak habitat acquisition) that directly concern the residents of Cordova;

Whereas, the Trustee Council has not met in Cordova before and has never experienced Cordova's hospitality firsthand;

Therefore, be it resolved that we, the undersigned, hereby request that the Exxon Valdez Trustee Council conduct its upcoming October meeting in the City of Cordova.

Name	Signature	P.O. Box Box 2676	Telephone
Cheistin	· E Holmes Chite	H.C. CORDOVA	424-3328
Mark House	Per SoluMach	forces corder	424.3143
Fred NEW	IRTH Food News	D BOX 1/1	12 424-7670
Jon Be	hends gars Bur	4 pcb Box 14	
Ralph Lo	hee The The	ted Boy 1	1 424-7170
Kuthati	ANSEN Quethella	then Box 23	302 424-3889
Kay ad	ems Kay Adar	ns Box 90	
DONNIS	M Guire DOM	J P.O. B.x.	16/1 424-3884
	Snik Robert C. S.		
	L MEINIS Thefo	/ .	
	THEREN Seff The		645 474-4383
	BROCKERT teter	1	x 2326 424-3204
	Bernard John		
	en Adkins	Box 44	424-7311
Sita	, Nowicki P	Bex:	2232 445492
Macau	JERAN My 4	Dt 14	(N 424-5013
RONF	NOERSON Emplos	luson Box16	4 424-1304
•	- , w		

PETITION

TO THE EXXON VALDEZ OIL SPILL TRUSTEE COUNCIL TO HOLD ITS UPCOMING OCTOBER 31 MEETING IN CORDOVA

Whereas, the City of Cordova is situated in Prince William Sound and Prince William Sound was the area most affected by the Exxon Valdez oil spill disaster;

Whereas, most residents of the City of Cordova cannot afford to travel outside of Cordova to attend important meetings of the EVOS Trustee Council;

Whereas, the Trustee Council will be considering many important projects for Fiscal Year 1995 funding (such as the SEA research program and the Eyak habitat acquisition) that directly concern the residents of Cordova;

Whereas, the Trustee Council has not met in Cordova before and has never experienced Cordova's hospitality firsthand;

Therefore, be it resolved that we, the undersigned, hereby request that the Exxon Valdez Trustee Council conduct its upcoming October meeting in the City of Cordova.

Name	Signature	P.O. Box	Telephone
Michael Obea	y Wilal Ofen	1052	7758
C.K. WEAVERLIN	16 That I man	895	5565
DORNE HAWXHUR	ST Die Hanget	856	5757
J. Michael N	DONAN Of Khall Don	a 130	3564
JUSAN J. DO	SIE / See	895	5565
Evelyn D. Bron	in Evelyn Brown	306	5314
· ·	es-Kopchak Banday		1126/9178
\sim	Ter Larpon	Bee	3915
	Sandraden	965	3373
Linden O'T) ble 1875	3173
James N. 6			578/
Steve W		ellow 1371	5765
Rosser J. P.	us 20 Al	- 3×17	1 5657
RSS		12	91 -3146
Jenlye 4.	Oswalf Pendon 4.	Oswalt 130	75-90
Such Meh	y Supal	110	6 3616
Grawandi	black SEAWAN	GEHUBACH 1	834 7424
Jack Ba	bil Jack	Babie	1208 7244
ROBERT ECKL		0.0	74- 5726



Cordova District Fishermen United

P.O. Box 939 Cordova, Alaska 99574



Gim Ayers EVOS Trustee Courcil 645 & Street, Str 401 Anchorage, ak 99501-3451