Exxon Valdez Oil Spill Trustee Council

Restoration Office 645 G Street, Suite 401, Anchorage, Alaska 99501-3451 Phone: (907) 278-8012 Fax: (907) 276-7178



AGENDA EXXON VALDEZ OIL SPILL TRUSTEE COUNCIL MEETING MAY 29, 1997 @ 5:15 P.M. RAE BUILDING, 125 3rd Avenue, SEWARD

DRAFT

5/23/97

9:49 am

Trustee Council Members:

BRUCE BOTELHO/CRAIG TILLERY Attorney General/Trustee State of Alaska/Representative MICHELE BROWN Commissioner Alaska Department of Environmental Conservation

DEBORAH WILLIAMS Trustee Representative for Fish & Wildlife & Parks U.S. Department of the Interior

STEVE PENNOYER Director, Alaska Region National Marine Fisheries Service PHIL JANIK Regional Forester - Alaska Region U.S. Department of Agriculture Forest Service

FRANK RUE Commissioner Alaska Department of Fish & Game

1. Call to Order 5:15 p.m.

- 2. Update on Restoration Program Molly McCammon, Executive Director
- 3. Discussion of Long-Term Restoration Research Needs Dr. Robert Spies, Chief Scientist
- 4. Comments by the Trustee Council Members
- 5. Public Comment
- 6. Film "Alutiiq Pride: A Story of Subsistence"

Adjourn -7:45 p.m. 8:00

raw

Trustee Agencies

State of Alaska: Departments of Fish & Game, Law, and Environmental Conservation United States: National Oceanic and Atmospheric Administration, Departments of Agriculture and Interior

Exxon Valdez Oil Spill Trustee Council

Restoration Office 645 G Street, Suite 401, Anchorage, Alaska 99501-3451 Phone: (907) 278-8012 Fax: (907) 276-7178



	EXXON VALDEZ OIL SPILL MAY 29, 19	SENDA TRUSTEE COUNCIL MEETING 97 @ 5:15 P.M. 5 3rd Avenue, SEWARD						
Trustee Council Members:								
Attor	CE BOTELHO/CRAIG TILLERY ney General/Trustee of Alaska/Representative	MICHELE BROWN Commissioner Alaska Department of Environmental Conservation						
DEBORAH WILLIAMS Dan Schure Trustee Representative for Fish & Wildlife & Parks U.S. Department of the Interior		PHIL JANIK (Regional Forester - Alaska Regional Forester - Alaska Region U.S. Department of Agriculture Forest Service						
Direc	VE PENNOYER / Brie (Jenico ctor, Alaska Region onal Marine Fisheries Service	FRANK RUE Commissioner Alaska Department of Fish & Game						
1.	Call to Order 5:15 p.m.	ter - chart.						
2.	Update on Restoration Program - Molly	/ McCammon, Executive Director						
3.	Discussion of Long-Term Restoration F Scientist	Research Needs - Dr. Robert Spies, Chief						
4.	Comments by the Trustee Council Men	nbers , Ted '						

- 5. Public Comment
- 6. Film "Alutiiq Pride: A Story of Subsistence"

Adjourn - 7:45 p.m.

fr mtg. ve

raw

Trustee Agencies

State of Alaska: Departments of Fish & Game, Law, and Environmental Conservation United States: National Oceanic and Atmospheric Administration, Departments of Agriculture and Interior

un Moley Buston-"Moley Buston-"Com pacieitator coordination Dig "we wave find for the providence " was not notique og meeting. Oversight alula to pat out support Sealige center ejenisit project -Nutive use og see mammes. poelect. museum (repository artifacts should go back to communities a lot of people don't suppt. Dennis Lotth -- PWSRCAC brd og duestos. prevention most important # would like money to prevention. value og simulation * Africa for our office to intact commy facilitators Linda Clayton - UAF Compus scurtist + ferining family -AJ faul - VAF triligist -would like reserve to seperpeture june - longulige. fede don't do research like this in spillares. Bud Rice, NPS - will current structure of TC gist Croig-council shared be replaced in 2001.

Churk Alams - support endowment is good jokes - lond acques. one grut, but sea culter por - researches oney way to protect. Lohn Hendricke - city couniel resolution supporting research trust. . use pum, june as model for trust.

Trustee Council Town Meeting in Seward May 29, 1997

- 1:30 Depart Anchorage on FS Air Service 6121 South Airpark Place Anchorage 248-9595
- 2:00 Arrive Seward
- 2:15 Tours of: Alaska SeaLife Center Alaska Railroad Depot Mariculture Facility

DRA F F

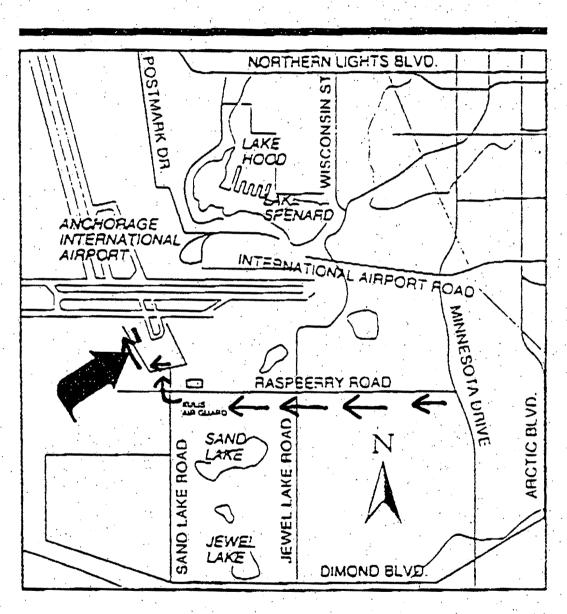
5:15 Trustee Council Town Meeting Rae Building 125 3rd Avenue

8:00 Meeting Adjourn

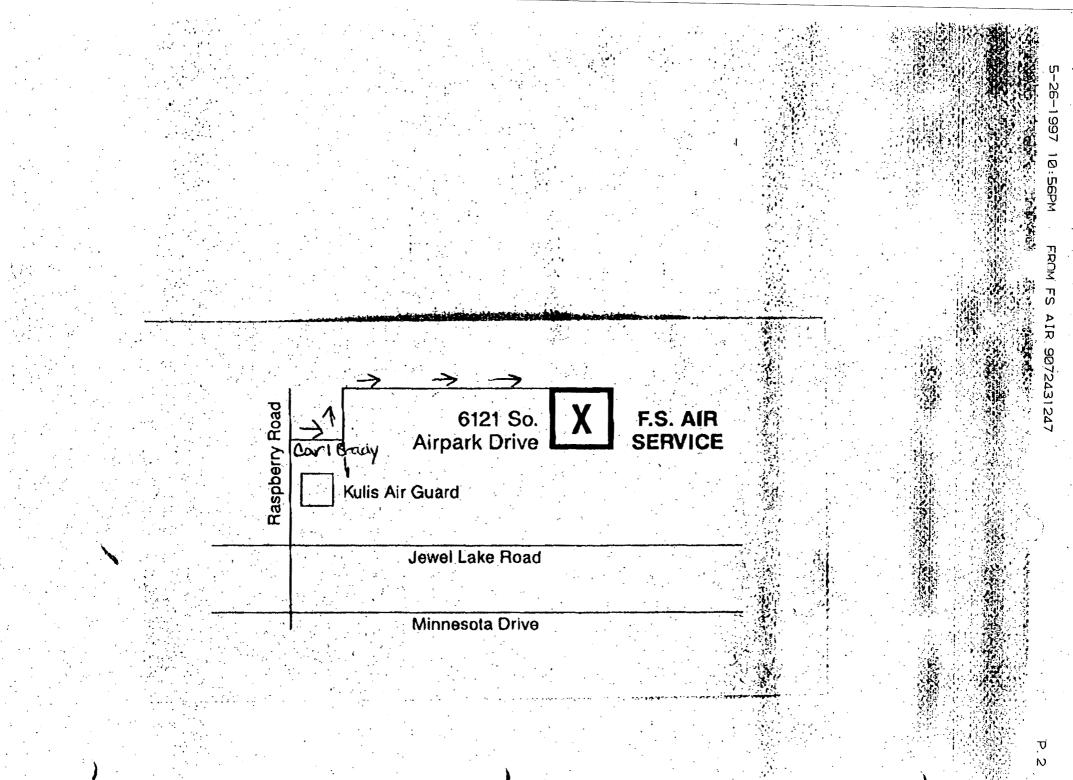
8:15 Dinner in Seward??

9:30 Arrive in Anchorage

FS Air Service



Anchorage International Airport 6121 South Airpark Place • Anchorage, Alaska 99902 907-248-9595 800-478-9595 (In AK) • Fax 907-243-1247



Exxon Valdez Oil Spill Trustee Council 645 G Street Anchorage AK 99603

EXXON VALDEZ OIL SPILL TRUSTEE COUNCIL

MAY 1.0 1997

Thank you for all you have done so far to protect fish and wildlife habitat from Prince William Sound to Kodiak.

We need your help again. Please buy and protect available fish and wildlife habitat on north Afognak Island. In particular, please protect the valuable red, silver, and pink salmon fisheries in the Pauls and Laura Lakes ecosystem. Thank you

Sincerely,

name: <u>ROBERT CROWELL</u> address: <u>747 D N ALYESKA</u> (signature) city/state/zip: <u>KODIAK AK 99615</u> phone: <u>487 2693</u>

Éxxon Valdez Oil Spill Trustee Council 645 G Street Anchorage AK 99603

Dear Trustee Council,

EXXON VALDEZ OIL SPILL TRUSTEE COUNCIL

MAY 1.0 1997

Thank you for all you have done so far to protect fish and wildlife habitat from Prince William Sound to Kodiak.

We need your help again. Please buy and protect available fish and wildlife habitat on north Afognak Island. In particular, please protect the valuable red, silver, and pink salmon fisheries in the Pauls and Laura Lakes ecosystem. Thank you.

Sincerely,

name: Kegan (signature) address: 410 Carolyn street. city/state/zip: Kodiak Al. 99415phone: 48e 6922

1825 - 1975

Exxon Valdez Oil Spill Trustee Council 645 G Street Anchorage AK 99603 MAY 1 6 1997

EXXON VALDEZ OIL SPILL TRUSTEE COUNCIL

Thank you for all you have done so far to protect fish and wildlife habitat from Prince William Sound to Kodiak.

We need your help again. Please buy and protect available fish and wildlife habitat on north Afognak Island. In particular, please protect the valuable red, silver, and pink salmon fisheries in the Pauls and Laura Lakes ecosystem. Thank you.

Sincerely,

name: <u>FRANK CONVERSE</u> address: <u>POB 809</u> (signature) city/state/zip: <u>KODAK AK</u> phone: _____

MAY 1 6 1007

Dear Trustee Council,

Anchorage AK 99603

645 G Street

Exxon Valdez Oil Spill Trustee Council

EXXON VALUEZ UN SPILL . TRUSTEE COMMON

Thank you for all you have done so far to protect fish and wildlife habitat from Prince William Sound to Kodiak.

Sincerely,

nlerno Ausan C. A name: (signature) address: 905-6 city/state/zip: Kodiak, AK 99615 phone: 487-4474

Exxon Valdez Oil Spill Trustee Council 645 G Street Anchorage AK 99603 MAY 1 0 1007

Street and the start of the

Dear Trustee Council,

name: //

address:

city/state/zip:

THU ME CES

24 A4 25 35

EXXON VALDEZ OIL SPILL Thank you for all you have done so far to protect fish and

wildlife habitat from Prince William Sound to Kodiak.

We need your help again. Please buy and protect available fish and wildlife habitat on north Afognak Island. In particular, please protect the valuable red, silver, and pink salmon fisheries in the Pauls and Laura Lakes ecosystem. Thank you.

Sincerely

E phone:

Exxon Valdez Oil Spill Trustee Council 645 G Street Anchorage AK 99603

Endires

Dear Trustee Council,

EXXON VALDEZ OIL SPILL TRUSTEE COUNCIL

MAY 1 6 1997

Thank you for all you have done so far to protect fish and wildlife habitat from Prince William Sound to Kodiak.

Sincerely name: Hete Henelaulis address: BOX 54 (signature) city/state/zip: Unalus la A/2. 29685 _ phone: (207) 581-18

Exxon Valdez Oil Spill Trustee Council 645 G Street • Anchorage AK 99603 MAY 1.0 1097

EXXON VALDEZ OIL SPILL

MAY 1 6 1997

Thank you for all you have done so far to protect fish and wildlife habitat from Prince William Sound to Kodiak

We need your help again. Please buy and protect available fish and wildlife habitat on north Afognak Island. In particular, please protect the valuable red, silver, and pink salmon fisheries in the Pauls and Laura Lakes ecosystem. Thank you

Sincerely,

name: 🛆 address: // phone: city/state/zip:

Exxon Valdez Oil Spill Trustee Council 645 G Street Anchorage AK 99603

Dear Trustee Council,

Thank you for all you have done so far to protect fish and wildlife habitat from Prince William Sound to Kodiak.

We need your help again. Please buy and protect available fish and wildlife habitat on north Afognak Island. In particular, please protect the valuable red, silver, and pink salmon fisheries in the Pauls and Laura Lakes ecosystem. Thank you.

Sincerely,

L RONE name: JEFFRC1 (signature) address: 753 ALTESICA phone: city/state/zip: KonIMIC AIC

MAY 1 0 1997

Dear Trustee Council,

EXXON VALDEZ OIL SPILL TRUSTEE COUNCIL so far to protect fish and

Thank you for all you have done so far to protect fish and wildlife habitat from Prince William Sound to Kodiak

- 11

We need your help again Please buy and protect available fish and wildlife habitat on north Afognak Island. In particular, please protect the valuable red, silver, and pink salmon fisheries in the Pauls and Laura Lakes ecosystem. Thank you

Sincerely,

name Sara Quesnon Sora Cueros address: <u>Po Bax 9031</u> (signature) city/state/zip: <u>Kakak ak 996</u>5phone: <u>486-2892</u>

Exxon Valdez Oil Spill Trustee Council ECEIVE 645 G Street Anchorage AK 99603

Dear Trustee Council,

EXXON VALDEZ OIL SPILL TRUSTEE COUNCIL

Thank you for all you have done so far to protect fish and wildlife habitat from Prince William Sound to Kodiak.

Sincerely, name: (signature) address: city/state/zip: phone: 486-1952

Exxon Valdez Oil Spill Trustee Council 645 G Street Anchorage AK 99603 .0 1997

Dear Trustee Council, **EXXON VALDEZ OIL SPILL TRUSTEE COUNCIL** Thank you for all you have done so far to protect fish and wildlife habitat from Prince William Sound to Kodiak.

We need your help again. Please buy and protect available fish and wildlife habitat on north Afognak Island. In particular, please protect the valuable red, silver, and pink salmon fisheries in the Pauls and Laura Lakes ecosystem. Thank you.

name: <u>Nancy Padgot</u> address: <u>Zo2CEnterSt #315</u>=335 city/state/zip: <u>Kodic & AK 99615</u> phone: <u>4861938 msg</u>

Exxon Valdez Oil Spill Trustee Council 645 G Street Anchorage AK 99603

Dear Trustee Council,

EXXON VALDEZ OIL SPILL TRUSTEE COUNCIL

MAY 100 (997

Thank you for all you have done so far to protect fish and wildlife habitat from Prince William Sound to Kodiak.

Sincerely. name: Stewar address: 207 Can (signature) city/state/zip: Kodig phone:

D)目 Exxon Valdez Oil Spill Trustee Council 645 G Street 1997 Anchorage AK 99603

EXXON VALDEZ OIL SPILL TRUSTEE COUNCIL

Thank you for all you have done so far to protect fish and wildlife habitat from Prince William Sound to Kodiak.

We need your help again. Please buy and protect available fish and wildlife habitat on north Afognak Island. In particular, please protect the valuable red, silver, and pink salmon fisheries in the Pauls and Laura Lakes ecosystem. Thank you.

Sincerely, name: address: V. 1 signature Mak AK phone 90 city/state/zip:K

Exxon Valdez Oil Spill Trustee Council DECEIVED

Dear Trustee Council,

EXXON VALDEZ OIL SPILL Thank you for all you have done so far to protect fish and wildlife habitat from Prince William Sound to Kodiak.

Sincerely, name: address: 905B AUIATION (signature) city/state/zip: KODINE phone: 4/87

> EXXON VALDEZ OIL SPILL TRUSTEE COUNCIL

0 1007

Dear Trustee Council,

Thank you for all you have done so far to protect fish and wildlife habitat from Prince William Sound to Kodiak.

We need your help again. Please buy and protect available fish and wildlife habitat on north Afognak Island. In particular, please protect the valuable red, silver, and pink salmon fisheries in the Pauls and Laura Lakes ecosystem. Thank you.

Sincerely,

name: address: (signature city/state/zip; phone: 670 224

Exxon Valdez Oil Spill Trustee Council 645 G Street 0/1007 1 HAY Anchorage AK 99603

Dear Trustee Council,

EXXON VALUEZ ON SALL

Thank you for all you have done so far to protect fish and wildlife habitat from Prince William Sound to Kodiak.

Sincerety, name: address: 370 (signature) city/state/zip. horase al phone: 907

Dear Trustee Council.

Thank you for all you have done so far to protect fish and wildlife habitat from Prince William Sound to Kodiak

We need your help again. Please buy and protect available fish and wildlife habitat on north Afognak Island. In particular, please protect the valuable red, silver, and pink salmon fisheries in the Pauls and Laura Lakes ecosystem. Thank you

Sincerely.

12(

Und

phone: 4

FXXO

Exxon Valdez Oil Spill Trustee Council

city/state/zip KOYIXKA 7

645 G Street Anchorage AK-99603

name:

address. R. (). Pu

Dear Trustee Council,

EXXON VALUEZ OIL SPILL TRUSTEE COUNCIL

MAY 1 0 1997

(signature)

87-25

Thank you for all you have done so far to protect fish and wildlife habitat from Prince William Sound to Kodiak.

We need your help again. Please buy and protect available fish and wildlife habitat on north Afognak Island. In particular, please protect the valuable red, silver, and pink salmon fisheries in the Pauls and Laura Lakes ecosystem. Thank you

Sincerely,

name: M. MONROG address: 11233 S. RUSSIAN CREEK (signature) city/state/zip: KODIAL AK 99615 phone: 487-4414

Dear Trustee Council,

EXXON VALDEZ OIL SPILL

MAY 1 6 1097

E(C

Thank you for all you have done so far to protect fish and wildlife habitat from Prince William Sound to Kodiak.

We need your help again. Please buy and protect available fish and wildlife habitat on north Afognak Island. In particular, please protect the valuable red, silver, and pink salmon fisheries in the Pauls and Laura Lakes ecosystem. Thank you:

Sincerely,

namé address: 3 **ି**ଏଠି 🗍 city/state/zip: phone

Exxon Valdez Oil Spill Trustee Cou 645 G Street Anchorage AK 99603

Dear Trustee Council,

EXXON VALUEZ OIL SPILL

0 (007.

Thank you for all you have done so far to protect fish and wildlife habitat from Prince William Sound to Kodiak.

Sincerely, name: h address: (signature) phone: 486-2 city/state/zip: /sc/ia

Dear Trustee Council,

Thank you for all you have done so far so protect fish and wildlife habitat from Prince William Sound to Kodiak

We need your help again. Please buy and protect available fish and wildlife habitat on north Afognak Island. In particular, please protect the valuable red, silver, and pink salmon fisheries in the Pauls and Laura Lakes ecosystem. Thank you

Sincerely,

name. <u>Allen Clark</u> address: <u>1434 Meinzein View DR</u> (signature) city/state/zip: <u>Ledick Ak 986/5</u> phone: <u>907 - 486 - 5956</u>

Exxon Valdez Oil Spill Trustee Council 645 G Street Anchorage AK 99603

Dear Trustee Council,

EXXON VALUEZ OIL SPILL TRUSTEE COUNCIL

MAY 1 0 1997

Thank you for all you have done so far to protect fish and wildlife habitat from Prince William Sound to Kodiak.

We need your help again. Please buy and protect available fish and wildlife habitat on north Afognak Island. In particular, please protect the valuable red, silver, and pink salmon fisheries in the Pauls and Laura Lakes ecosystem. Thank you.

Sincerely,

name: d (signature) address: (city/state/zip: phone:

Exxon Valdez Oil Spill Trustee Council 645 G Street MAY 1 6 1997 Anchorage AK 99603

name:

address: 202 city/state/zip:

EXXON VALDEZ OIL SPILL TRUSTEE COUNCIL

Thank you for all you have done so far to protect fish and wildlife habitat from Prince William Sound to Kodiak

We need your help again. Please buy and protect available fish and wildlife habitat on north Afognak Island. In particular, please protect the valuable red, silver, and pink salmon fisheries in the Pauls and Laura Lakes ecosystem. Thank you.

Sincerely

phone:

Exxon Valdez Oil Spill Trustee Council 645 G Street Anchorage AK 99603

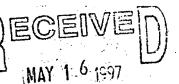
Dear Trustee Council,

EXXON VALDEZ OIL SPILL TRUSTEE COUNCIL

TRUSTEE COUNCIL Thank you for all you have done so far to protect fish and wildlife habitat from Prince William Sound to Kodiak.

Sincerely, name: (signature) address: city/state/zip: phone:





Exxon Valdez Oil Spill Trustee Counci 645 G Street MAY 1 6 1997 Anchorage AK 99603

the state of the s

Dear Trustee Council,

EXXON VALDEZ OIL SPILL TRUSTEE COUNCIL

Thank you for all you have done so far to protect fish and wildlife habitat from Prince William Sound to Kodiak.

We need your help again. Please buy and protect available fish and wildlife habitat on north Afognak Island. In particular, please protect the valuable red, silver, and pink salmon fisheries in the Pauls and Laura Lakes ecosystem. Thank you.

Sincerely. name: Offer No Holm Olives YL address: Box 3865 (signature) city/state/zip: Kodink AK phone: 967-486-6957

Exxon Valdez Oil Spill Trustee Council 645 G Street Anchorage AK 99603

Dear Trustee Council,

XAUN VALDEZ OIL SPILL HUSTEE COUNCIL

MAY 1 6 1997

드니 ♥ !드

Thank you for all you have done so far to protect fish and wildlife habitat from Prince William Sound to Kodiak.

We need your help again. Please buy and protect available fish and wildlife habitat on north Afognak Island. In particular, please protect the valuable red, silver, and pink salmon fisheries in the Pauls and Laura Lakes ecosystem. Thank you.

Sincerely,

name: Timt Cinby Mothe address: 2406 NE Red Sumset 18, 77 1021 (Signatur city/state/zip: Gresham, OR 97030 phone: 503- 668-498

ĨŤ



645 G Street MAY 1 6 1997 Anchorage AK 99603 EXXON VALDEZ OIL SPILL Dear Trustee Council, TRUSTEE COUNCIL Thank you for all you have done so far to protect fish and wildlife habitat from Prince William Sound to Kodiak. We need your help again. Please buy and protect available fish and wildlife habitat on north Afognak Island. In particular, please protect the valuable red, silver, and pink salmon fisheries in the Pauls and Laura Lakes ecosystem. Thank you, Sincerely. name: Michelle Hardenbrock Min (signature) address: 738 Alveske H HDE city/state/zip: Kod.c.K. AK 99/15 phone: 487-4982 Exxon Valdez Oil Spill Trustee Council 645 G Street MAY 1 6 1997

Exxon Valdez Oil Spill Trustee Council

Dear Trustee Council,

Anchorage AK 99603

EXXON VALDEZ OIL SPILL TRUSTEE COUNCIL

Thank you for all you have done so far to protect fish and wildlife habitat from Prince William Sound to Kodiak.

Sincerely, name: address: Box 8976 (signature) city/state/zip: Kost-99614phone: 90 486

요즘, 영양은 영상 이 없는 것이 없다.

Dear Trustee Council,

EXXON VALDEZ OIL SPILL

Thank you for all you have done so far to protect fish and wildlife habitat from Prince William Sound to Kodiak.

We need your help again. Please buy and protect available fish and wildlife habitat on north Afognak Island. In particular, please protect the valuable red, silver, and pink salmon fisheries in the Pauls and Laura Lakes ecosystem. Thank you.

Sincerely,

name TOB/ SULLIVAN Tog Sull address: BOX 3047 city/state/zip: KOD(A= phone: 907-486-1451

Exxon Valdez Oil Spill Trustee Council 645 G Street Anchorage AK 99603

Dear Trustee Council,

EXXON VALDEZ OIL SPILL TRUSTEE COUNCIL

E

Thank you for all you have done so far to protect fish and wildlife habitat from Prince William Sound to Kodiak.

Sincerely, name: (HARLES (HRISTENSEN (signature) address: phone: 84 city/state/zip: LARSON BAG

Dear Trustee Council,

andra a direttera

EXXON VALDEZ OIL SPILL TRUSTEE COUNCIL

MAY 1:6 1997

Thank you for all you have done so far to protect fish and wildlife habitat from Prince William Sound to Kodiak.

We need your help again Please buy and protect available fish and wildlife habitat on north Afognak Island. In particular, please protect the valuable red, silver, and pink salmon fisheries in the Pauls and Laura Lakes ecosystem. Thank you

Sincerely,

name: <u>George Ball</u> address: <u>P.O. Box 336</u> (signature) city/state/zip: <u>Koliak, AK 996</u> phone: <u>907 (486-5046</u>

Exxon Valdez Oil Spill Trustee Council 645 G Street Anchorage AK 99603

Dear Trustee Council,

EXXON VALDEZ OIL SPILL TRUSTEE COUNCIL

MAY 1 6 1997

Thank you for all you have done so far to protect fish and wildlife habitat from Prince William Sound to Kodiak.

We need your help again. Please buy and protect available fish and wildlife habitat on north Afognak Island. In particular, please protect the valuable red, silver, and pink salmon fisheries in the Pauls and Laura Lakes ecosystem. Thank you.

Sincerely,

name: JESSE VIZCOCHO address: <u>P.O. Box 803</u> city/state/zip: KODIAC, AK-996/5phone: (907

Exxon Valdez Oil Spill Trustee Council 645 G Street MAY 1 6 1997 Anchorage AK 99603

EXXON VALDEZ OIL SPILL TRUSTEE COMMEN

Thank you for all you have done so far to protect fish and wildlife habitat from Prince William Sound to Kodiak.

We need your help again. Please buy and protect available fish and wildlife habitat on north Afognak Island. In particular, please protect the valuable red, silver, and pink salmon fisheries in the Pauls and Laura Lakes ecosystem. Thank you:

Sincerely,

Maria name: Mark Woite) address: P.D. Box 8505 (signature) city/state/zip: Kodia K. AK 99615 phone: 486-2409

ECENVE Exxon Valdez Oil Spill Trustee Council 645 G Street Anchorage AK 99603 MAY 1 6 1997

Dear Trustee Council,

のキアー

EXXON VALDEZ OIL SPILL Thank you for all you have done so far to protect fish and

wildlife habitat from Prince William Sound to Kodiak.

Sincerely, name: Reacon An address: 210 A (signature) 9960 phone: 487 - 2690 city/state/zip: KONAK AR

Exxon Valdez Oil Spill Trustee Council 645 G Street Anchorage AK 99603

EXXON VALDEZ OIL SPILL Thank you for all you have done so far to protect fish and wildlife habitat from Prince William Sound to Kodiak.

MAY 1 6 1997

We need your help again. Please buy and protect available fish and wildlife habitat on north Afognak Island. In particular, please protect the valuable red, silver, and pink salmon fisheries in the Pauls and Laura Lakes ecosystem. Thank you.

Sincerely, Ron name: address: PO (signature) city/state/zip: Kodi phone:

Exxon Valdez Oil Spill Trustee Council 645 G Street Anchorage AK 99603

MAY 1 6 1997

Dear Trustee Council,

FXXON VALDEZ OIL SPILL TRUSTEE COUNCIL

Thank you for all you have done so far to protect fish and wildlife habitat from Prince William Sound to Kodiak.

Sincerely. name: 111155FG address: \mathcal{PD} gnature) city/state/zip: KOP Ulthone: 44

Exxon Valdez Oil Spill Trustee Council	
645 G Street	
Anchorage AK 99603	MAY 1 6 1997

EXXON VALDEZ OIL SPILL TRUSTEE COUNCIL

Thank you for all you have done so far to protect fish and wildlife habitat from Prince William Sound to Kodiak

We need your help again. Please buy and protect available fish and wildlife habitat on north Afognak Island. In particular, please protect the valuable red, silver, and pink salmon fisheries in the Pauls and Laura Lakes ecosystem. Thank you.

Sincerely,

name STEVEN J. KUSSELL address: <u>10 Box 39773</u> city/state/zip: <u>KoBIAK AK 49415</u> phone (907) 450-5965

Exxon Valdez Oil Spill Trustee Council MAY 1 6 1997 Anchorage AK 99603

Dear Trustee Council,

EXXON VALDEZ OIL SPILL TRUSTEE COUNCIL

Thank you for all you have done so far to protect fish and wildlife habitat from Prince William Sound to Kodiak.

Sincerely name: // address: PO Box (signature) phone: city/state/zip:

Exxon Valdez Oil Spill Tr	rustee Council)	ECEIVE	
645 G Street			
Anchorage AK 99603	UU	MAY 1 6 1997	
	•	•	

name: address:

city/state/zip:

EXXON VALDEZ OIL-SPILL

Thank you for all you have done so far to protect fish and wildlife habitat from Prince William Sound to Kodiak-

We need your help again. Please buy and protect available fish and wildlife habitat on north Afognak Island. In particular, please protect the valuable red, silver, and pink salmon fisheries in the Pauls and Laura Lakes ecosystem. Thank you.

Sincerely

phone:

Exxon Valdez Oil Spill Trustee Council 645 G Street Anchorage AK 99603

Dear Trustee Council,

FXXON VALDEZ OIL SPILL

1 6 (997

TRUSTEE COUNCIL Thank you for all you have done so far to protect fish and wildlife habitat from Prince William Sound to Kodiak.

We need your help again. Please buy and protect available fish and wildlife habitat on north Afognak Island. In particular, please protect the valuable red, silver, and pink salmon fisheries in the Pauls and Laura Lakes ecosystem. Thank you.

Sincerely,

name: TM: connell address: 605-fishermn Bend (signature) city/state/zip: Ucn. en, AN 9865 phone:

Exxon Valdez Oil Spill Trustee Counci 645 G Street Anchorage AK 99603 MAY 1 6 1997

「こうかのないない」

Dear Trustee Council,

EXXON VALUEL OIL SPILL TAUSTEE COUNCIL

Thank you for all you have done so far to protect fish and wildlife habitat from Prince William Sound to Kodiak.

We need your help again? Please buy and protect available fish and wildlife habitat on north Afognak Island. In particular, please protect the valuable red, silver, and pink salmon fisheries in the Pauls and Laura Lakes ecosystem. Thank you.

Sincerely,

Exxon Valdez Oil Spill Trustee Council 645 G Street Anchorage AK 99603

name: KEN PuckET address: P.O. Dux 190416

city/state/zip: 20012K

の記録でいた

Dear Trustee Council,

EXXON VALDEZ OIL SPILL TRUSTEE COUNCIL

MAY 1

(signature)

phone: <u>+87 - 2+25</u>

Thank you for all you have done so far to protect fish and wildlife habitat from Prince William Sound to Kodiak.

Sincerely, name: D.W. Pierce address: 542 OLALLIE Uzer (signature) phone: 360 466015 city/state/zip: LaCoursey WA

Exxon Valdez Oil Spill Trustee Con 645 G Street Anchorage AK 99603	ouncil		EC	E	回る	
Anchorage AK 99603	, r	Unu	MÁY	1	6	(୧୧

. E

EXXON VALDEZ OIL SPILL TRUSTEE COUNCIL

Thank you for all you have done so far to protect fish and wildlife habitat from Prince William Sound to Kodiak.

We need your help again. Please buy and protect available fish and wildlife habitat on north Afognak Island. In particular, please protect the valuable red, silver, and pink salmon fisheries in the Pauls and Laura Lakes ecosystem. Thank you.

Sincerely,

Nove Prin name: DAVE RIDENOUN address: 830ALAKE LOVISE (signature) city/state/zip: KUOIAK AKS4/S phone: 487-1984

Exxon Valdez Oil Spill Trustee Council 645 G Street Anchorage AK 99603 Dear Trustee Council, EXXON VALDEZ OIL SPILL TRUSTEE COUNCIL

Thank you for all you have done so far to protect fish and wildlife habitat from Prince William Sound to Kodiak.

Sincerely, Sruce name: address: FO ((signature) 90 city/state/zip/ phone:

6 1997

Dear Trustee Council,

EXXON VALUEZ OIL SPILL

SPILL

THUSTEE COUNCIL

Thank you for all you have done so far to protect fish and wildlife habitat from Prince William Sound to Kodiak

We need your help again. Please buy and protect available fish and wildlife habitat on north Afognak Island. In particular, please protect the valuable red, silver, and pink salmon fisheries in the Pauls and Laura Lakes ecosystem. Thank you

Sincerely, name: address: Box 1691 (Signature) city/state/zip: Know - 486- 8370 . AK phone: 9/1 7 99610

Exxon Valdez Oil Spill Trustee Counci 645 G Street MAY Anchorage AK 99603

Dear Trustee Council,

Thank you for all you have done so far to protect fish and wildlife habitat from Prince William Sound to Kodiak.

Sincerely, name: (signature) address: M. city/state/zip phone: 4

Exxon Valdez Oil Spill Trustee Cound DECEIVE.

Dear Trustee Council,

name: 16

city/state/zip:

EXXON VALDEZ OIL SPILL

(signature)

Thank you for all you have done so far an Sister Ash and wildlife habitat from Prince William Sound to Kodiak.

We need your help again. Please buy and protect available fish and wildlife habitat on north Afognak Island. In particular, please protect the valuable red, silver, and pink salmon fisheries in the Pauls and Laura Lakes ecosystem. Thank you.

Sincerely,

phone:

486

LE(C)[E]|

Exxon Valdez Oil Spill Trustee Coune 645 G Street Anchorage AK 99603

Dear Trustee Council,

EXXON VALDEZ OIL SPILL TRUSTEE COUNCIL

MAY 1 6 1997

Thank you for all you have done so far to protect fish and wildlife habitat from Prince William Sound to Kodiak.

Sincerely, address 99615 phone: city/state/zip:

ECEIV Exxon Valdez Oil Spill Trustee Council 645 G Street Anchorage AK 99603 MAY 1 6 1997

Dear Trustee Council,

EXXON VALDEZ OIL SPILL TRUSTEE COUNCIL

Thank you for all you have done so far to protect fish and wildlife habitat from Prince William Sound to Kodiak.

We need your help again Please buy and protect available fish and wildlife habitat on north Afognak Island In particular, please protect the valuable red, silver, and pink salmon fisheries in the Pauls and Laura Lakes ecosystem. Thank you.

Sincerely,

name: SEVEN B LENTE COST stop 7 address: 1819 CARCH ST APT F3 city/state/zip: Forthe PK 99619 phone:

(signature)

Exxon Valdez Oil Spill Trustee Countin ECEIVED 645 G Street Anchorage AK 99603 NAY 1 6 1997

L. Selection and

EXXON VALDEZ OIL SPILL

Thank you for all you have done so far to protect fish and wildlife habitat from Prince William Sound to Kodiak.

Sincerely, (SRITMAN) name: / AN address: pr Boy 407 (signature) city/state/zip: [Coduct AK phone: 486 2865

Dear Trustee Council,


EXXON VALDEZ OIL SPILL TRUSTEE_COUNCIL

MAY 1 6 1997

TRUSTEE_COUNC Thank you for all you have done so far to protect fish and wildlife habitat from Prince William Sound to Kodiak

We need your help again. Please buy and protect available fish and wildlife habitat on north Afognak Island. In particular, please protect the valuable red, silver, and pink salmon fisheries in the Pauls and Laura Lakes ecosystem. Thank you.

Sincerely, (signature) addres city/state phone:



Dear Trustee Council,

EXXON VALDEZ OIL SPILL TRUSTEE COUNCIL

Thank you for all you have done so far to protect fish and wildlife habitat from Prince William Sound to Kodiak.

Sincerely, name: Jea address:

Dear Trustee Council,

Thank you for all you have done so far to protect fish and wildlife habitat from Prince William Sound to Kodiak.

We need your help again. Please buy and protect available fishand wildlife habitat on north Afognak Island. In particular, please protect the valuable red, silver, and pink salmon fisheries in the Pauls and Laura Lakes ecosystem. Thank you.

Sincerely,

name: <u>Phile FERRISSR</u> <u>Chilemen</u> address: <u>Box 331</u> city/state/zip: <u>Koduk AK</u> phone: <u>446-374</u> (signature)

Exxon Valdez Oil Spill Trustee Council

645 G Street

Anchorage AK 99603

Dear Trustee Council.

Thank you for all you have done a

Thank you for all you have done so far to protect fish and wildlife habitat from Prince William Sound to Kodiak.

Sincerely. IGARRY DAIL name: address: 200 W 34 FN Ave (signature) city/state/zip: And, A/299502 phone: 34 196782



Dear Trustee Council,

Thank you for all you have done so far to protect fish and wildlife habitat from Prince William Sound to Kodiak

We need your help again Please buy and protect available fish and wildlife habitat on north Afognak Island. In particular, please protect the valuable red, silver, and pink salmon fisheries in the Pauls and Laura Lakes ecosystem. Thank you.

Sincerely,

address: <u>ILOB TREEDT AUE</u> (signature) city/state/zip: <u>ILOD IAK, AK</u> phone

Exxon Valdez Oil Spill Trustee Council

645 G Street Anchorage AK 99603

Dear Trustee Council,

Thank you for all you have done so far to protect fish and wildlife habitat from Prince William Sound to Kodiak.

We need your help again. Please buy and protect available fish and wildlife habitat on north Afognak Island. In particular, please protect the valuable red, silver, and pink salmon fisheries in the Pauls and Laura Lakes ecosystem. Thank you.

Sincerely,

name: KEN UNALNE address: 1720 M TI boy (signature) city/state/zip: KODIAK MK phone: URL Z32

Exxon Valdez Oil Spill Trustee Council 645 G Street Anchorage AK 99603

Dear Trustee Council,

Thank you for all you have done so far to protect fish and wildlife habitat from Prince William Sound to Kodiak

We need your help again Please buy and protect available fish and wildlife habitat on north Afognak Island. In particular, please protect the valuable red, silver, and pink salmon fisheries in the Pauls and Laura Lakes ecosystem. Thank you.

Sincerely,

name: <u>Micheel & Cuillen</u> address: <u>130-E South Nizesta</u> (signature) city/state/zip: <u>Koliak-, & K 996/S</u> phone: <u>497-2538</u>

Exxon Valdez Oil Spill Trustee Council 645 G Street Anchorage AK-99603

Dear Trustee Council,

Thank you for all you have done so far to protect fish and wildlife habitat from Prince William Sound to Kodiak.

Sincerely, name: *l* 112 address:* (signature phone: 486 city/state/zip: Kodiak AK

645 G Street

Anchorage AK 99603

Dear Trustee Council,

Thank you for all you have done so far to protect fish and wildlife habitat from Prince William Sound to Kodiak

We need your help again Please buy and protect available fish and wildlife habitat on north Afognak Island. In particular, please protect the valuable red, silver, and pink salmon fisheries in the Pauls and Laura Lakes ecosystem. Thank you.

KOVIAF AF phone:

Sincerely

(signature)

Exxon Valdez Oil Spill Trustee Council 645 G Street Anchorage AK 99603

Dear Trustee Council,

name:

address: PO

citv/state/zip:

Thank you for all you have done so far to protect fish and wildlife habitat from Prince William Sound to Kodiak.

We need your help again. Please buy and protect available fish and wildlife habitat on north Afognak Island. In particular, please protect the valuable red, silver, and pink salmon fisheries in the Pauls and Laura Lakes ecosystem. Thank you.

Sincerely,

name: (signature) address: Bo phone: city/state/zip: Ko dr'u

 \bigcirc

Dear Trustee Council,

- Thank you for all you have done so far to protect fish and wildlife habitat from Prince William Sound to Kodiak

We need your help again Please buy and protect available fish and wildlife habitat on north Afognak Island. In particular, please protect the valuable red, silver, and pink salmon fisheries in the Pauls and Laura Lakes ecosystem. Thank you.

city/state/zip. Kodiak; AR 99615 phone. 486-21732

Sincerely,

Dan DBy

(signature)

Exxon Valdez Oil Spill Trustee Council 645 G Street Anchorage AK 99603

name Lay, O. Byris

address: 1615 Sim ED no F

Dear Trustee Council,

Thank you for all you have done so far to protect fish and wildlife habitat from Prince William Sound to Kodiak.

Sincerely, name: Komoni address: Box892 (signature) city/state/zip: KodikK phone:

645 G Street

Anchorage AK 99603

Dear Trustee Council.

 Thank you for all you have done so far to protect fish and wildlife habitat from Prince William Sound to Kodiak.

We need your help again Please buy and protect available fish and wildlife habitat on north Afognak Island. In particular, please protect the valuable red, silver, and pink salmon fisheries in the Pauls and Laura Lakes ecosystem. Thank you

Sincerely,

name: Susan J. Byers Susan J. Byers address: <u>165 SmeunoF</u> (signature) city/state/zip. <u>Rod. ar, 19K</u> phone: <u>486-473</u>

Exxon Valdez Oil Spill Trustee Council

645 G Street Anchorage AK 99603

Dear Trustee Council,

Thank you for all you have done so far to protect fish and wildlife habitat from Prince William Sound to Kodiak.

Sincerely, name: (signature) address: 907 487 - 9 phone: city/state/zip:

Dear Trustee Council,

Thank you for all you have done so far to protect fish and wildlife habitat from Prince William Sound to Kodiak.

city/state/zip: KOD IAK AK phone 487-4577

We need your help again. Please buy and protect available fish and wildlife habitat on north Afognak Island. In particular, please protect the valuable red, silver, and pink salmon fisheries in the Pauls and Laura Lakes ecosystem. Thank you

Sincerely,

(signature)

Exxon Valdez Oil Spill Trustee Council 645 G Street Anchorage AK 99603

name: JON BRODME address: 737 A. SALVESKA

Dear Trustee Council,

Thank you for all you have done so far to protect fish and wildlife habitat from Prince William Sound to Kodiak.

Sincerely, WElir name: (signature) address: Po P ~ 19 K 9961phone: city/state/zip:

Dear Trustee Council,

 Thank you for all you have done so far to protect fish and wildlife habitat from Prince William Sound to Kodiak

We need your help again Please buy and protect available fish and wildlife habitat on north Afognak Island. In particular, please protect the valuable red, silver, and pink salmon fisheries in the Pauls and Laura Lakes ecosystem. Thank you.

Sincerely, SON SILIA NARLES name: 30% 200 address: (signature) phone: (907) 486 city/state/zip:

Exxon Valdez Oil Spill Trustee Council 645 G Street Anchorage AK 99603 Dear Trustee Council,

Ξ.

Thank you for all you have done so far to protect fish and wildlife habitat from Prince William Sound to Kodiak.

Sincerely, name: MIK address: phone: 486-508 city/state/zip:

Dear Trustee Council,

 Thank you for all you have done so far to protect fish and wildlife habitat from Prince William Sound to Kodiak.

We need your help again. Please buy and protect available fish and wildlife habitat on north Afognak Island. In particular, please protect the valuable red, silver, and pink salmon fisheries in the Pauls and Laura Lakes ecosystem. Thank you.

Sincerely

name: DAN URSAN Dan WMM address: <u>PO Sox 359</u> city/state/zip: <u>COAULC</u> phone: <u>786 - 1840</u>

Exxon Valdez Oil Spill Trustee Council 645 G Street Anchorage AK 99603

Dear Trustee Council,

Thank you for all you have done so far to protect fish and wildlife habitat from Prince William Sound to Kodiak.

Sincerely,

name: address phone: city/state/zip:

- Dear Trustee Council,

Thank you for all you have done so far to protect fish and wildlife habitat from Prince William Sound to Kodiak

We need your help again Rlease buy and protect available fish and wildlife habitat on north Afognak Island. In particular, please protect the valuable red, silver, and pink salmon fisheries in the Pauls and Laura Lakes ecosystem. Thank you

Sincerely,

name: <u>Welsee</u> <u>S</u> Ersey <u>Miles</u> <u>S</u> address: <u>Box 3/14</u> (signature) city/state/zip: <u>Kelsek H</u> phone: <u>486-2524</u>

645 G Street Anchorage AK-99603

Exxon Valdez Oil Spill Trustee Council-

Dear Trustee Council,

Thank you for all you have done so far to protect fish and wildlife habitat from Prince William Sound to Kodiak.

Sincerely, name: address: (signature) 407 city/state/zip: phone: orlin



Dear Trustee Council,

 Thank you for all you have done so far to protect fish and wildlife habitat from Prince William Sound to Kodiak.

We need your help again Please buy and protect available fish and wildlife habitat on north Afognak Island. In particular, please protect the valuable red, silver, and pink salmon fisheries in the Pauls and Laura Lakes ecosystem. Thank you

Sincerely,

name: RGET COTTIER RAJER Corriere address: 365 COPE ST city/state/zip: Kodia KAK phone: 486-9416

Exxon Valdez Oil Spill Trustee Council

645 G Street
 Anchorage AK 99603

Dear Trustee Council,

Thank you for all you have done so far to protect fish and wildlife habitat from Prince William Sound to Kodiak.

Sincerely, name: LAKE LOUISE : (signature) address: RZ7R 487-2165 city/state/zip: 160 DIAK, AK 99615 phone:

Dear Trustee Council,

Thank you for all you have done so far to protect fish and wildlife habitat from Prince William Sound to Kodiak.

We need your help again. Please buy and protect available fish and wildlife habitat on north Afognak-Island. In particular, please protect the valuable red, silver, and pink salmon fisheries in the Pauls and Laura Lakes ecosystem. Thank you

Sincerely,

name: <u>STEVEN MCDY6</u> address: <u>601 A POLACIS AVE.</u> (signature) city/state/zip: <u>4001AVE, AVE.</u> (901)487 - 33.28

Exxon Valdez Oil Spill Trustee Council 645 G Street Anchorage AK 99603

Dear Trustee Council,

Thank you for all you have done so far to protect fish and wildlife habitat from Prince William Sound to Kodiak.

Sincerely,

name: Rusina address: XJJR LAVE DUNE DR. (signature) city/state/zip: KODIAK AK 9965 phone: 207-487

Dear Trustee Council,

Thank you for all you have done so far to protect fish and wildlife habitat from Prince William Sound to Kodiak.

We need your help again. Please buy and protect available fish and wildlife habitat on north Afognak Island. In particular, please protect the valuable red, silver, and pink salmon fisheries in the Pauls and Laura Lakes ecosystem. Thank you

Sincerely, name: Daval, Little address: <u>Po 3 x Kinlo</u> city/state/zip:<u>Kodiac AX</u> phone: <u>More</u>

Exxon Valdez Oil Spill Trustee Council.

-645 G Street Anchorage AK 99603

Dear Trustee Council,

Thank you for all you have done so far to protect fish and wildlife habitat from Prince William Sound to Kodiak.

Sincerely, name: address: 4 (signature) city/state/zip: \4 phone: 4 86-24

Exxon Valdez Oil Spill Trustee Council 645 G Street

Dear Trustee Council,

Anchorage AK 99603-

Thank you for all you have done so far to protect fish and wildlife habitat from Prince William Sound to Kodiak

We need your help again. Please buy and protect available fish and wildlife habitat on north Afognak Island. In particular, please protect the valuable red, silver, and pink salmon fisheries in the Pauls and Laura Lakes ecosystem. Thank you.

Sincerely name: 1)A address: P_{i} nature' city/state/zip: K phone

Exxon Valdez Oil Spill Trustee Council

645 G Street

Anchorage AK 99603

Dear-Trustee Council,

Thank you for all you have done so far to protect fish and wildlife habitat from Prince William Sound to Kodiak.

Sincerely, 1. ONSALIO name PETE (signature) Rd address: 1620 mission phone: 90? 486 city/state/zip: 100141 AK 99615

Dear Trustee Council,

-Thank you for all you have done so far to protect fish and wildlife habitat from Prince William Sound to Kodiak.

We need your help again. Please buy and protect available fish and wildlife habitat on north Afognak Island. In particular, please protect the valuable red, silver, and pink salmon fisheries in the Pauls and Laura Lakes ecosystem. Thank you:

Sincerely,

name: address 1020 1 city/state/zip Kodrak AK 945 phone 907 486-

Exxon Valdez Oil Spill Trustee Council - 645 G Street Anchorage AK 99603

Dear Trustee Council,

Thank you for all you have done so far to protect fish and wildlife habitat from Prince William Sound to Kodiak.

name: 🖌 address: phone:

Sincerely (signature)



645 G Street Anchorage AK 99603

Dear Trustee Council,

Thank you for all you have done so far to protect fish and wildlife habitat from Prince William Sound to Kodiak.

We need your help again. Please buy and protect available fish and wildlife habitat on north Afognak Island. In particular, please protect the valuable red, silver, and pink salmon fisheries in the Pauls and Laura Lakes ecosystem. Thank you.

Sincerely,

name PAMELA MELIN Janulov address: <u>POB 3952-</u>(s city/state/zip LODILY, AV_ 494 sphone: 487-1965

Exxon Valdez Oil Spill Trustee Council 645 G Street Anchorage AK 99603

Dear Trustee Council,

Thank you for all you have done so far to protect fish and wildlife habitat from Prince William Sound to Kodiak.

Sincerely, name: 7 address: (signature 940 phone: city/state/zip:

Dear Trustee Council,

Thank you for all you have done so far to protect fish and wildlife habitat from Prince William Sound to Kodiak.

We need your help again. Please buy and protect available fish and wildlife habitat on north Afognak Island. In particular, please protect the valuable red, silver, and pink salmon fisheries in the Pauls and Laura Lakes ecosystem. Thank you.

Sincerely,

name: Richard Unruh Inchard Unuh address: <u>914</u> Thorstein city/state/zip Kochak AK. 99615 phone: <u>486-3514</u>

Exxon Valdez Oil Spill Trustee Council 645 G Street Anchorage AK 99603

Dear Trustee Council,

Thank you for all you have done so far to protect fish and wildlife habitat from Prince William Sound to Kodiak.

Sincerely, Williams name: Dovia address: <u>9034 cliffside Rdy Hp</u>tA (signature) city/state/zip: Kodiak, AK 99615 phone: <u>486-6284</u>

Dear Trustee Council,

Thank you for all you have done so far to protect fish and wildlife habitat from Prince William Sound to Kodiak

We need your help again. Please buy and protect available fish and wildlife habitat on north Afognak Island. In particular, please protect the valuable red, silver, and pink salmon fisheries in the Pauls and Laura Lakes ecosystem. Thank you.

name: <u>Meri Holden</u> address: <u>Box 2225</u> city/state/zip: <u>Koduce(eAK</u> phone: <u>486-4305</u>

Exxon Valdez Oil Spill Trustee Council 645 G Street Anchorage AK 99603

Dear Trustee Council,

Thank you for all you have done so far to protect fish and wildlife habitat from Prince William Sound to Kodiak.

Sincerely 601 name: Gerald R. Brookman address:715 Muir Avenue (signature) city/state/zip:Kenai, Alaska 99611 phone: 907-283-9329 FAX 907-283-7180



Dear Trustee Council,

Thank you for all you have done so far to protect fish and wildlife habitat from Prince William Sound to Kodiak.

We need your help again. Please buy and protect available fish and wildlife habitat on north Afognak Island In particular, please protect the valuable red, silver, and pink salmon fisheries in the Pauls and Laura Lakes ecosystem. Thank you

Sincerely,

name Laurisethiddon address 1116 Bar (signature) city/state/zip/lodcal phone: 6-8(30)

Exxon Valdez Oil Spill Trustee Council

645 G Street Anchorage AK 99603

Dear Trustee Council,

Thank you for all you have done so far to protect fish and wildlife habitat from Prince William Sound to Kodiak.

Sincerely, nnes name address: phone: city/state/zip:

645 G Street

Anchorage AK 99603

Dear Trustee Council,...

Thank you for all you have done so far to protect fish and wildlife habitat from Prince William Sound to Kodiak.

address: <u>P.9. Bex 862.6</u> (signatu city/state/zip: <u>9.2675</u> phone: <u>486-455</u>

We need your help again. Please buy and protect available fish and wildlife habitat on north Afognak Island. In particular, please protect the valuable red, silver, and pink salmon fisheries in the Pauls and Laura Lakes ecosystem. Thank you.

Sincerely

(signature)

Exxon Valdez Oil Spill Trustee Council 645 G Street . Anchorage AK 99603

name: I and Rushill

Dear Trustee Council,

Thank you for all you have done so far to protect fish and wildlife habitat from Prince William Sound to Kodiak.,

Sincerely, Name: DEAN PATTON address: 822 BLATE LUNESS (signature) city/state/zip: 10DTAK 95/15phone: 487-271



Exxon Valdez Oil Spill Trustee Council 645 G Street

Anchorage AK 99603

Dear Trustee Council,

Thank you for all you have done so far to protect fish and wildlife habitat from Prince William Sound to Kodiak.

We need your help again. Please buy and protect available fish and wildlife habitat on north Afognak Island. In particular, please protect the valuable red, silver, and pink salmon fisheries in the Pauls and Laura Lakes ecosystem. Thank you

Sincerely,

AK 9% phone: (90)486-1456 name: / Box 1633 address: city/state/zip: KODIAK

Exxon Valdez Oil Spill Trustee Council 645 G Street Anchorage AK 99603

Dear Trustee Council,

Thank you for all you have done so far to protect fish and wildlife habitat from Prince William Sound to Kodiak.

Sincerely, name: KODIAK SEINER'S ASSOC. min address: Box 2399 (signature) city/state/zip: KOD 1A/K phone: 4864686

Dear Trustee Council,

Thank you for all you have done so far to protect fish and wildlife habitat from Prince William Sound to Kodiak.

We need your help again Please buy and protect available fish and wildlife habitat on north Afognak Island. In particular, please protect the valuable red, silver, and pink salmon fisheries in the Pauls and Laura Lakes ecosystem. Thank you

Sincerely. name: hol address: 26 Box 2885 (signature) 486 city/state/zip Kolin 16 AK 996 phone: 90

Exxon Valdez Oil Spill Trustee Council 645 G Street Anchorage AK 99603

Dear Trustee Council,

Thank you for all you have done so far to protect fish and wildlife habitat from Prince William Sound to Kodiak.

Sincerel name address: phone: city/state/zip:

645 G Street Anchorage AK 99603

Dear Trustee Council,

Thank you for all you have done so far to protect fish and wildlife habitat from Prince William Sound to Kodiak

We need your help again. Please buy and protect available fish and wildlife habitat on north Afognak Island. In particular, please protect the valuable red, silver, and pink salmon fisheries in the Pauls and Laura Lakes ecosystem. Thank you.

Sincerely,

WhoR Jucas name: John R. Lucas address: <u>P. O. Box 5630</u> city/state/zip: <u>Chiniak, AK 97275</u>phone: <u>907-496-6129</u>

Exxon Valdez Oil Spill Trustee Council 645 G Street Anchorage AK 99603

Dear Trustee Council,

Thank you for all you have done so far to protect fish and wildlife habitat from Prince William Sound to Kodiak.

Sincerely, name: MAN VOSSLER address: P.O. Box 190415 (signature) city/state/zip:100 & ale Au phone: 48 7-2445

Dear Trustee Council,

Thank you for all you have done so far to protect fish and wildlife habitat from Prince William Sound to Kodiak

We need your help again. Please buy and protect available fish and wildlife habitat on north Afognak Island. In particular, please protect the valuable red, silver, and pink salmon fisheries in the Pauls and Laura Lakes ecosystem. Thank you:

Sincerely,

signature)

name: KEVIN MECARTHY address: 48 ALBATROSS city/state/zip:1001RK 9465 phone

Exxon Valdez Oil Spill Trustee Council 645 G Street

Anchorage AK 99603

Dear Trustee Council,

Thank you for all you have done so far to protect fish and wildlife habitat from Prince William Sound to Kodiak.

Sincerely, c Cartley (atherine MC(name: address: P.O. Box (signature) 99615 phone: (907) 486city/state/zip: Kodiak

Dear Trustee Council,

Thank you for all you have done so far to protect fish and wildlife habitat from Prince William Sound to Kodiak.

We need your help again. Please buy and protect available fish and wildlife habitat on north Afognak Island. In particular, please protect the valuable red, silver, and pink salmon fisheries in the Pauls and Laura Lakes ecosystem. Thank you.

name: JEnni address: 21,28 (signature) city/state/zip: Anchon

Sincerely,

Exxôn Valdez Oil Spill Trustee Council 645 G Street Anchorage AK 99603

Dear Trustee Council,

Thank you for all you have done so far to protect fish and wildlife habitat from Prince William Sound to Kodiak.

Sincerely, name: address: 9765 phone: 496 city/state/zip: Korlig

645 G Street

Anchorage AK 99603

Dear Trustee Council,

Thank you for all you have done so far to protect fish and wildlife habitat from Prince William Sound to Kodiak.

We need your help again Please buy and protect available fish and wildlife habitat on north Afognak Island. In particular, please protect the valuable red, silver, and pink salmon fisheries in the Pauls and Laura Lakes ecosystem. Thank you

Sincerely,

name: Down William Dratter William address: Poscillo 888 city/state/zip: Dratorace Ac phone: 907 349-3064

Exxon Valdez Oil Spill Trustee Council

645 G Street

4

Anchorage AK 99603

Dear Trustee Council,

Thank you for all you have done so far to protect fish and wildlife habitat from Prince William Sound to Kodiak.

Singerely, name: signature) address: 996 (phone: 907 QG city/state/zip:

Exxon Valdez Oil Spill Trustee Council 645 G Street Anchorage AK 99603 Dear Trustee Council,

Thank you for all you have done so far to protect fish and wildlife habitat from Prince William Sound to Kodiak.

We need your help again "Please buy and protect available fish and wildlife habitat on north Afognak Island. In particular, please protect the valuable red, silver, and pink salmon fisheries in the Pauls and Laura Lakes ecosystem. Thank you

Sincerely, *

name: Mik Ere Jang (ich (signature) address: 1620 mischer K phone: 986 6 5 94 city/state/zip: K odia K

Exxon Valdez Oil Spill Trustee Council 645 G Street Anchorage AK 99603

Dear Trustee Council,

Thank you for all you have done so far to protect fish and wildlife habitat from Prince William Sound to Kodiak.

We need your help again. Please buy and protect available fish and wildlife habitat on north Afognak Island. In particular, please protect the valuable red, silver, and pink salmon fisheries in the Pauls and Laura Lakes ecosystem. Thank you.

Sincerely,

Claire Complead name: <u>Claire Armistead</u> address: <u>Po Box 929</u> (signature) city/state/zip: Kodiak AK 99615 phone:

645 G Street

Anchorage AK 99603-

Dear Trustee Council,

Thank you for all you have done so far to protect fish and wildlife habitat from Prince William Sound to Kodiak.

We need your help again a Please buy and protect available fish and wildlife habitat on north Afognak Island. In particular, please protect the valuable red, silver, and pink salmon fisheries in the Pauls and Laura Lakes ecosystem. Thank you

Sincerely, >

Sellty WAKEFuld name: 6070 address: Box (signature) city/state/zip: 10 A (CAC phone: 187-27

Exxon Valdez Oil Spill Trustee Council 645 G Street Anchorage AK 99603

Dear Trustee Council,

Thank you for all you have done so far to protect fish and wildlife habitat from Prince William Sound to Kodiak.

Sincerely, name: Corinne Estelle address: BOX 3271 signature) phone: city/state/zip: 1Codeak



Dear Trustee Council,

name: KATE WYNING

address: PO Box 3680

city/state/zip: Kodic+, AK-

Thank you for all you have done so far to protect fish and wildlife habitat from Prince William Sound to Kodiak.

and the second second

We need your help again. Please buy and protect available fish and wildlife habitat on north Afognak Island. In particular, please protect the valuable red, silver, and pink salmon fisheries in the Pauls and Laura Lakes ecosystem. Thank you.

Sincerely,

phone: 466 - 5972

ignature)

Exxôn Valdez Oil Spill Trustee Council 645 G Street Anchorage AK 99603

Dear Trustee Council,

Thank you for all you have done so far to protect fish and wildlife habitat from Prince William Sound to Kodiak.


We need your help again. Please buy and protect available fish and wildlife habitat on north Afognak Island. In particular, please protect the valuable red, silver, and pink salmon fisheries in the Pauls and Laura Lakes ecosystem. Thank you.

Sincerely,

name: Mary Forbes address: 418 Mill Bry Ed man 9 city/state/zip: Koduale AT phone: 484 - 24



akaning menther of Stellin mentice for ALC SHOE And the second states Deale Insuite Course a with more as a subgrate of 10 stranger for the TRANS & MARY DESCRIPTION WITH SO SOUTH AND A SOUTH We account the best of the second second states and the and the ball of the second state of the second environments because the test allows one print manner to overlap in the Paulo and the same to the second from the second



Fairs Thank you for all you have seen to have be to the reputch and the

We need your help again uticate buy and protect available fish and wildlife habitation north Afogrand di and ein turbenes in the Paula protect the valuable red fulver, and provide the fulberers in the Paula and latera Lakes ecosystem of bank out of the second s

name Dunam Tarres address P.O. Bure 903 and St. (segnature) and city state on Con N Con State 500 - 373 for



Massach IS all I makes S. Castron hear of runtee Counc and a borning to be hou for all 500 CALL NO TO BE WIN HA SHERING REAL REAL WILL We made any here we are the second statements and the state ter die velerichterret aftres bestäht gehäuse nationen be The state of the s Same

Dear Trustee Council,

Thank you for all you have done so far to protect fish and wildlife habitat from Prince William Sound to Kodiak

Sincerely name <u>BIII Sharter</u> address: <u>8450 Suasson</u> city/state/zip: <u>Anch Hkerisk</u> phone <u>348 0400</u> (signature)

Remark Store CB Settl Tennes a Persona Anthonya (ny 2200) Dear Truttee Gourcal Decknop for three two second or second fillents
 Mill Holm Strain Read Draws With a Second for a law Arris estatus va servica da estatus e arreadade entre la estatus estatus estatus estatus estatus estatus estatu Arreada estatus rectors the other bills per three, and such reliance industrian the Prints Solution a stress or development of the stress of the Sub-criticity ne sale do l'és Exxon Valdez Gil Spill I rustee Co 645 G Street Anchorage ANSPHOA Dear Trustee Councils wildlife habitation Prince William Sound to Keenik We need your help a sain all case buy and protect available fish and wildlife habitat on north Afornak filanding earth, that spicate protect the valuable red Sulver cand park falms. Withere's an the Pauls and Laura Lakes ecosythe to the last name SENTO SELADORY address IDUAR FOREIMUNOBU city/state/zip-KodiaL=AK



Dear Trustee Council

Thank you for all you have done so far to protect fish and wildlife habitat from Prince William Sound to Kodiak.

We need your help again Please buy and protect available fish and wildlife habitat on north Afognak Island. In particular, please protect the valuable red, silver, and pink salmon fisheries in the Pauls and Laura Lakes ecosystem. Thank you.

Sincerely name: LARRE LeDou address: Box 104-(signature) city/state/zip: Kopsth Ak phone -486- 496C

Exxon Valdez Oil Spill Trustee Council 645 G Street Anchorage AK 99603

Dear Trustee Council,

Thank you for all you have done so far to protect fish and wildlife habitat from Prince William Sound to Kodiak.

We need your help again. Please buy and protect available fish and wildlife habitat on north Afognak Island. In particular, please protect the valuable red, silver, and pink salmon fisheries in the Pauls and Laura Lakes ecosystem. Thank you.

Sincerely,

name: Kristi Langenbacher Knisti Zangenbacher address: P.O. Box 195697 (signature) address: P.O. Box 195697 city/state/zip: Kodiak, AK99619 phone: 907-486-044-

Dear Trustee Council,

Thank you for all you have done so far to protect fish and wildlife habitat from Prince William Sound to Kodiak.

We need your help again. Please buy and protect available fish and wildlife habitat on north Afognak Island. In particular, please protect the valuable red, silver, and pink salmon fisheries in the Pauls and Laura Lakes ecosystem. Thank you.

Sincerely,

name: CATHERINE R FAGAN / the R. Jun address: 300 B POLARIS AC (signature) city/state/zip: KUDIA/C AK99615 phone: (90.7)487-2593

Exxon Valdez Oil Spill Trustee Council 645 G Street Anchorage AK 99603

Dear Trustee Council,

Thank you for all you have done so far to protect fish and wildlife habitat from Prince William Sound to Kodiak.

Sincerely, name: DON NORTON address: Box 3282 (signature) city/state/zip: KODIAK AK. 996/5phone: 486-366/



Dear Trustee Council,

Thank you for all you have done so far to protect fish and wildlife habitat from Prince William Sound to Kodiak.

We need your help again Please buy and protect available fish and wildlife habitat on north Afognak Island. In particular, please protect the valuable red, silver, and pink salmon fisheries in the Pauls and Laura Lakes ecosystem. Thank you

Sincerely. UCF HACTLER name: (signature) address: city/state/zip: KOP/ phone

Exxon Valdez Oil Spill Trustee Council 645 G Street Anchorage AK 99603

Dear Trustee Council,

Thank you for all you have done so far to protect fish and wildlife habitat from Prince William Sound to Kodiak.

Sincerely,

name: MICHAEZ J. FAG address: 300 B. Pocneis Ave. (ignature) city/state/zip: KOQAK, AK 99615 phone: 487-2593



Exxon Valdez Oil Spill Trustee Council 645 G Street

Anchorage AK 99603

Dear Trustee Council,

Thank you for all you have done so far to protect fish and wildlife habitat from Prince William Sound to Kodiak.

We need your help again (Please buy and protect available fish and wildlife habitat on north Afognak Island. In particular, please protect the valuable red, silver, and pink salmon fisheries in the Pauls and Laura Lakes ecosystem. Thank you.

Sincerely, name (signature) address 1168 city/state/zip: phone: 487 480

Exxon Valdez Oil Spill Trustee Council 645 G Street Anchorage AK 99603

Dear Trustee Council,

Thank you for all you have done so far to protect fish and wildlife habitat from Prince William Sound to Kodiak.

Sincerely, name: (signature) address: I phone: 4 city/state/zip:

Dear Trustee Council,

Thank you for all you have done so far to protect fish and wildlife habitat from Prince William Sound to Kodiak

We need your help again. Please buy and protect available fish and wildlife habitat on north Afognak Island. In particular, please protect the valuable red, silver, and pink salmon fisheries in the Pauls and Laura Lakes ecosystem. Thank-you

Sincerely, name: Kow KIEMSA address: POBGx 711 (signature) city/state/zip: KODIAK 77615 phone 486-3577

Exxon Valdez Oil Spill Trustee Council 645 G Street Anchorage AK 99603

Dear Trustee Council,

Thank you for all you have done so far to protect fish and wildlife habitat from Prince William Sound to Kodiak.

Sincerely, name: Mike h: 1/c h address: 107 himitz city/state/zip: AK Kodrak phone michnel C.h.le (signature) phone:

Dear Trustee Council,

· 12 1

Thank you for all you have done so far to protect fish and wildlife habitat from Prince William Sound to Kodiak.

We need your help again Please buy and protect available fish and wildlife habitat on north Afognak Island. In particular, please protect the valuable red, silver, and pink salmon fisheries in the Pauls and Laura Lakes ecosystem. Thank you.

Sincerely, name: La address: POB (signature) 9074874 city/state/zip: phone:

Exxon Valdez Oil Spill Trustee Council 645 G Street Anchorage AK 99603

Dear Trustee Council,

Thank you for all you have done so far to protect fish and wildlife habitat from Prince William Sound to Kodiak.

Sincerely, name: ⁵ address: (signature) city/state/zip: k phone: 907-486-3577

Dear Trustee Council,

Thank you for all you have done so far to protect fish and wildlife habitat from Prince William Sound to Kodiak

We need your help again, Please buy and protect available fish and wildlife habitat on north Afognak Island. In particular, please protect the valuable red, silver, and pink salmon fisheries in the Pauls and Laura Lakes ecosystem. Thank you.

Sincerely,

name: address: 3601 K Asoberry Anchorage Ik phone: 243 -0671 city/state/zip:

Exxon Valdez Oil Spill Trustee Council 645 G Street Anchorage AK 99603

Dear Trustee Council,

Thank you for all you have done so far to protect fish and wildlife habitat from Prince William Sound to Kodiak.

Sincerely, name: (signature) address. phone: 90 city/state/zip:

Dear Trustee Council,

3.

Thank you for all you have done so far to protect fish and wildlife habitat from Prince William Sound to Kodiak.

We need your help again. Please buy and protect available fish and wildlife habitat on north Afognak Island. In particular, please protect the valuable red, silver, and pink salmon fisheries in the Pauls and Laura Lakes ecosystem. Thank you.

Sincerely,

name address: (signature) city/state/zip: 15 phone

Exxon Valdez Oil Spill Trustee Council 645 G Street Anchorage AK 99603

Dear Trustee Council,

Thank you for all you have done so far to protect fish and wildlife habitat from Prince William Sound to Kodiak.

Sincerely, name: Hunne (signature) address: PO R phone: 4 city/state/zip: Kociuk A



Dear Trustee Council;

-Thank you for all you have done so far to protect fish and wildlife habitat from Prince William Sound to Kodiak.

We need your help again. Please buy and protect available fish and wildlife habitat on north Afognak Island. In particular, please protect the valuable red, silver, and pink salmon fisheries in the Pauls and Laura Lakes ecosystem. Thank you.

Sincerely,

name address: (signature) 996/5phone: 907-486 city/state/zip:

Exxon Valdez Oil Spill Trustee Council 645 G Street Anchorage AK 99603

Dear Trustee Council,

Thank you for all you have done so far to protect fish and wildlife habitat from Prince William Sound to Kodiak.

Sincerely, name address: X.G. 3 city/state/zip: Kodial(phone

CONTRACTOR OF THE OWNER OF THE

645 G Street

Anchorage AK 99603

Dear Trustee Council,

Thank you for all you have done so far to protect fish and wildlife habitat from Prince William Sound to Kodiak.

We need your help again. Please buy and protect available fish and wildlife habitat on north Afognak Island. In particular, please protect the valuable red, silver, and pink salmon fisheries in the Pauls and Laura Lakes ecosystem. Thank you.

Sincerely,³ name: Iracit signature address? A Rex + city/state/zip: phone: 4/46. 4350

Exxon Valdez Oil Spill Trustee Council 645 G Street Anchorage AK 99603

Dear Trustee Council,

Thank you for all you have done so far to protect fish and wildlife habitat from Prince William Sound to Kodiak.

Sincerely,) avid (name: [address: P.O. BOX city/state/zip: KODIAK_AK_9961Sphone: 907-486-6131



Dear Trustee Council,

Thank you for all you have done so far to protect fish and wildlife habitat from Prince William Sound to Kodiak.

We need your help again. Please buy and protect available fish and wildlife habitat on north Afognak Island. In particular, please protect the valuable red, silver, and pink salmon fisheries in the Pauls and Laura Lakes ecosystem. Thank you.

Sincerely, name: JOHN ACOMEDUC address: Bag LAKE LOUISE (signature) phone: ((47) 487-465) city/state/zip: 100010K AK

Exxon Valdez Oil Spill Trustee Council 645 G Street Anchorage AK 99603

Dear Trustee Council,

Thank you for all you have done so far to protect fish and wildlife habitat from Prince William Sound to Kodiak.

Sincerely, name: ELIZA address: Po signature) city/state/zip: KONA phone:

Dear Trustee Council,

Thank you for all you have done so far to protect fish and wildlife habitat from Prince William Sound to Kodiak.

We need your help again. Please buy and protect available fish and wildlife habitat on north Afognak Island. In particular, please protect the valuable red, silver, and pink salmon fisheries in the Pauls and Laura Lakes ecosystem. Thank you.

Sincerely, name: ORRAINE EHMGEIS address: 21 ALBATROSS AUE signature city/state/zip: KODIAK, AK 996/S phone: 907-48

Exxon Valdez Oil Spill Trustee Council 645 G Street Anchorage AK 99603

Dear Trustee Council,

ġ.,

Thank you for all you have done so far to protect fish and wildlife habitat from Prince William Sound to Kodiak.

Sincerely, name: Jran signature) address: P.O. Boz 996/5 phone: 466-2483 city/state/zip:

Dear Trustee Council,

Thank you for all you have done so far to protect fish and wildlife habitat from Prince William Sound to Kodiak.

We need your help again. Please buy and protect available fish and wildlife habitat on north Afognak Island. In particular, please protect the valuable red, silver, and pink salmon fisheries in the Pauls and Laura Lakes ecosystem. Thank you.

Sincerely, name: address: 7430 An (signature) city/state/zip: Kodizk AK 99415 phone:

Exxon Valdez Oil Spill Trustee Council 645 G Street Anchorage AK 99603

Dear Trustee Council,

Thank you for all you have done so far to protect fish and wildlife habitat from Prince William Sound to Kodiak.

Sincerely, MARTY name: address: 403 Manne 1120 city/state/zip: KOdia phone:

Dear Trustee Council;

- Thank you for all you have done so far to protect fish and wildlife habitat from Prince William Sound to Kodiak.

We need your help again. Please buy and protect available fish and wildlife habitat on north Afognak Island In particular, please protect the valuable red, silver, and pink salmon fisheries in the Pauls and Laura Lakes ecosystem. Thank you.

Sincerely, name: JANI AUT (signature) address 67 8 city/state/zip: phone:

Exxon Valdez Oil Spill Trustee Council 645 G Street Anchorage AK 99603

Dear Trustee Council,

Thank you for all you have done so far to protect fish and wildlife habitat from Prince William Sound to Kodiak.

We need your help again. Please buy and protect available fish and wildlife habitat on north Afognak Island. In particular, please protect the valuable red, silver, and pink salmon fisheries in the Pauls and Laura Lakes ecosystem. Thank you.

Sincerely,

name: Pe address: ature) city/state/zip: Lodi phone: 486-AC 99615



Exxon Valdez Oil Spill Trustee Council 645 G Street

Anchorage AK 99603

Dear Trustee Council,

Thank you for all you have done so far to protect fish and wildlife habitat from Prince William Sound to Kodiak.

We need your help again. Please buy and protect available fish and wildlife habitat on north Afognak Island. In particular, please protect the valuable red, silver, and pink salmon fisheries in the Pauls and Laura Lakes ecosystem. Thank you

Sincerely

(signature)

name: Charlie Love Mahi, address: 3183 Moroska bay city/state/zip: kodlak phone.

Exxon Valdez Oil Spill Trustee Council 645 G Street Anchorage AK 99603

Dear Trustee Council,

Thank you for all you have done so far to protect fish and wildlife habitat from Prince William Sound to Kodiak.

Sincerely, name: Ku address: PC signature) 5.AK AK 9965 phone: 485-9412 city/state/zip:

645 G Street Anchorage AK 99603

Dear Trustee Council,

Thank you for all you have done so far to protect fish and wildlife habitat from Prince William Sound to Kodiak.

We need your help again. Please buy and protect available fish and wildlife habitat on north Afognak Island. In particular, please protect the valuable red, silver, and pink salmon fisheries in the Pauls and Laura Lakes ecosystem. Thank you.

Sincerely,

name: MICHAE nson address: 35 38 B HATCEOUN CT (signature) city/state/zip.KoomK, AL, 98615 phone: 907487 5286

Exxon Valdez Oil Spill Trustee Council 645 G Street Anchorage AK 99603

Dear Trustee Council,

1_

Thank you for all you have done so far to protect fish and wildlife habitat from Prince William Sound to Kodiak.

Sincerely, name: Jan Haao address: P.O. (signature) city/state/zip: Kodlak AK 996/Sphone: 486-2370

Exxon Valdez Oil Spill Trustee Council 645 G Street Anchorage AK 99603

Dear Trustee Council,

Thank you for all you have done so far to protect fish and wildlife habitat from Prince William Sound to Kodiak.

We need your help again. Please buy and protect available fish and wildlife habitat on north Afognak Island. In particular, please protect the valuable red, silver, and pink salmon fisheries in the Pauls and Laura Lakes ecosystem. Thank you.

Sincerely, Jeleres Chemerelle name: Nelores (haravalle address: P.O. Box 8 (signature) AX 996 Sphone: 486-4908 city/state/zip:

Exxon Valdez Oil Spill Trustee Council 645 G Street Anchorage AK 99603

Dear Trustee Council,

Thank you for all you have done so far to protect fish and wildlife habitat from Prince William Sound to Kodiak.

Sincerely. buglas Letal name: address: P. Box 2905 (signature) city/state/zip: Kodrak, AK 99615 phone (901) - 186-318

Dear Trustee Council,

Thank you for all you have done so far to protect fish and wildlife habitat from Prince William Sound to Kodiak.

We need your help again. Please buy and protect available fish and wildlife habitat on north Afognak Island. In particular, please protect the valuable red, silver, and pink salmon fisheries in the Pauls and Laura Lakes ecosystem. Thank you.

Sincerely, name: Gregory S. Pann address: CS signature phone: 907 487 city/state/zip: Kodis

Exxon Valdez Oil Spill Trustee Council 645 G Street Anchorage AK 99603

Dear Trustee Council,

1

Thank you for all you have done so far to protect fish and wildlife habitat from Prince William Sound to Kodiak.

Sincerely, Acewil' sistesu name:+1 (signature) address: (811 486-813 907 phone city/state/zip:

Exxon Valdez Oil Spill Trustee Council 645 G Street

Anchorage AK 99603

Dear Trustee Council,

Thank you for all you have done so far to protect fish and wildlife habitat from Prince William Sound to Kodiak.

We need your help again. Please buy and protect available fish and wildlife habitat on north Afognak Island. In particular, please protect the valuable red, silver, and pink salmon fisheries in the Pauls and Laura Lakes ecosystem. Thank you

Sincerely,

name: address 1315 Ismaileu (signature) city/state/zip Kod/A phone: 907 486 31

Exxon Valdez Oil Spill Trustee Council 645 G Street Anchorage AK 99603

Dear Trustee Council,

Thank you for all you have done so far to protect fish and wildlife habitat from Prince William Sound to Kodiak.

Sincerely, name: William PNickel address: 2716 Hillory La (signature) city/state/zip: 100 9014 1216 9461 (phone: 486 - 2851

Dear Trustee Council,

Thank you for all you have done so far to protect fish and wildlife habitat from Prince William Sound to Kodiak.

We need your help again Please buy and protect available fish and wildlife habitat on north Afognak Island. In particular, please protect the valuable red, silver, and pink salmon fisheries in the Pauls and Laura Lakes ecosystem. Thank you

Sincerely,

name: Mam Fiorentris War Fiorentrio address: <u>PO 1974</u> city/state/zip: Kod. 2 K AC phone: <u>486-8316</u>

Exxon Valdez Oil Spill Trustee Council 645 G Street Anchorage AK 99603

Dear Trustee Council,

ŧ

Thank you for all you have done so far to protect fish and wildlife habitat from Prince William Sound to Kodiak.

We need your help again. Please buy and protect available fish and wildlife habitat on north Afognak Island. In particular, please protect the valuable red, silver, and pink salmon fisheries in the Pauls and Laura Lakes ecosystem. Thank you.

Sincerely, overtino name: address: (signature) `UI16-8 phone: 90 city/state/zip:

Exxon Valdez Oil Spill Trustee Council 645 G Street

Anchorage AK 99603

Dear Trustee Council,

Thank you for all you have done so far to protect fish and wildlife habitat from Prince William Sound to Kodiak.

We need your help again. Please buy and protect available fish and wildlife habitat on north Afognak Island. In particular, please protect the valuable red, silver, and pink salmon fisheries in the Pauls and Laura Lakes ecosystem. Thank you

Sincerely,

name: Doug medle address: F71 (signatur city/state/zip. Ko Liak phone:

Exxon Valdez Oil Spill Trustee Council 645 G Street

Anchorage AK 99603

Dear Trustee Council,

Thank you for all you have done so far to protect fish and wildlife habitat from Prince William Sound to Kodiak.

Sincerely, name: CLIFF 1-000 (signature) address: 1250 17 city/state/zip: 907486 53 phone:



Exxon Valdez Oil Spill Trustee Council 645 G Street

Anchorage AK 99603

Dear-Trustee Council,

Thank you for all you have done so far to protect fish and wildlife habitat from Prince William Sound to Kodiak.

We need your help again. Please buy and protect available fish and wildlife habitat on north Afognak Island. In particular, please protect the valuable red, silver, and pink salmon fisheries in the Pauls and Laura Lakes ecosystem. Thank you.

Sincerely. name address: phone city/state/zip

Exxon Valdez Oil Spill Trustee Council 645 G Street Anchorage AK 99603

Dear Trustee Council,

1_

Thank you for all you have done so far to protect fish and wildlife habitat from Prince William Sound to Kodiak.

Sincerely, name: address: (signature) phone: 9 city/state/zip:

645 G Street

Anchorage AK 99603

Dear Trustee Council,

Thank you for all you have done so far to protect fish and wildlife habitat from Prince William Sound to Kodiak.

We need your help again. Please buy and protect available fish and wildlife habitat on north Afognak Island. In particular, please protect the valuable red, silver, and pink salmon fisheries in the Pauls and Laura Lakes ecosystem. Thank you.

Sincerely name: Darivshasprz address: 3704 AK 49503 phone 486-3064 city/state/zip: Anc

Exxon Valdez Oil Spill Trustee Council 645 G Street

Anchorage AK 99603

Dear Trustee Council,

Thank you for all you have done so far to protect fish and wildlife habitat from Prince William Sound to Kodiak.

Sincerely, James Johnson name: address: Box 945 (signature) city/state/zip: Kochade, ale 996 phone: 486-4437



Dear Trustee Council,

Thank you for all you have done so far to protect fish and wildlife habitat from Prince William Sound to Kodiak.

We need your help again. Please buy and protect available fish and wildlife habitat on north Afognak Island. In particular, please protect the valuable red, silver, and pink salmon fisheries in the Pauls and Laura Lakes ecosystem - Thank you.

Sincerely,

name: ALAN-KEVAN HORNE Dan & Van address: 2505 WATER GATE WAY (signature) city/state/zip: KENA1, AK 9961 phone: 907-283-

Exxon Valdez Oil Spill Trustee Council 645 G Street Anchorage AK 99603

Dear Trustee Council,

Thank you for all you have done so far to protect fish and wildlife habitat from Prince William Sound to Kodiak.

Sincerely, name: (signature) address city/sta phone



645 G Street Anchorage AK 99603

Dear Trustee Council,

name: Steve Amos

address: Po Box 3944

Thank you for all you have done so far to protect fish and wildlife habitat from Prince William Sound to Kodiak

city/state/zip: Kodiak AK 996/5 phone 486-5729

We need your help again Please buy and protect available fish and wildlife habitat on north Afognak Island. In particular, please protect the valuable red, silver, and pink salmon fisheries in the Pauls and Laura Lakes ecosystem. Thank you.

Sincerely,

2 Tene

(signature)

Exxon Valdez Oil Spill Trustee Council

645 G Street

Anchorage AK 99603

Dear Trustee Council,

Thank you for all you have done so far to protect fish and wildlife habitat from Prince William Sound to Kodiak.

Sincerely, name: Kathy address: Boy city/state/zip: 9945 phone: 907 456

Dear Trustee Council,

Thank you for all you have done so far to protect fish and wildlife habitat from Prince William Sound to Kodiak

We need your help again. Please buy and protect available fish and wildlife habitat on north Afognak Island In particular, please protect the valuable red, silver, and pink salmon fisheries in the Pauls and Laura Lakes ecosystem. Thank you.

Sincercly name address: 1080 matilire phone: 90 city/state/zip:

Exxon Valdez Oil Spill Trustee Council 645 G Street Anchorage AK 99603

Dear Trustee Council,

Thank you for all you have done so far to protect fish and wildlife habitat from Prince William Sound to Kodiak.

We need your help again. Please buy and protect available fish and wildlife habitat on north Afognak Island. In particular, please protect the valuable red, silver, and pink salmon fisheries in the Pauls and Laura Lakes ecosystem. Thank you.

Sincerely,

name: Marcie address: P.O. Box (signature) 3944 AK 99615 phone: 1907 city/state/zip: Kodiak

Dear Trustee Council,

Thank you for all you have done so far to protect fish and wildlife habitat from Prince William Sound to Kodiak

We need your help again. Please buy and protect available fish and wildlife habitat on north Afognak Island. In particular, please protect the valuable red, silver, and pink salmon fisheries in the Pauls and Laura Lakes ecosystem. Thank you.

Sincerely, name JOHN WHIDDON address: 1/16 RANONIE (signature) city/state/zip: Konioh phone:

Exxon Valdez Oil Spill Trustee Council

645 G Street

Anchorage AK 99603

Dear Trustee Council,

Thank you for all you have done so far to protect fish and wildlife habitat from Prince William Sound to Kodiak.

We need your help again. Please buy and protect available fish and wildlife habitat on north Afognak Island. In particular, please protect the valuable red, silver, and pink salmon fisheries in the Pauls and Laura Lakes ecosystem. Thank you.

Sincerely, address: , P.O (signature) city/state/zip: Kodic phone:

1

Dear Trustee Council,

name:\

address: P.O. Bo

city/state/zip: Val

Thank you for all you have done so far to protect fish and wildlife habitat from Prince William Sound to Kodiak.

matter

2910

We need your help again. Please buy and protect available fish and wildlife habitat on north Afognak Island. In particular, please protect the valuable red, silver, and pink salmon fisheries in the Pauls and Laura Lakes ecosystem. Thank you

Sincerely,

(signature)

phone: 486-4591

Exxon Valdez Oil Spill Trustee Council 645 G Street Anchorage AK 99603

Dear Trustee Council,

Thank you for all you have done so far to protect fish and wildlife habitat from Prince William Sound to Kodiak.

Sincerely, name: Kobert Strah (signature) address: Box 8764 city/state/zip: Kodig KAR 48665 phone: U87 2299

Exxon Valdez Oil Spill Trustee Council 645 G Street

Anchorage AK 99603

Dear Trustee Council,

Thank you for all you have done so far to protect fish and wildlife habitat from Prince William Sound to Kodiak.

We need your help again Please buy and protect available fish and wildlife habitat on north Afognak Island. In particular, please protect the valuable red, silver, and pink salmon fisheries in the Pauls and Laura Lakes ecosystem. Thank you.

name: Valar 125 Convaux (abutes) address: <u>829B lake Louise</u> city/state/zip: Kollak Ac phone: <u>481-4595</u>

Exxon Valdez Oil Spill Trustee Council 645 G Street

Anchorage AK 99603

Dear Trustee Council,

Thank you for all you have done so far to protect fish and wildlife habitat from Prince William Sound to Kodiak.

We need your help again. Please buy and protect available fish and wildlife habitat on north Afognak Island. In particular, please protect the valuable red, silver, and pink salmon fisheries in the Pauls and Laura Lakes ecosystem. Thank you.

Sincerely, namè Bay 3 (signature) address city/state/zip: phone:

語り

Dear Trustee Council,

Thank you for all you have done so far to protect fish and wildlife habitat from Prince William Sound to Kodiak.

We need your help again. Please buy and protect available fish and wildlife habitat on north Afognak Island. In particular, please protect the valuable red, silver, and pink salmon fisheries in the Pauls and Laura Lakes ecosystem. Thank you.

Sincerely,

name: Kober 7 O. Gra-14 address: Box 3484 (signati city/state/zip Kodia K. AK 99615phone 486-8420

Exxon Valdez Oil Spill Trustee Council 645 G Street Anchorage AK 99603

Dear Trustee Council,

Thank you for all you have done so far to protect fish and wildlife habitat from Prince William Sound to Kodiak.

We need your help again. Please buy and protect available fish and wildlife habitat on north Afognak Island. In particular, please protect the valuable red, silver, and pink salmon fisheries in the Pauls and Laura Lakes ecosystem. Thank you.

Sincerely, name: address: 860 (signature) 6220 city/state/zip: .phone:

Exxon Valdez Oil Spill Trüstee Council 645 G Street

Dear Trustee Council,

Anchorage AK 99603

Thank you for all you have done so far to protect fish and wildlife habitat from Prince William Sound to Kodiak.

We need your help again Please buy and protect available fish and wildlife habitat on north Afognak Island. In particular, please protect the valuable red, silver, and pink salmon fisheries in the Pauls and Laura Lakes ecosystem. Thank you

Sincerely,

name: Jim Blackbu address: 8 4 Simeonoff (signature) city/state/zip: Kodiak AK 9960phone: 907--3033

Exxon Valdez Oil Spill Trustee Council 645 G Street Anchorage AK 99603

Dear Trustee Council,

Thank you for all you have done so far to protect fish and wildlife habitat from Prince William Sound to Kodiak.

We need your help again. Please buy and protect available fish and wildlife habitat on north Afognak Island. In particular, please protect the valuable red, silver, and pink salmon fisheries in the Pauls and Laura Lakes ecosystem. Thank you.

Sincerely, name: 🖌 address: 72/E(signature) city/state/zip: phone:

-14

645 G Street Anchorage AK 99603

Dear Trustee Council,

Thank you for all you have done so far to protect fish and wildlife habitat from Prince William Sound to Kodiak.

We need your help again. Please buy and protect available fish and wildlife habitat on north Afognak Island. In particular, please protect the valuable red, silver, and pink salmon fisheries in the Pauls and Laura Lakes ecosystem. Thank you

Sincerely,

name: address city/state/zip: Cod lala phone 987 486-19615

Exxon Valdez Oil Spill Trustee Council 645 G Street Anchorage AK 99603

Dear Trustee Council,

Thank you for all you have done so far to protect fish and wildlife habitat from Prince William Sound to Kodiak.

We need your help again. Please buy and protect available fish and wildlife habitat on north Afognak Island. In particular, please protect the valuable red, silver, and pink salmon fisheries in the Pauls and Laura Lakes ecosystem. Thank you.

Sincerely, name: address: PO BOX 19045 (signature) 266 city/state/zip: KodiAK phone: 90

1

645 G Street Anchorage AK 99603

Dear Trustee Council,

Thank you for all you have done so far to protect fish and wildlife habitat from Prince William Sound to Kodiak.

We need your help again. Please buy and protect available fish and wildlife habitat on north Afognak Island. In particular, please protect the valuable red, silver, and pink salmon fisheries in the Pauls and Laura Lakes ecosystem. Thank you.

Sancerely, name: ANTONIO SANCHEZ address: POBOX 8588 city/state/zip KodiAx AL9965 phone (907

Exxôn Valdez Oil Spill Trustee Council 645 G Street Anchorage AK 99603

Dear Trustee Council,

Thank you for all you have done so far to protect fish and wildlife habitat from Prince William Sound to Kodiak.

Sincerely Ason name: Monry address: :// (signature) city/state/zip:)hor ouphone:

Exxon Valdez Oil Spill Trustee Council 645 G Street

Anchorage AK 99603

Dear Trustee Council,

Thank you for all you have done so far to protect fish and wildlife habitat from Prince William Sound to Kodiak.

We need your help again. Please buy and protect available fish and wildlife habitat on north Afognak Island. In particular, please protect the valuable red, silver, and pink salmon fisheries in the Pauls and Laura Lakes ecosystem. Thank you.

name: George R. Pollard Sume R.

Alc phone:

(signature

Exxon Valdez Oil Spill Trustee Council 645 G Street Anchorage AK 99603

Dear Trustee Council,

address: 30

city/state/zip: $/ \leq_{\alpha} < c / o$

Thank you for all you have done so far to protect fish and wildlife habitat from Prince William Sound to Kodiak.

Sincerely, name:Kart address: 12825 mide (signature) city/state/zip: Kod&KAK 996 $\sqrt{5}$ phone: $\sqrt{1/7}$

645 G Street Anchorage AK 99603

Dear Trustee Council,

Thank you for all you have done so far to protect fish and wildlife habitat from Prince William Sound to Kodiak.

We need your help again. Please buy and protect available fish and wildlife habitat on north Afognak Island. In particular, please protect the valuable red, silver, and pink salmon fisheries in the Pauls and Laura Lakes ecosystem. Thank you

Sincerely,

name: NATHAN LANTET address: PO BOX 19065 (signature) city/state/zip: KODIAK Ak 996A phone:

Exxon Valdez Oil Spill Trustee Council 645 G Street Anchorage AK 99603

Dear Trustee Council,

Thank you for all you have done so far to protect fish and wildlife habitat from Prince William Sound to Kodiak.

Sincerely, name: address: city/state/zip: phone:

Dear Trustee Council,

Thank you for all you have done so far to protect fish and wildlife habitat from Prince William Sound to Kodiak

We need your help again. Please buy and protect available fish and wildlife habitat on north Afognak Island In particular, please protect the valuable red, silver, and pink salmon fisheries in the Pauls and Laura Lakes ecosystem. Thank you.

Sincerely,

(signature)

city/state/zip Codia Algumphone 480-253

Exxon Valdez Oil Spill Trustee Council 645 G Street Anchorage AK 99603

350 Coluine 18

name:

address 3

Dear Trustee Council,

Thank you for all you have done so far to protect fish and wildlife habitat from Prince William Sound to Kodiak.

Sincerely, name: address: (signature) phone: UR1-3358 city/state/zip:

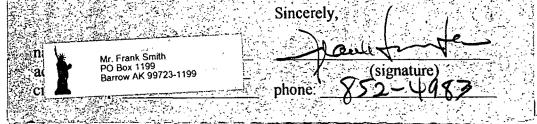
Township the state of the second s

Exxon Valdez Oil Spill Trustee Council. 645 G Street Anchorage AK 99603

Dear Trustee Council,

Thank you for all you have done so far to protect fish and wildlife habitat from Prince William Sound to Kodiak.

We need your help again. Please buy and protect available fish and wildlife habitat on north Afognak Island. In particular, please protect the valuable red, silver, and pink salmon fisheries in the Pauls and Laura Lakes ecosystem. Thank you:



Exxon Valdez Oil Spill Trustee Council

645 G Street Anchorage AK 99603

Dear Trustee Council,

Thank you for all you have done so far to protect fish and wildlife habitat from Prince William Sound to Kodiak.

We need your help again. Please buy and protect available fish and wildlife habitat on north Afognak Island. In particular, please protect the valuable red, silver, and pink salmon fisheries in the Pauls and Laura Lakes ecosystem. Thank you.

Sincerely; namie: address: Y.O gnature) 15 phone: 907- 466-5820 city/state/zip:



. .

đ

645 G Street

Anchorage AK 99603

Dear Trustee Council,

Thank you for all you have done so far to protect fish and wildlife habitat from Prince William Sound to Kodiak.

We need your help again Please buy and protect available fish and wildlife habitat on north Afognak Island. In particular, please protect the valuable red, silver, and pink salmon fisheries in the Pauls and Laura Lakes ecosystem. Thank you.

name: <u>Jerry Beasler</u> address: <u>P.O. Br. 968</u> city/state/zip: <u>KoDCAK AK</u> phone: <u>A186 3574</u>

Exxon Valdez Oil Spill Trustee Council

645 G Street Anchorage AK 99603

,

Dear Trustee Council,

Thank you for all you have done so far to protect fish and wildlife habitat from Prince William Sound to Kodiak.

We need your help again. Please buy and protect available fish and wildlife habitat on north Afognak Island. In particular, please protect the valuable red, silver, and pink salmon fisheries in the Pauls and Laura Lakes ecosystem. Thank you.

Sincerely, name: Linda Mattax address: 202 Center St. # 315-244 city/state/zip: Kodiak, AK ph (signature) phone: (907) 486.105

14

Exxon Valdez Oil Spill Trustee Council 645 G Street

Anchorage AK 99603

Dear Trustee Council,

Thank you for all you have done so far to protect fish and wildlife habitat from Prince William Sound to Kodiak.

We need your help again. Please buy and protect available fish and wildlife habitat on north Afognak Island. In particular, please protect the valuable red, silver, and pink salmon fisheries in the Pauls and Laura Lakes ecosystem. Thank you.

(signature)

Sincerely name: address: 1011 mill city/state/zip: "Code phone:

Exxon Valdez Oil Spill Trustee Council

645 G Street

Anchorage AK 99603

Dear Trustee Council,

Thank you for all you have done so far to protect fish and wildlife habitat from Prince William Sound to Kodiak.

Sincerely, name: John Anti address: 210 HILLOTES (signature) city/state/zip: Kod 14 1 98613 phone: 987-486-6463

Dear Trustee Council,

Thank you for all you have done so far to protect fish and wildlife habitat from Prince William Sound to Kodiak.

We need your help again. Please buy and protect available fish and wildlife habitat on north Afognak Island. In particular, please protect the valuable red, silver, and pink salmon fisheries in the Pauls and Laura Lakes ecosystem. Thank you.

Sincerely,

name: Marian address: Box 306-2 city/state/zip: Kodisic phone: 486 5

Exxon Valdez Oil Spill Trustee Council • 645 G Street Anchorage AK 99603

Dear Trustee Council,

53

Thank you for all you have done so far to protect fish and wildlife habitat from Prince William Sound to Kodiak.

Sincerely, name: S address: POB 8 (signature) phone: (401 k. A.K. 99/15 city/state/zip: Kndin

Dear Trustee Council,

きんれん 山谷

Thank you for all you have done so far to protect fish and wildlife habitat from Prince William Sound to Kodiak.

We need your help again. Please buy and protect available fish and wildlife habitat on north Afognak Island. In particular, please protect the valuable red, silver, and pink salmon fisheries in the Pauls and Laura Lakes ecosystem. Thank you.

Sincerely

TIMOTHER J. Blott name: address P.O. Box 1244 adial AL 9965 phone: city/state/zip:

Exxon Valdez Oil Spill Trustee Council

645 G Street Anchorage AK 99603

Dear Trustee Council,

Thank you for all you have done so far to protect fish and wildlife habitat from Prince William Sound to Kodiak.

We need your help again. Please buy and protect available fish and wildlife habitat on north Afognak Island. In particular, please protect the valuable red, silver, and pink salmon fisheries in the Pauls and Laura Lakes ecosystem. Thank you.

Sincerely, name: ADDA/= F. V address: AN BOX city/state/zip: 996 phone: *l*

17. 19. 19.

645 G Street Anchorage AK 99603.

Dear Trustee Council,

Thank you for all you have done so fat to protect fish and wildlife habitat from Prince William Sound to Kodiak.

We need your help again "Please buy and protect available fish and wildlife habitat on north Afognak Island. In particular, please protect the valuable red, silver, and pink salmon fisheries in the Pauls and Laura Lakes ecosystem. Thank you

> Rubalyoile Sincerely. Rubalyoile Rietalyole

address: (51/2842) city/state/zip: Color AK 96 Thone. 6-4618

Exxon Valdez Oil Spill Trustee Council 645 G Street Anchorage AK 99603

Dear Trustee Council,

name:

Thank you for all you have done so far to protect fish and wildlife habitat from Prince William Sound to Kodiak.

We need your help again. Please buy and protect available fish and wildlife habitat on north Afognak Island. In particular, please protect the valuable red, silver, and pink salmon fisheries in the Pauls and Laura Lakes ecosystem. Thank you.

Sincerely, name: address: 1617 (signature) city/state/zip: Ko phone: 907-486-5081



645 G Street

Anchorage AK 99603

Dear Trustee Council,

Thank you for all you have done so far to protect fish and wildlife habitat from Prince William Sound to Kodiak.

We need your help again. Please buy and protect available fish and wildlife habitat on north Afognak Island. In particular, please protect the valuable red, silver, and pink salmon fisheries in the Pauls and Laura Lakes ecosystem. Thank you.

Sincerely

name: Downie LANHERD. Downflock address: Bac 436 city/state/zip: KoliAK, AK 9765 phone(91)-486-144]

Exxon Valdez Oil Spill Trustee Council

645 G Street Anchorage AK 99603

1

Dear Trustee Council,

Thank you for all you have done so far to protect fish and wildlife habitat from Prince William Sound to Kodiak.

We need your help again. Please buy and protect available fish and wildlife habitat on north Afognak Island. In particular, please protect the valuable red, silver, and pink salmon fisheries in the Pauls and Laura Lakes ecosystem. Thank you.

Sincerely,

name: address: / (signature) city/state/zip://a phone: 18>-2764

Dear Trustee Council,

Thank you for all you have done so far to protect fish and wildlife habitat from Prince William Sound to Kodiak

We need your help again. Please buy and protect available fish and wildlife habitat on north Afognak Island. In particular, please protect the valuable red, silver, and pink salmon fisheries in the Pauls and Laura Lakes ecosystem. Thank you.

Sincerely. Marke Prasse Marke miss name: (signature) address: P.O. Box 4265 964 phone: 486 -7249 city/state/zip:

Exxon Valdez Oil Spill Trustee Council 645 G Street Anchorage AK 99603

Dear Trustee Council,

ł

Thank you for all you have done so far to protect fish and wildlife habitat from Prince William Sound to Kodiak.

Sincerely Om JAWART name: BALOMETER address: 763A signature) phone: city/state/zip: /

645 G Street Anchorage AK 99603

Dear Trustee Council,

Thank you for all you have done so far to protect fish and wildlife habitat from Prince William Sound to Kodiak

We need your help again. Please buy and protect available fish and wildlife habitat on north Afognak Island. In particular, please protect the valuable red, silver, and pink salmon fisheries in the Pauls and Laura Lakes ecosystem. Thank you

Sincerely,

name: <u>Valerie Elliott</u>, <u>Valene Elliott</u> address: <u>331B Temple Cir</u> city/state/zip/<u>Archorage Ak</u> 99575= phone: <u>544-3639</u>

Exxon Valdez Oil Spill Trustee Council 645 G Street

Anchorage AK 99603

Dear Trustee Council,

1

Thank you for all you have done so far to protect fish and wildlife habitat from Prince William Sound to Kodiak.

Sincerely,

name: Shan	m Cen	Schall	Show	n-Ann Schaf	ler.
address: 1390				(signature)	. * .
city/state/zip:	Rodiak	AK "	phone:	487-2585	* .
			5		÷.,

Anchorage AK 99603

Dear Trustee Council,

Thank you for all you have done so far to protect fish and wildlife habitat from Prince William Sound to Kodiak

We need your help again. Please buy and protect available fish and wildlife habitat on north Afognak Island. In particular, please protect the valuable red, silver, and pink salmon fisheries in the Pauls and Laura Lakes ecosystem. Thank you

Sincerely,

name: Randy D Miller 4 Omil address 732AS Alyeska (signature) phone: 907-982 5062 city/state/zip: Kodiak AK 99615

Exxon Valdez Oil Spill Trustee Council 645 G Street Anchorage AK 99603

Dear Trustee Council,

Thank you for all you have done so far to protect fish and wildlife habitat from Prince William Sound to Kodiak.

Sincerely name: address: (signature) phone: city/state/zip:

1.50

Anchorage AK 99603

Dear Trustee Council,

Thank you for all you have done so far to protect fish and wildlife habitat from Prince William Sound to Kodiak.

Calibration of some

We need your help again. Please buy and protect available fish and wildlife habitat on north Afognak Island. In particular, please protect the valuable red, silver, and pink salmon fisheries in the Pauls and Laura Lakes ecosystem. Thank you.

Sincerely name OOB PFUTZEN REVIEL address 1.0. MOX 1740 (signature city/state/zip: KOUM, AK phone: 186-49 09619

Exxon Valdez Oil Spill Trustee Council 645 G Street

Anchorage AK 99603

Dear Trustee Council,

Thank you for all you have done so far to protect fish and wildlife habitat from Prince William Sound to Kodiak.

Sincerely, name: (signature) address: Boy 1 Shone: # city/state/zip:



645 G Street

Anchorage AK 99603

Dear Trustee Council,

Thank you for all you have done so far to protect fish and wildlife habitat from Prince William Sound to Kodiak.

We need your help again. Please buy and protect available fish and wildlife habitat on north Afognak Island. In particular, please protect the valuable red, silver, and pink salmon fisheries in the Pauls and Laura Lakes ecosystem. Thank you.

Sincerely,

name Donny Dowell address: Kodiak NK 9461 Sphone: (907) 486-468 city/state/zip

Exxon Valdez Oil Spill Trustee Council 645 O Street Anchorage AK 99603

Dear Trustee Council,

Thank you for all you have done so far to protect fish and wildlife habitat from Prince William Sound to Kodiak.

Sincerely, name: Fred Sorcusen (signature) address: P.O. Box 8267 city/state/zip: Kodiak, Ak 996 Sphone: 907 486-2708

Dear Trustee Council,

BE)

Thank you for all you have done so far to protect fish and wildlife habitat from Prince William Sound to Kodiak.

We need your help again Please buy and protect available fish and wildlife habitat on north Afognak Island. In particular, please protect the valuable red, silver, and pink salmon fisheries in the Pauls and Laura Lakes ecosystem. Thank you.

Sincereb name: Knela Hosip address: 141 city/state/zip: Ki phone:

Exxon Valdez Oil Spill Trustee Council 645 G Street Anchorage AK 99603 Dear Trustee Council,

Thank you for all you have done so far to protect fish and wildlife habitat from Prince William Sound to Kodiak.

We need your help again. Please buy and protect available fish and wildlife habitat on north Afognak Island. In particular, please protect the valuable red, silver, and pink salmon fisheries in the Pauls and Laura Lakes ecosystem. Thank you.

Sincerely name: (signature) address: city/state/zip: KodiAlc HK 99615 phone: 48 51 E O



Anchorage AK 99603

Dear Trustee Council,

Thank you for all you have done so far to protect fish and wildlife habitat from Prince William Sound to Kodiak.

99516

We need your help again. Please buy and protect available fish and wildlife habitat on north Afognak Island. In particular, please protect the valuable red, silver, and pink salmon fisheries in the Pauls and Laura Lakes ecosystem. Thank you.

Sincerely,

(signature)

Exxon Valdez Oil Spill Trustee Council 645 G Street Anchorage AK 99603

Dear Trustee Council,

name: MIVE Tushey address: 11916 W. Ideness A

city/state/zip: Ancherage MK phone:

Thank you for all you have done so far to protect fish and wildlife habitat from Prince William Sound to Kodiak.

We need your help again. Please buy and protect available fish and wildlife habitat on north Afognak Island. In particular, please protect the valuable red, silver, and pink salmon fisheries in the Pauls and Laura Lakes ecosystem. Thank you.

Sincerely, Frem name: Frann Formian address: P-0-30×2270 (signature) phone: 907-486-1788 city/state/zip: 120Dianz, Alt-GE615

•

Anchorage AK-99603

Dear Trustee Council,

Thank you for all you have done so far to protect fish and wildlife habitat from Prince William Sound to Kodiak.

We need your help again Please buy and protect available fish and wildlife habitat on north Afognak Island. In particular, please protect the valuable red, silver, and pink salmon fisheries in the Pauls and Laura Lakes ecosystem. Thank you

Sincerely,

name: THomas P. 6000 Nomar P. 2001 address: <u>G440 Aelans St</u> city/state/zip: Arch Ake phone: <u>243.0140</u>

Exxon Valdez Oil Spill Trustee Council 645 G Street Anchorage AK 99603

Dear Trustee Council,

Thank you for all you have done so far to protect fish and wildlife habitat from Prince William Sound to Kodiak.

Sincerely. name: DARWIN KENNEN address: PoBox, 185 $\not\vdash$ phone: 486city/state/zip: k ochall

645 G Street Anchorage AK 99603

Dear Trustee Council,

Thank you for all you have done so far to protect fish and wildlife habitat from Prince William Sound to Kodiak.

We need your help again Please buy and protect available fish and wildlife habitat on north Afognak Island. In particular, please protect the valuable red, silver, and pink salmon fisheries in the Pauls and Laura Lakes ecosystem. Thank you

Sincerely,

Jean name: address: city/state/zip: Junen phone

Exxon Valdez Oil Spill Trustee Council 645 G Street Anchorage AK 99603

Dear Trustee Council,

Thank you for all you have done so far to protect fish and wildlife habitat from Prince William Sound to Kodiak.

Sincerely name: We address: PO 4 (signature Éphone: 907 city/state/zip:

645 G Street Anchorage AK 99603

Dear Trustee Council,

Thank you for all you have done so far to protect fish and wildlife habitat from Prince William Sound to Kodiak.

We need your help again Please buy and protect available fish and wildlife habitat on north Afognak Island. In particular, please protect the valuable red, silver, and pink salmon fisheries in the Pauls and Laura Lakes ecosystem. Thank you

Sincerely,

name: <u>lon Pearson</u> address: <u>Box 284</u> city/state/zip: <u>Kolick Ak</u> phone: <u>907 480 - 286</u>

Exxon Valdez Oil Spill Trustee Council 645 G Street Anchorage AK 99603

Dear Trustee Council,

Thank you for all you have done so far to protect fish and wildlife habitat from Prince William Sound to Kodiak.

We need your help again. Please buy and protect available fish and wildlife habitat on north Afognak Island. In particular, please protect the valuable red, silver, and pink salmon fisheries in the Pauls and Laura Lakes ecosystem. Thank you

Sincerely, name: Gale address: phone: (907)486 city/state/zip: Konink Ak



体出的

645 G Street Anchorage AK 99603

Dear Trustee Council,

name:

Thank you for all you have done so far to protect fish and wildlife habitat from Prince William Sound to Kodiak.

We need your help again. Please buy and protect available fish and wildlife habitat on north Afognak Island. In particular, please protect the valuable red, silver, and pink salmon fisheries in the Pauls and Laura Lakes ecosystem. Thank you.

Sincerely,

(Signature)

address: 8 phone: 707-487-2 city/state/zip://

Exxon Valdez Oil Spill Trustee Council 645 G Street Anchorage AK 99603

Dear Trustee Council,

Thank you for all you have done so far to protect fish and wildlife habitat from Prince William Sound to Kodiak.

Sincerely, mitcel name: address: BOV (signature) city/state/zip: KCD, AC, phone: 99615

rang.

Anchorage AK 99603

Dear Trustee Council,

Thank you for all you have done so far to protect fish and wildlife habitat from Prince William Sound to Kodiak

We need your help again Please buy and protect available fish and wildlife habitat on north Afognak Island. In particular, please protect the valuable red, silver, and pink salmon fisheries in the Pauls and Laura Lakes ecosystem. Thank you

Sincerely,

Exxon Valdez Oil Spill Trustee Council 645 G Street

Anchorage AK 99603

Dear Trustee Council,

Thank you for all you have done so far to protect fish and wildlife habitat from Prince William Sound to Kodiak.

Sincerely, name: Jan W address: PO 1908 (signature) phone: 90 city/state/zip: K -487-58

Dear Trustee Council,

Thank you for all you have done so far to protect fish and wildlife habitat from Prince William Sound to Kodiak

We need your help again. Please buy and protect available fish and wildlife habitat on north Afognak Island. In particular, please protect the valuable red, silver, and pink salmon fisheries in the Pauls and Laura Lakes ecosystem. Thank you.

Sincerely

name: JOE H | IEN (for CUN)address: $\overline{D} = 2719$ city/state/zip: <u>Kodial</u> phone <u>6</u> (signature)

Exxon Valdez Oil Spill Trusteë Council 645 G Street

Dear Trustee Council,

Anchorage AK 99603

Thank you for all you have done so far to protect fish and wildlife habitat from Prince William Sound to Kodiak.

Sincerely, name: Doub VAN ORDER address: 1817 URDALL LOOP (signature) city/state/zip: Korolak AK 99615 phone: 907 486 685



Anchorage AK 99603

Dear Trustee Council,

Thank you for all you have done so far to protect fish and wildlife habitat from Prince William Sound to Kodiak.

We need your help again. Please buy and protect available fish and wildlife habitat on north Afognak Island. In particular, please protect the valuable red, silver, and pink salmon fisheries in the Pauls and Laura Lakes ecosystem. Thank you.

3**8**

Sincerely. name BARDARA PETERSN address: 1219 MABYER (signature) $\mathcal{L}_{\mathcal{H}}^{(signature)}$ city/state/zip

Exxon Valtez Oil Spill Trustee Council 645 G Street Anchorage AK 99603

Dear Trustee Council,

Thank you for all you have done so far to protect fish and wildlife habitat from Prince William Sound to Kodiak.

Sincerely. name: DIXIE L. WILLIAND Marcing J William address: P. 0. 130X 4403 (signature) city/state/zip: KOTIAK, AK 996 phone: 907-486-3637 I Welliam

Dear Trustee Council,

Thank you for all you have done so far to protect fish and wildlife habitat from Prince William Sound to Kodiak.

We need your help again. Please buy and protect available fish and wildlife habitat on north Afognak Island. In particular, please protect the valuable red, silver, and pink salmon fisheries in the Pauls and Laura Lakes ecosystem. Thank you.

Sincerely,

name Helen Malutin Arly Malutin address: <u>Oen Della</u> (signature) city/state/zip: <u>Rodiak</u> phone: <u>486-8159</u>

Exxon Valdez Oil Spill Trustee Council 645 G Street Anchorage AK:99603

Dear Trustee Council,

Thank you for all you have done so far to protect fish and wildlife habitat from Prince William Sound to Kodiak.

Sincerely,

name: A. POIRIER address: POBOX 1366 (signature) city/state/zip: HTTYAK AK 94615phone: 486 4542



the transformation of the second s

645 G Street Anchorage AK 99603

Dear Trustee Council,

Thank you for all you have done so far to protect fish and wildlife habitat from Prince William Sound to Kodiak.

We need your help again. Please buy and protect available fish and wildlife habitat on north Afognak Island. In particular, please protect the valuable red, silver, and pink salmon fisheries in the Pauls and Laura Lakes ecosystem. Thank you.

2B

name: Daving Anderson (signature) address: 8621: Angus ra city/state/zip: Anch M2 phone: 337-2462

Exxon Valdez Oil Spill Trustee Council 645 G Street Anchorage AK 99603

Dear Trustee Council,

Thank you for all you have done so far to protect fish and wildlife habitat from Prince William Sound to Kodiak.

Sincerely name: 506 A gentinel Island address: (signature) city/state/zip: Kodiak, AK phone: 907-481-1937

645 G Street Anchorage AK 99603

Dear Trustee Council,

Thank you for all you have done so far to protect fish and wildlife habitat from Prince William Sound to Kodiak.

We need your help again. Please buy and protect available fish and wildlife habitat on north Afognak Island. In particular, please protect the valuable red, silver, and pink salmon fisheries in the Pauls and Laura Lakes ecosystem. Thank you

Sincerely.

name: address: 1623 MM Ban (signature) city/state/zip: 16000 99615 phone

Exxon Valdez Oil Spill Trustee Council 645 G Street Anchorage AK 99603

Dear Trustee Council,

Thank you for all you have done so far to protect fish and wildlife habitat from Prince William Sound to Kodiak.

Sincerely. name: address: city/state/zip: 9961C phone:

Dear Trustee Council,

Thank you for all you have done so far to protect fish and wildlife habitat from Prince William Sound to Kodiak

We need your help again. Please buy and protect available fish and wildlife habitat on north Afognak Island. In particular, please protect the valuable red, silver, and pink salmon fisheries in the Pauls and Laura Lakes ecosystem. Thank you?

Sincerely

name <u>Phillp Tschersich</u> <u>Phillip</u> (signature) address <u>1423 Barromo F</u> city/state/zip <u>Kodicak</u>, Ak phone: (907) 486-5648 99615 pudiubon

Exxon Valdez Oil Spill Trustee Council

645 G Street Anchorage AK 99603

Dear Trustee Council,

Thank you for all you have done so far to protect fish and wildlife habitat from Prince William Sound to Kodiak.

Sincerely. name: (signature) address: Wark, AK 996/5 phone: 907-486-604 city/state/zip:k

645 G Street Anchorage AK 99603

Dear Trustee Council.

Thank you for all you have done so far to protect fish and wildlife habitat from Prince William Sound to Kodiak.

We need your help again: Please buy and protect available fish and wildlife habitat on north Afognak Island. In particular, please protect the valuable red; silver, and pink salmon fisheries in the Pauls and Laura Lakes ecosystem. Thank you:

Sincerely,

era 6 Sc name: address RSBOX SSOL (signature) phone: (9073) 11812city/state/zip: Chinia / A K

Exxon Valdez Oil Spill Trustee Council 645 G Street Anchorage AK 99603

Dear Trustee Council,

Thank you for all you have done so far to protect fish and wildlife habitat from Prince William Sound to Kodiak.

Sincerely, address: mature) city/state/zip phone: 486

Dear Trustee Council,

Thank you for all you have done so far to protect fish and wildlife habitat from Prince William Sound to Kodiak.

We need your help again. Please buy and protect available fish and wildlife habitat on north Afognak Island. In particular, please protect the valuable red, silver, and pink salmon fisheries in the Pauls and Laura Lakes ecosystem. Thank you.

name: <u>Jaminst Brewspice</u> address: <u>74/18 N Alync I A</u> city/state/zip: <u>Koduk AK 98615</u> phone:

Exxon Valdez Oil Spill Trustee Council

645 G Street

Anchorage AK 99603

Dear Trustee Council,

Thank you for all you have done so far to protect fish and wildlife habitat from Prince William Sound to Kodiak.

Sincerely, name: address: Porser (signature) 186-3867 phone: city/state/zip:

645 G Street

Anchorage AK 99603

Dear Trustee Council,

Thank you for all you have done so far to protect fish and wildlife habitat from Prince William Sound to Kodiak.

We need your help again. Please buy and protect available fish and wildlife habitat on north Afognak Island. In particular, please protect the valuable red, silver, and pink salmon fisheries in the Pauls and Laura Lakes ecosystem. Thank you.

Sincerely, name: address: Pil signature) city/state/zip: phone NO W

Exxon Valdez Oil Spill Trustee Council 645 G Street Anchorage AK 99603

Dear Trustee Council,

Thank you for all you have done so far to protect fish and wildlife habitat from Prince William Sound to Kodiak.

Sincere 1.0 signature) address: city/state/zip: Marc phone:

Anchorage AK 99603

Dear Trustee Council,

Thank you for all you have done so far to protect fish and wildlife habitat from Prince William Sound to Kodiak

We need your help again Please buy and protect available fish and wildlife habitat on north Afognak Island. In particular, please protect the valuable red, silver, and pink salmon fisheries in the Pauls and Laura Lakes ecosystem. Thank you

name <u>LEE Buillion</u> address: <u>Box 256</u> city/state/zip <u>Rocing r. A.K.</u> phone: <u>1079995720</u>

Exxon Valdez Oil Spill Trustee Council 645 G Street Anchorage AK 99603

Dear Trustee Council,

Thank you for all you have done so far to protect fish and wildlife habitat from Prince William Sound to Kodiak

Sincerely, unino [] name: Doug Ho address: 1419 KOUSIKON (signature) city/state/zip: KODIAK, AK. 9965 phone: 907-486 44

Dear Trustee Council,

Thank you for all you have done so far to protect fish and wildlife habitat from Prince William Sound to Kodiak

We need your help again Please buy and protect available fish and wildlife habitat on north Afognak Island. In particular, please protect the valuable red, silver, and pink salmon fisheries in the Pauls and Laura Lakes ecosystem Thank you.

Sincerely,

name GERLDE . U ARKIT address: Box 3562 city/state/zip:Koo)AK AK 99615 phone: 4

Exxon Valdez Oil Spill Trustee Council 645 G Street Anchorage AK 99603

Dear Trustee Council,

Thank you for all you have done so far to protect fish and wildlife habitat from Prince William Sound to Kodiak.

Sincerely. name: Scort HEVERLY an p'llm address: 509 SENTINAL ESC. (signature) city/state/zip: KODTAK, AC 94611 phone: (40) 1. 487 536

Star Start - Start

645 G Street Anchorage AK 99603

Dear Trustee Council,

Thank you for all you have done so far to protect fish and wildlife habitat from Prince William Sound to Kodiak.

We need your help again. Please buy and protect available fish and wildlife habitat on north Afognak Island. In particular, please protect the valuable red, silver, and pink salmon fisheries in the Pauls and Laura Lakes ecosystem. Thank you

name: <u>Richark E. Collins 3n. Unil</u> Sincerely, address: <u>PO Box 278</u>, (signature) city/state/zip: <u>ICod.ord</u>, <u>A4</u>. phone: <u>486-6044</u>

Exxon Valdez Oil Spill Trustee Council 645 G Street Anchorage AK 99603

Dear Trustee Council,

Thank you for all you have done so far to protect fish and wildlife habitat from Prince William Sound to Kodiak.

We need your help again. Please buy and protect available fish and wildlife habitat on north Afognak Island. In particular, please protect the valuable red, silver, and pink salmon fisheries in the Pauls and Laura Lakes ecosystem. Thank you.

Sincerely,

N

name SizANNE KARAUGL address: 76.1877 city/state/zip: 2 dia 12 phone: 907-496-



645 G Street Anchorage AK 99603

Dear Trustee Council,

name.

address S

2.6

Thank you for all you have done so far to protect fish and wildlife habitat from Prince William Sound to Kodiak.

We need your help again. Please buy and protect available fish and wildlife habitat on north Afognak Island. In particular, please protect the valuable red, silver, and pink salmon fisheries in the Pauls and Laura Lakes ecosystem. Thank you

city/state/zip.KoDIEK AK. 9961Sphone: (907) 4820-62

Sincerel

Ń¥.

(signature)

Exxon Valdez Oil Spill Trustee Counci 645 G Street Anchorage AK 99603

Dear Trustee Council,

Thank you for all you have done so far to protect fish and wildlife habitat from Prince William Sound to Kodiak.

Sincerely, name: noenbor address: (signature) phone: 886-6384 city/state/zip;

Anchorage AK 99603

Dear Trustee Council,

Thank you for all you have done so far to protect fish and wildlife habitat from Prince William Sound to Kodiak.

We need your help again Please buy and protect available fish and wildlife habitat on north Afognak Island. In particular, please, protect the valuable red, silver, and pink salmon fisheries in the Pauls and Laura Lakes ecosystem. Thank you.

city/state/zip. KODIAK PAK phone: 4874517

Sincerely, name WAYNE Phillips

(signature)

Exxon Valdez Oil Spill Trustee Council 645 G Street Anchorage AK 99603

address 720 S. Alyeska#F

Dear Trustee Council,

Thank you for all you have done so far to protect fish and wildlife habitat from Prince William Sound to Kodiak.

We need your help again. Please buy and protect available fish and wildlife habitat on north Afognak Island. In particular, please protect the valuable red, silver, and pink salmon fisheries in the Pauls and Laura Lakes ecosystem. Thank you.

Sincerely,

name: MARK CLARK address: 963 AAROMETER APT (signature) phone: 481-4457 city/state/zip: KODJAK AK 99665

Dear Trustee Council,

Thank you for all you have done so far to protect fish and wildlife habitat from Prince William Sound to Kodiak

We need your help again. Please buy and protect available fish and wildlife habitat on north Afognak Island. In particular, please protect the valuable red, silver, and pink salmon fisheries in the Pauls and Laura Lakes ecosystem. Thank you.

Sincerely

name: George & Anne-Cusick Conne Cusich address: <u>POBox 2771</u> (signature) city/state/zip: <u>KodiakAK</u> phone: <u>486-5059</u> 99615

Exxon Valdez Oil Spill Trustee Council 645 G Street Anchorage AK 99603

Dear Trustee Council,

Thank you for all you have done so far to protect fish and wildlife habitat from Prince William Sound to Kodiak.

Sincerely, name: address: PONEY 190635 (signature) phone: (90> 787-141 city/state/zip: HK 99618 KOUTAK

645 G Street Anchorage AK 99603

Dear Trustee Council,

Thank you for all you have done so far to protect fish and wildlife habitat from Prince William Sound to Kodiak.

We need your help again. Please buy and protect available fish and wildlife habitat on north Afognak Island. In particular, please protect the valuable red, silver, and pink salmon fisheries in the Pauls and Laura Lakes ecosystem. Thank you

Sincerely

name: Sheri Piersol, <u>Sheri Les Persol</u> address: <u>762B Barometer</u> (signature) city/state/zip. Kodia/5, A.K. 99615 phone: (907) 487-2350

Exxon Valdez Oil Spill Trustee Council

645 G Street Anchorage AK 99603

Dear Trustee Council,

Thank you for all you have done so far to protect fish and wildlife habitat from Prince William Sound to Kodiak.

Sincerely, name: (signature) address: TC SPUR WCHORAGE AK phone: 562-0707 city/state/zip:

645 G Street Anchorage AK 99603

Dear Trustee Council,

Thank you for all you have done so far to protect fish and wildlife habitat from Prince William Sound to Kodiak.

We need your help again Please buy and protect available fish and wildlife habitat on north Afognak Island. In particular, please protect the valuable red, silver, and pink salmon fisheries in the Pauls and Laura Lakes ecosystem. Thank you

Sincerely,

name: <u>Pamela Tripp</u> address: <u>1820 Larch C8</u> (signature) city/state/zip: <u>Kadiak Ak 996/5</u> phone. <u>486-4229</u>

Exxon Valdez Oil Spill Trustee Council 645 G Street Anchorage AK 99603

Dear Trustee Council,

Thank you for all you have done so far to protect fish and wildlife habitat from Prince William Sound to Kodiak.

Sincerely, name: (signature) address: H phone: city/state/zip:

Anchorage AK 99603

Dear Trustee Council,

Thank you for all you have done so far to protect fish and wildlife habitat from Prince William Sound to Kodiak

We need your help again. Please buy and protect available fish and wildlife habitat on north Afognak Island. In particular, please protect the valuable red, silver, and pink salmon fisheries in the Pauls and Laura Lakes ecosystem. Thank you.

Sincerely,

name: <u>Patrieia Manoney</u> Wirian Mahoning address: <u>1717 Mission Kd</u> city/state/zip: <u>Kodick, AIK 94615</u> phone: <u>915-486-6457</u>

Exxon Valdez Oil Spill Trustee Council 645 G Street Anchorage AK 99603

Dear, Trustee Council,

Thank you for all you have done so far to protect fish and wildlife habitat from Prince William Sound to Kodiak.

We need your help again. Please buy and protect available fish and wildlife habitat on north Afognak Island. In particular, please protect the valuable red, silver, and pink salmon fisheries in the Pauls and Laura Lakes ecosystem. Thank you.

Sincerely, name address: 5 phone: city/state/zip



No. 198

Dear Trustee Council;

Thank you for all you have done so far to protect fish and wildlife habitat from Prince William Sound to Kodiak.

We need your help again. Please buy and protect available fish and wildlife habitat on north Afognak Island. In particular, please protect the valuable red, silver, and pink salmon fisheries in the Pauls and Laura Lakes ecosystem. Thank you.

Sincerely name: Kym Sharratt address: P.O. BOX ((signature) city/state/zip: KODIAK AK 9215 phone: (907) 486-3433/

Exxon Valdez Oil Spill Trustee Council 645 G Street

Anchorage AK 99603

Dear Trustee Council,

Thank you for all you have done so far to protect fish and wildlife habitat from Prince William Sound to Kodiak.

Sincerely, name: Roland 16 address: 775-D Pr. RETREAT (signature) city/state/zip: KODIAK AK phone: 487-4967

Anchorage AK 99603

Dear Trustee Council,

Thank you for all you have done so far to protect fish and wildlife habitat from Prince William Sound to Kodiak

We need your help again. Please buy and protect available fish and wildlife habitat on north Afognak Island. In particular, please protect the valuable red, silver, and pink salmon fisheries in the Pauls and Laura Lakes ecosystem. Thank you

Sincerely,

iname Darcy Glagolich & Surf Llagolich address: <u>P.O. Bod 2820</u> city/state/zip: Kodiak, AK 996/Sphone: <u>486-6930</u>

Exxon Valdez Oil Spill Trustee Council 645 G Street Anchorage AK 99603

Dear Trustee Council,

Thank you for all you have done so far to protect fish and wildlife habitat from Prince William Sound to Kodiak.

We need your help again. Please buy and protect available fish and wildlife habitat on north Afognak Island. In particular, please protect the valuable red, silver, and pink salmon fisheries in the Pauls and Laura Lakes ecosystem. Thank you

Sincerely,

name: address: '7 (signature) city/state/zip: KODIAK, AK 996(phone: 907 - 48

the cars



1

Dear Trustee Council,

Thank you for all you have done so far to protect fish and wildlife habitat from Prince William Sound to Kodiak

We need your help again. Please buy and protect available fish and wildlife habitat on north Afognak Island. In particular, please protect the valuable red, silver, and pink salmon fisheries in the Pauls and Laura Lakes ecosystem. Thank you.

Sincerely,

name: Suzanne Cowley Vienne Cowley address: 323 Grolyn St and (signature) city/state/zip: Kolie KAK 9 phone: 800024 4866024

Exxon Valdez Oil Spill Trustee Council 645 G Street Anchorage AK 99603

Dear Trustee Council,

Thank you for all you have done so far to protect fish and wildlife habitat from Prince William Sound to Kodiak.

Sincerely, name: Rygn Skau address: PO, Por 842 city/state/zip: Ked iok AK99615 phone: (907) 436

1997

Dear Trustee Council,

Thank you for all you have done so far to protect fish and wildlife habitat from Prince William Sound to Kodiak.

We need your help again. Please buy and protect available fish and wildlife habitat on north Afognak Island. In particular, please protect the valuable red, silver, and pink salmon fisheries in the Pauls and Laura Lakes ecosystem. Thank you

name: TEFF Pare 46 address: <u>120</u> 2922 city/state/zip: Konna Ar phone: 967-486-1740

Exxon Valdez Oil Spill Trustee Council 645 G Street Anchorage AK 99603

Dear Trustee Council,-

Thank you for all you have done so far to protect fish and

wildlife habitat from Prince William Sound to Kodiak.

Singerely name: SON address: (signature) city/state/zip; phone:



645 G Street

Anchorage AK 99603

Dear Trustee Council,

Thank you for all you have done so far to protect fish and wildlife habitat from Prince William Sound to Kodiak.

We need your help again. Please buy and protect available fish and wildlife habitat on north Afognak Island. In particular, please protect the valuable red, silver, and pink salmon fisheries in the Pauls and Laura Lakes ecosystem. Thank you.

Sincerely,

name: <u>famela K Miller</u> <u>Pamela Miller</u> address: <u>PO Box 101802</u> (signature) city/state/zip. <u>Anchorage AK</u>⁹¹⁵phone: <u>276-3337</u>

Exxon Valdez Oil Spill Trustee Council 645 G Street

Anchorage AK 99603

Dear Trustee Council,

a de la composición d

Thank you for all you have done so far to protect fish and wildlife habitat from Prince William Sound to Kodiak.

Sincerely. name: wrg JCHMEISCER address: Jox-(signature) city/state/zip: CODAK 79615 phone: 486 >417

Anchorage AK 99603

Dear Trustee Council,

Thank you for all you have done so far to protect fish and wildlife habitat from Prince William Sound to Kodiak.

We need your help again. Please buy and protect available fish and wildlife habitat on north Afognak Island. In particular, please protect the valuable red, silver, and pink salmon fisheries in the Pauls and Laura Lakes ecosystem. Thank you

 \mathcal{L}

Sincerely

phone: 4

Exxon Valdez Oil Spill Trustee Council

645 G Street

name:

address: Bo

city/state/zip: CODIAE

Anchorage AK 99603

Dear Trustee Council;

Thank you for all you have done so far to protect fish and wildlife habitat from Prince William Sound to Kodiak.

Sincerely name: address: (signature) city/state/z phone:

^{*} Dear Trustee Council,

Thank you for all you have done so far to protect fish and wildlife habitat from Prince William Sound to Kodiak.

We need your help again. Please buy and protect available fish and wildlife habitat on north Afognak Island. In particular, please protect the valuable red, silver, and pink salmon fisheries in the Pauls and Laura Lakes ecosystem. Thank you.

Sincerely name: address: signature phone: 6-llas city/state/zip:

Exxon Valdez Oil Spill Trustee Council 645 G Street Anchorage AK 99603

Dear Trustee Council,

Thank you for all you have done so far to protect fish and wildlife habitat from Prince William Sound to Kodiak.

Sincerely name: CHRISTI BELL address: 6711BABY BEAR DR (signature) phone: 907 349-9313 city/state/zip: ANCHORNE

د المعني المحالي المحا المحالي المحالي

Dear Trustee Council,

Thank you for all you have done so far to protect fish and wildlife habitat from Prince William Sound to Kodiak.

We need your help again. Please buy and protect available fish and wildlife habitat on north Afognak Island. In particular, please protect the valuable red, silver, and pink salmon fisheries in the Pauls and Laura Lakes ecosystem. Thank you

Sincerely,

name SUSAN KOCPEC Mai Kopaddress PO. Box 3610city/state/zip Kod alc, RIC phone <math>786-7077

Exxon Valdez Oil Spill Trustee Council

Dear Trustee Council,

Thank you for all you have done so far to protect fish and wildlife habitat from Prince William Sound to Kodiak.

Sincerely, name: 000 address: phone: -city/state/zip:



645 G Street Anchorage AK 99603

Dear Trustee Council,

Thank you for all you have done so far to protect fish and wildlife habitat from Prince William Sound to Kodiak.

We need your help again. Please buy and protect available fish and wildlife habitat on north Afognak Island. In particular, please protect the valuable red, silver, and pink salmon fisheries in the Pauls and Laura Lakes ecosystem. Thank you

Sincerely,

name: <u>Lenny Pec 4</u> address: <u>Box 447</u> city/state/zip: <u>Cod ACA</u> phone: <u>486-9453</u>

Exxon Valdez Oil Spill Trustee Council 645 G Street Anchorage AK 99603

Thank you for all you have done so far to protect fish and wildlife habitat from Prince William Sound to Kodiak.

Sincerely, name: Robert Carter Robert Carter address: P.O. Box 4411 (signature) city/state/zip: Kodiak AK phone: 486-3065

645 G.Street Anchorage AK 99603

Dear Trustee Council,

Thank you for all you have done so far to protect fish and wildlife habitat from Prince William Sound to Kodiak.

We need your help again. Please buy and protect available fish and wildlife habitat on north Afognak Island. In particular, please protect the valuable red, silver, and pink salmon fisheries in the Pauls and Laura Lakes ecosystem. Thank you

Sincerely,

name: Alice BA address: 817 Lower Mill Bay. city/state/zip: Kodiak phone:

Exxon Valdez Oil Spill Trustee Counci

Anchorage AK 99603

52.1

Dear Trustee Council,

Thank you for all you have done so far to protect fish and wildlife habitat from Prince William Sound to Kodiak.

Sincerely name: W.C address (signature phone: 90 city/state/zip:

645 G Street

Anchorage AK 99603

Dear Trustee Council,

Thank you for all you have done so far to protect fish and wildlife habitat from Prince William Sound to Kodiak.

We need your help again. Please buy and protect available fish and wildlife habitat on north Afognak Island. In particular, please protect the valuable red, silver, and pink salmon fisheries in the Pauls and Laura Lakes ecosystem. Thank you.

Sincerely, name: address: signature city/state/zip tohone

Exxon Valdez Oil Spill Trustee Council 645 G Street. Anchorage AK 99603

Dear Trustee Council,

Thank you for all you have done so far to protect fish and wildlife habitat from Prince William Sound to Kodiak.

Sincerety name: C. R. GAACOLICI address: <u>P.O. 2826</u> signature) city/state/zip: <u>fron AK</u> AK 986A 930 phone: 456

-Exxon Valdez Oil-Spill Trustee Council 645 G Street

Dear Trustee Council,

Anchorage AK 99603

Thank you for all you have done so far to protect fish and wildlife habitat from Prince William Sound to Kodiak.

We need your help again Please buy and protect available fish and wildlife habitat on north Afognak Island. In particular, please protect the valuable red, silver, and pink salmon fisheries in the Pauls and Laura Lakes ecosystem. Thank-you

Sincerel name: / lan K. hielen address: city/state/zip: Kodiak, AK 996/5 phone. 4/86-

Exxon Valdez Oil Spill Trustee Council 645 G Street Anchorage AK 99603

Dear Trustee Council,

Thank you for all you have done so far to protect fish and wildlife habitat from Prince William Sound to Kodiak.

We need your help again. Please buy and protect available fish and wildlife habitat on north Afognak Island. In particular, please protect the valuable red, silver, and pink salmon fisheries in the Pauls and Laura Lakes ecosystem. Thank you.

Sincerely, name: Herman HARTMAN \$11man address: 412 SAngent (signature) phone: 486-3855 city/state/zip: Kolink Ak 996/5

Dear Trustee Council,

city/state/zip/(0)

Thank you for all you have done so far to protect fish and wildlife habitat from Prince William Sound to Kodiak

We need your help again. Please buy and protect available fish and wildlife habitat on north Afognak Island. In particular, please protect the valuable red, silver, and pink salmon fisheries in the Pauls, and Laura Lakes ecosystem. Thank you.

Sincerely

phone: 487 4061

(signature)

Exxon Valdez Oil Spill Trustee Council 645 G Street -Anchorage AK 99603

Dear Trustee Council,

Thank you for all you have done so far to protect fish and wildlife habitat from Prince William Sound to Kodiak.

Sincerely, name: address: K.J. R city/state/zip: KuDvarc Gonone:

Dear Trustee Council,

Thank you for all you have done so far to protect fish and wildlife habitat from Prince William Sound to Kodiak.

We need your help again. Please buy and protect available fish and wildlife habitat on north Afognak Island. In particular, please protect the valuable red, silver, and pink salmon fisheries in the Pauls and Laura Lakes ecosystem. Thank you

Sincerely

name: Bors Cores

1999 - S.

address: <u>Po 19047/</u> (signature) city/state/zip/<u>op/AC</u> phone: <u>487406</u>

Exxon Valdez Oil Spill Trustee Council

645 G Street Anchorage AK 99603

Dear Trustee Council,

Thank you for all you have done so far to protect fish and wildlife habitat from Prince William Sound to Kodiak.

Sincerely, name: N address: (signature 20.15 city/state/zip: KODVANC AK 966phone: 49

Exxon Valdez Oil Spill Trustee Council 645 G Street

Anchorage AK 99603

Dear Trustee Council,

Thank you for all you have done so far to protect fish and wildlife habitat from Prince William Sound to Kodiak.

We need your help again. Please buy and protect available fish and wildlife habitat on north Afognak Island. In particular, please protect the valuable red, silver, and pink salmon fisheries in the Pauls and Laura Lakes ecosystem. Thank you

Sincerely

phone:

april 1

Exxon Valdez Oil Spill Trustee Council

name: Toene Waineck

address: POBOX 313 city/state/zip: Koduk AK

645 G Street -

Anchorage AK 99603

Dear Trustee Council,

Thank you for all you have done so far to protect fish and wildlife habitat from Prince William Sound to Kodiak.

Sincerely, name: in CrR (signature) address: AK 99415 phone: (907) 487 city/state/zip: Kodiek

Dear Trustee Council,

Thank you for all you have done so far to protect fish and wildlife habitat from Prince William Sound to Kodiak.

We need your help again Please buy and protect available fish and wildlife habitat on north Afognak Island. In particular, please protect the valuable red, silver, and pink salmon fisheries in the Pauls and Laura Lakes ecosystem. Thank you

city/state/zip KODIAK AK 19619 phone (10) 487-4469

(signature)

name: Kevin Open address: B Bet 192824

Exxon Valdez Oil Spill Trustee Council 645 G Street Anchorage AK 99603

Dear Trustee Council,

Thank you for all you have done so far to protect fish and wildlife habitat from Prince William Sound to Kodiak.

Sincerely, 11 hitre name: Whitney Denver address: 105C Fisherman Bend (signature) city/state/zip: 1Codiak, All 9961sphone: (907) 487-2457

Exxon Valdez Oil Spill Trustee Council 645 G Street

Anchorage AK 99603

Dear Trustee Council,

Thank you for all you have done so far to protect fish and wildlife habitat from Prince William Sound to Kodiak

We need your help again Please buy and protect available fish and wildlife habitat on north Afognak Island In particular, please protect the valuable red, silver, and pink salmon fisheries in the Pauls and Laura Lakes ecosystem. Thank you

name CHERYC MADOTAL Sincerely, addressto B x 84 city/state/zip: KLAS SALMARAIC phone. 246-382-V

Exxon Valdez Qil Spill Trustee Council 645 G Street

Anchorage AK 99603

Dear Trustee Council,

Thank you for all you have done so far to protect fish and wildlife habitat from Prince William Sound to Kodiak.

Sincerely, name: GARY DOB address: Ko gnature) city/state/zip: phone:



-Dear Trustee Council,

Thank you for all you have done so far to protect fish and wildlife habitat from Prince William Sound to Kodiak.

We need your help again. Please buy and protect available fish and wildlife habitat on north Afognak Island. In particular, please protect the valuable red, silver, and pink salmon fisheries in the Pauls and Laura Lakes ecosystem. Thank you

Sincerely. name: <u>Motalle Hansen</u> Uupstalle t address: <u>BOX 2673</u> (signature) city/state/zip: <u>KONLAK, AK</u> phone: (907) 4860-2

Exxon Valdez Oil Spill Trustee Council

645 G Street

1

Anchorage AK 99603

Dear Trustee Council,

Thank you for all you have done so far to protect fish and wildlife habitat from Prince William Sound to Kodiak.

Sincerely, name: (signature) address: phone: C city/state/zip:

Exxon Valdez Oil Spill Trustee Council 645 G Street

Anchorage AK 99603

Dear Trustee Council,

Thank you for all you have done so far to protect fish and wildlife habitat from Prince William Sound to Kodiak.

We need your help again. Please buy and protect available fish and wildlife habitat on north Afognak Island. In particular, please protect the valuable red, silver, and pink salmon fisheries in the Pauls and Laura Lakes ecosystem. Thank you.

Sincerely, name: address: YD. US phone: city/state/zip: Lo/ 487-212

Exxon Valdez Oil Spill Trustee Council 645 G Street Anchorage AK 99603

Dear Trustee Council,

Thank you for all you have done so far to protect fish and wildlife habitat from Prince William Sound to Kodiak.

name: IVI address: city/state/zip: KO

Sincerely, signature phone: 90° '06

645 G Street

Anchorage AK 99603

Dear Trustee Council,

Thank you for all you have done so far to protect fish and wildlife habitat from Prince William Sound to Kodiak.

We need your help again Please buy and protect available fish and wildlife habitat on north Afognak Island. In particular, please protect the valuable red, silver, and pink salmon fisheries in the Pauls and Laura Lakes ecosystem. Thank you

Sincerely

name: Down Werson Down Juren address: 20 Hill rest city/state/zip: Horlial, Heager phone: 486 4321

Exxon Valdez Oil Spill Trustee Council

645 G Street

Anchorage AK 99603

Dear Trustee Council,

Thank you for all you have done so far to protect fish and wildlife habitat from Prince William Sound to Kodiak.

Sincerely, SARL Ho la name: address 34 8921 (signature) phone: 436 - 37 7 city/state/zip: Kodick

Dear Trustee Council,

Thank you for all you have done so far to protect fish and wildlife habitat from Prince William Sound to Kodiak.

We need your help again. Please buy and protect available fish and wildlife habitat on north Afognak Island. In particular, please protect the valuable red, silver, and pink salmon fisheries in the Pauls and Laura Lakes ecosystem. Thank you.

Sincerely name: <u>PETER FREIER</u> <u>Pebe (spenature)</u> address: <u>P.O. BOX 84045</u> city/state/zip: <u>FB45 / A4 99708</u> phone: (907) 479-930/

Exxon Valdez Oil Spill Trustee Council

645 G Street

Anchorage AK 99603

Dear Trustee Council,

Thank you for all you have done so far to protect fish and wildlife habitat from Prince William Sound to Kodiak.

Sincerely,

nastin name: Apte (signature) address: 7 99615 phone: 907-487-2554 city/state/zip: Kodiak' All

Dear Trustee Council.

Thank you for all you have done so far to protect fish and wildlife habitat from Prince William Sound to Kodiak.

We need your help again. Please buy and protect available fish and wildlife habitat on north Afognak Island In particular, please protect the valuable red, silver, and pink salmon fisheries in the Pauls and Laura Lakes ecosystem. Thank you

Sincerely,

(signature)

name Jerald GARRCOTT address 739 S. Alyeska AJL phone: <u>487 - 9793</u> city/state/zip Kodiak AK

Exxon Valdez Oil Spill Trustee Council 645 G-Street Anchorage AK 99603

Dear Trustee Council,

館店

Thank you for all you have done so far to protect fish and wildlife habitat from Prince William Sound to Kodiak.

Sipeerely, name: J address: 805A (signature) city/state/zip: Kaliak AK 99415 phone (907)487-4448

Exxon Valdez Oil Spill Trustee Council 645 G Street

Anchorage AK-99603

Dear Trustee Council,

Thank you for all you have done so far to protect fish and wildlife habitat from Prince William Sound to Kodiak

We need your help again. Please buy and protect available fish and wildlife habitat on north Afognak Island. In particular, please protect the valuable red, silver, and pink salmon fisheries in the Pauls and Laura Lakes ecosystem. Thank you.

Sincerely, IONO

name: 1000 Winu S address: <u>805 A PT Sherman</u> (signature) city/state/zip: ***** Kediak <u>AK</u> phone: <u>487-4448</u>

Exxon Valdez Oil Spill Trustee Council-

645 G Street

Anchorage AK 99603-

Dear Trustee Council,

Thank you for all you have done so far to protect fish and wildlife habitat from Prince William Sound to Kodiak.

Sincerely name: James D. Churs (signature) address: 321 Moble phone: city/state/zip:

NF-1272 的动物-1

Dear Trustee Council,

Thank you for all you have done so far to protect fish and wildlife habitat from Prince William Sound to Kodiak.

We need your help again Please buy and protect available fish and wildlife habitat on north Afognak Island In particular, please protect the valuable red, silver, and pink salmon fisheries in the Pauls and Laura Lakes ecosystem. Thank you

Sincerely. name: address: (signature) city/state/zip://ww phone: 4

Exxon Valdez Oil Spill Trustee Council 645 G Street Anchorage AK 99603

Dear Trustee Council,

Thank you for all you have done so far to protect fish and wildlife habitat from Prince William Sound to Kodiak.

Sincerely, 7 andin name: James address: Box 1223 (signature) city/state/zip: Kodizk AK 996' Strone: 486 3360

645 G Street

Anchorage AK 99603

Dear Trustee Council,

Thank you for all you have done so far to protect fish and wildlife habitat from Prince William Sound to Kodiak.

We need your help again. Please buy and protect available fish and wildlife habitat on north Afognak Island. In particular, please protect the valuable red, silver, and pink salmon fisheries in the Pauls and Laura Lakes ecosystem. Thank you.

Sincerely,

name: RILEYCRITTEMDEN address: Potox 96 @l (signature) city/state/zip: Kod Ak AK99615 phone: 4864546

Exxon Valdez Oil Spill Trustee Council 645 G Street Anchorage AK 99603

Dear Trustee Council,

Thank you for all you have done so far to protect fish and wildlife habitat from Prince William Sound to Kodiak.

Sincerely, name: (ESLIE, (WATCOA address: PO BOX 2473 (signatur city/state/zip: KOD/A



645 G Street Anchorage AK 99603

Dear Trustee Council.

Thank you for all you have done so far to protect fish and wildlife habitat from Prince William Sound to Kodiak

We need your help again. Please buy and protect available fish and wildlife habitat on north Afognak Island. In particular, please protect the valuable red, silver, and pink salmon fisheries in the Pauls and Laura Lakes ecosystem. Thank you.

Sincerely,

name <u>Charles (lestinge</u> address: <u>1820/arch Sh C8</u> (signature) city/state/zip: <u>kodiak Ak 19665</u> phone <u>486-4229</u>

- Exxon Valdez Oil-Spill Trustee Council

645 G Street Anchorage AK 99603

Dear Trustee Council,

Thank you for all you have done so far to protect fish and wildlife habitat from Prince William Sound to Kodiak.

Sincerely, name: BAREY ALTEN HOF (signature) address: phone: 466 623 city/state/zip: CODA+



645 G Street Anchorage AK 99603

Dear Trustee Council,

Thank you for all you have done so far to protect fish and wildlife habitat from Prince William Sound to Kodiak.

We need your help again. Please buy and protect available fish and wildlife habitat on north Afognak Island. In particular, please protect the valuable red, silver, and pink salmon fisheries in the Pauls and Laura Lakes ecosystem. Thank you

Sincerely,

name: <u>SHURLES M BERNS</u> <u>SQ.008 M Beenc</u> address: <u>Pesz OFFICE Box UNAL</u> (signature) city/state/zip: <u>NoPIAN</u> <u>PLASEA</u> phone: <u>(907)</u> <u>UR6-5925</u>

Exxon Valdez Oil Spill Trustee Council 645 G Street Anchorage AK 99603

Dear Trustee Council,

Thank you for all you have done so far to protect fish and wildlife habitat from Prince William Sound to Kodiak.

We need your help again. Please buy and protect available fish and wildlife habitat on north Afognak Island. In particular, please protect the valuable red, silver, and pink salmon fisheries in the Pauls and Laura Lakes ecosystem. Thank you.

Sincerely, name: JAMES &, CAVETERE address: 3505 Woodland Park Drive (signature) city/state/zip: Anchorage, AK phone:

- -

Exxon Valdez Oil Spill Trustee Council 645 G Street

State of the state

Anchorage AK 99603

Dear Trustee Council,

Thank you for all you have done so far to protect fish and wildlife habitat from Prince William Sound to Kodiak.

We need your help again. Please buy and protect available fish and wildlife habitat on north Afognak Island. In particular, please protect the valuable red, silver, and pink salmon fisheries in the Pauls and Laura Lakes ecosystem. Thank you.

Sincerely,

phone: 486-64

MIKE SIROFCHUCK name address: KODIAK: ALASKA 99615 city/state/zip:

-Exxon Valdez Oil Spill Trustee Council

645 G Street Anchorage AK 99603

an monorago i ne 2200

Dear Trustee Council,

Thank you for all you have done so far to protect fish and wildlife habitat from Prince William Sound to Kodiak.

Sincerely, name: Linda Mc Cullova address: Box 13 (signature city/state/zip:K) deal AK 996/Sphone: 907 48



645 G Street Anchorage AK 99603

Dear Trustee Council,

Thank you for all you have done so far to protect fish and wildlife habitat from Prince William Sound to Kodiak.

We need your help again Please buy and protect available fish and wildlife habitat on north Afognak Island. In particular, please protect the valuable red, silver, and pink salmon fisheries in the Pauls and Laura Lakes ecosystem. Thank you.

Sincerely,

name: <u>SHARI DOTLE</u> address: <u>10843 Chinale</u> Dr city/state/zip: <u>Kolale AK 9966</u> phone: <u>487-4046</u>

Exxon Valdez Oil Spill Trustee Council 645 G Street Anchorage AK 99603

Dear Trustee Council,

Thank you for all you have done so far to protect fish and wildlife habitat from Prince William Sound to Kodiak.

Sincerely, Hame Tschersich name: address: 1423 (signature) 40 phone: (907 city/state/zip: K go 486 56

Governor Tony Knowles P.O. Box 110001 Juneau AK 99811

Dear Governor Knowles

Thank you for all your administration has done so far in the Exxon Valdez Oil Spill Trustee Council to protect fish and wildlife habitat.

We need your help again. Please ask the Trustee Council to buy and protect available fish and wildlife habitat on north Afognak Island In particular, please protect the valuable red, silver, and pink salmon fisheries in the Pauls and Laura Lakes ecosystem. Thank you

name: U address (signature) phone: city/state/zip:

Governor Tony Knowles P.O. Box 110001 Juneau AK 99811

Dear Governor Knowles

Thank you for all your administration has done so far in the Exxon Valdez Oil Spill Trustee Council to protect fish and wildlife habitat.

We need your help again. Please ask the Trustee Council to buy and protect available fish and wildlife habitat on north Afognak Island. In particular, please protect the valuable red, silver, and pink salmon fisheries in the Pauls and Laura Lakes ecosystem. Thank you.

Sincerely,

(signature)

name: STEVEN MCSYGE address: 501 A POLARIS AVE. phone: (907) 487-2328 city/state/zip: KODIAL, AL 99615

Governor Tony Knowles P.O. Box 110001 Juneau AK 99811

Dear Governor Knowles

Thank you for all your administration has done so far in the *Exxon Valdez* Oil Spill Trustee Council to protect fish and wildlife habitat.

We need your help again. Please ask the Trustee Council to buy and protect available fish and wildlife habitat on north Afognak Island. In particular, please protect the valuable red, silver, and pink salmon fisheries in the Pauls and Laura Lakes ecosystem. Thank you

Sincerely,

name: \underline{rodd} From \underline{rrdd} (signature) address: \underline{rod} (signature) city/state/zip: \underline{rod} (\underline{rrdd} (\underline{rrdd}) (\underline{rrdd} (\underline{rrdd}) (\underline{rrdd} (\underline{rrdd}) (\underline{rrdd} (\underline{rrdd}) (\underline{rrdd} (\underline{rrdd}) (\underline{rrdd} (\underline{rrdd} (\underline{rrdd} (\underline{rrdd}) (\underline{rrdd} (\underline{rrdd} (\underline{rrdd}) (\underline{rrdd} (\underline{rrdd} (\underline{rrdd} (\underline{rrdd}) (\underline{rrdd} ($\underline{rrdd$

Governor Tony Knowles P.O. Box 110001 Juneau AK 99811

Dear Governor Knowles

Thank you for all your administration has done so far in the *Exxon Valdez* Oil Spill Trustee Council to protect fish and wildlife habitat.

BA,

Sincerely, name: 12/12 FERRISSR (signature), address: 15 o X city/state/zip: KUJIHK AK phone: 486

Dear Trustee Council.

Thank you for all you have done so far to protect fish and wildlife habitat from Prince William Sound to Kodiak

They reading y

We need your help again Please buy and protect available fish and wildlife habitat on north Afognak Island. In particular, please protect the valuable red, silver, and pink salmon fisheries in the Pauls and Laura Lakes ecosystem. Thank you.

Sincerely

name <u>Pathicia Caroutte Vatruce Inrout</u> address <u>4349 midway A</u>ve (signature) city/state/zip: <u>GRANTS Pass</u> Or phone: (<u>541) 479-7830</u>

Governor Tony Knowles P.O. Box 110001 Juneau AK 99811 Dear Governor Knowles

Thank you for all your administration has done so far in the *Exxon Valdez* Oil Spill Trustee Council to protect fish and wildlife habitat.

Sincerely, name: address: 7225 (signature) city/state/zip: Mure WA 98000 phone: (206) 232-547

Governor Tony Knowles P.O. Box 1/10001 Juneau AK 99811.

Dear Governor Knowles

Thank you for all your administration has done so far in the *Exxon Valdez* Oil Spill Trustee Council to protect fish and wildlife habitat.

We need your help again. Please ask the Trustee Council to buy and protect available fish and wildlife habitat on north Afognak Island. In particular, please protect the valuable red, silver, and pink salmon fisheries in the Pauls and Laura gakes ecosystem. Thank you.

Sincerely,

name: Sykuin HILL address: <u>R.R. ⁴1</u> Vellere 1 (signature) city/state/zip. KUNENBURG ON phone: 613-537-26 CANADA KOCIRO

Governor Tony Knówles P.O. Box 110001 Juneau AK 99811

Dear Governor Knowles

Thank you for all your administration has done so far in the *Exxon Valdez* Oil Spill Trustee Council to protect fish and wildlife habitat.

Sincerely, name: JACK Donalde address: 1105 8Th S. (signature) phone: 206 - 171 city/state/zip: powords wor

Exxon Valdez Oil Spill Trustee Council 645 G Street

Anchorage AK 99603

Dear Trustee Council,

Thank you for all you have done so far to protect fish and wildlife habitat from Prince William Sound to Kodiak.

We need your help again. Please buy and protect available fish and wildlife habitat on north Afognak Island. In particular, please protect the valuable red, silver, and pink salmon fisheries in the Pauls and Laura Lakes ecosystem. Thank you

Sindere ED Hoff name: address: 1625 N. Mice Ave (signature)

city/state/zip Mia~: FL 33136phone (305) 374-5115

Exxon Valdez Oil Spill Trustee Council 645 G Street Anchorage AK 99603

Dear Trustee Council,

Thank you for all you have done so far to protect fish and wildlife habitat from Prince William Sound to Kodiak.

Sincerely, ach Bixoe name: Jack BISCUE address: Box 42 Torrey HILRd (signature) phone: 207 224 7565 city/state/zip: Jurner me 04282

Governor Tony Knowles P.O. Box 110001 Juneau AK 99811

Dear Governor Knowles

Thank you for all your administration has done so far in the *Exxon Valdez* Oil Spill Trustee Council to protect fish and wildlife habitat.

We need your help again. Please ask the Trustee Council to buy and protect available fish and wildlife habitat on north Afognak Island. In particular, please protect the valuable red, silver, and pink salmon fisheries in the Pauls and Laura Lakes ecosystem. Thank you.

Sincerely,

land name: • address: // city/state/zip: phone: 44

Governor Tony Knowles P.O. Box 110001 Juneau AK 99811

Dear Governor Knowles

Thank you for all your administration has done so far in the *Exxon Valdez* Oil Spill Trustee Council to protect fish and wildlife habitat.

Sincerely, name address: Qr (signature) city/state/zip: phone:

Governor Tony Knowles P.O. Box 1-10001 Juneau AK 99811

Dear Governor Knowles

Thank you for all your administration has done so far in the Exxon Valdez Oil Spill Trustee Council to protect fish and wildlife habitat.

We need your help again. Please ask the Trustee Council to buy and protect available fish and wildlife habitat on north Afognak Island. In particular, please protect the valuable red, silver, and pink salmon fisheries in the Pauls and Laura Lakes ecosystem. Thank you.

Sincerely,

name: The address: Roy 8530 city/state/zip Kochak AK99015 phone 486-5571

(signature)

Governor Tony Knowles P.O. Box 110001 Juneau AK 99811

Dear Governor Knowles

3

Thank you for all your administration has done so far in the Exxon Valdez Oil-Spill Trustee Council to protect fish and wildlife habitat.

We need your help again. Please ask the Trustee Council to buy and protect available fish and wildlife habitat on north Afognak Island. In particular, please protect the valuable red, silver, and pink salmon fisheries in the Pauls and Laura Lakes ecosystem. Thank you.

name: Ros Moercie address: 119 MADSEN (signature) city/state/zip: KODIAK AK 99611 phone: (907) 436-3634

Sincerely,

Governor Tony Knowles P.O. Box 110001 Juneau AK 99811

Dear Governor Knowles

Thank you for all your administration has done so far in the *Exxon Valdez* Oil Spill Trustee Council to protect fish and wildlife habitat.

We need your help again. Please ask the Trustee Council to buy and protect available fish and wildlife habitat on north Afognak Island. In particular, please protect the valuable red, silver, and pink salmon fisheries in the Pauls and Laura Lakes ecosystem. Thank you

Sincerely,

nam address: signature) city/state/zip: phone:

Governor Tony Knowles P.O. Box 110001

Juneau AK 99811

ŗ

Dear Governor Knowles

Thank you for all your administration has done so far in the *Exxon Valdez* Oil Spill Trustee Council to protect fish and wildlife habitat.

Sincerely, R. Sandi name: t ames address: Bux ノンンろ (signature) phone: (907 360 city/state/zip: (Codia)

Exxon Valdez Oil Spill Trustee Council 645 G Street

Anchorage AK 99603

Dear Trustee Council,

Thank you for all you have done so far to protect fish and wildlife habitat from Prince William Sound to Kodiak.

We need your help again Please buy and protect available fish and wildlife habitat on north Afognak Island In particular, please protect the valuable red, silver, and pink salmon fisheries in the Pauls and Laura Lakes ecosystem. Thank you

Sincerely,

name: <u>MARK THISSEN</u> address: <u>P.O. Box 42.65</u> city/state/zip: KoDIAK, AK 99615 phone: <u>(907) 486-2249</u>

Governor Tony Knowles P.O. Box 110001

Dear Governor Knowles

Thank you for all your administration has done so far in the Exxon Valdez Oil Spill Trustee Council to protect fish and wildlife habitat.

We need your help again. Please ask the Trustee Council to buy and protect available fish and wildlife habitat on north Afognak Island. In particular, please protect the valuable red, silver, and pink salmon fisheries in the Pauls and Laura Lakes ecosystem. Thank you.

Sincerely,

name: PANDY CANTER address: 3505 Woodland Parle Drive (signature) city/state/zip: Anchonage, AK phone: 907 9951

Dear Trustee Council,

Thank you for all you have done so far to protect fish and wildlife habitat from Prince William Sound to Kodiak.

We need your help again. Please buy and protect available fish and wildlife habitat on north Afognak Island. In particular, please protect the valuable red, silver, and pink salmon fisheries in the Pauls and Laura Lakes ecosystem. Thank you.

Sincerely. name: Pan clark CCLAN address: 49 Albatross (signature) phone: city/state/zip: 16 di Ch 4

Exxon Valdez Oil Spill Trustee Council 645 G Street Anchorage AK 99603

Dear Trustee Council,

Thank you for all you have done so far to protect fish and wildlife habitat from Prince William Sound to Kodiak.

Sincerely, name: tim (signature) address: phone: 482-22 7 city/state/zip:

1,41

Dear Trustee Council,

Thank you for all you have done so far to protect fish and wildlife habitat from Prince William Sound to Kodiak.

We need your help again. Please buy and protect available fish and wildlife habitat on north Afognak Island. In particular, please protect the valuable red, silver, and pink salmon fisheries in the Pauls and Laura Lakes ecosystem. Thank you.

Sincerely

name: $\underbrace{J:L \sim O_{in} l \circ \rho}_{address: \underbrace{4:4}, n. ; j: \circ \circ Rd} (signature)$ city/state/zip: $\underbrace{F \circ J: \circ e}_{AE} AE$ phone: $\underbrace{9 \circ 7 = 4.86 - 0.950}_{3.6}$

Exxon Valdez Oil Spill Trustee Council 645 G Street Anchorage AK 99603

Dear Trustee Council,

Thank you for all you have done so far to protect fish and wildlife habitat from Prince William Sound to Kodiak.

Sincerely, BethEDmlo name: Beth Dunlop (signature) address: 414 Mission Rd phone: 907-486-0950 city/state/zip: Kodiak, AK 996"

Exxon Valdez Oil Spill Trustee Counc 645 G Street

Anchorage AK 99603

Dear Trustee Council,

Thank you for all you have done so far to protect fish and wildlife habitat from Prince William Sound to Kodiak.

We need your help again. Please buy and protect available fish and wildlife habitat on north Afognak Island. In particular, please protect the valuable red, silver, and pink salmon fisheries in the Pauls and Laura Lakes ecosystem. Thank you

Sincerely,

name: <u>Hwy Knoke</u> address: <u>1940 mac not Dr</u>. (signature) city/state/zip: <u>Kudiok /Ak/99(e</u>15 phone(<u>907)484-4199</u>

Exxon Valdez Oil Spill Trustee Council 645 G Street Anchorage AK 99603

Dear Trustee Council,

Thank you for all you have done so far to protect fish and wildlife habitat from Prince William Sound to Kodiak.

Sincerely. name: R.w. Abiles address: i Parks Circle (signature) city/state/zip: Kodich. Ak 99615 phone: 907-487-2393

Dear Trustee Council,

Thank you for all you have done so far to protect fish and wildlife habitat from Prince William Sound to Kodiak.

We need your help again. Please buy and protect available fish and wildlife habitat on north Afognak Island. In particular, please protect the valuable red, silver, and pink salmon fisheries in the Pauls and Laura Lakes ecosystem. Thank you.

Sincerely,

name Fran Kelso Shamesty address: <u>POBOX</u> 4 99644 (signature) city/state/zip: OUZINKIC; AK phone: (907) 680

Exxon Valdez Oil Spill Trustee Council 645 G Street Anchorage AK 99603

Dear Trustee Council,

Thank you for all you have done so far to protect fish and wildlife habitat from Prince William Sound to Kodiak.

Sincerely name: Lava hourin address: 1310 Macken (signature) city/state/zip: Kodiak 9265 phone: 207-486-506

Exxon Valdez Oil Spill Trustee Council 645 G Street

- Anchorage AK 99603

Dear Trustee Council,

Thank you for all you have done so far to protect fish and wildlife habitat from Prince William Sound to Kodiak.

We need your help again. Please buy and protect available fish and wildlife habitat on north Afognak Island. In particular, please protect the valuable red, silver, and pink salmon fisheries in the Pauls and Laura Lakes ecosystem. Thank you.

Sincerely

name: address: 1713 mission city/state/zip: Codin

(signature) 86 447 phone:

Exxon Valdez Oil Spill Trustee Council 645 G Street Anchorage AK 99603

Dear Trustee Council,

Thank you for all you have done so far to protect fish and wildlife habitat from Prince William Sound to Kodiak.

Sincerely, name: (signature) address: ZO 0718 city/state/zip: Kodia phone: 9910

Exxon Valdez Oil Spill Trustee Council 645 G Street

Anchorage AK 99603

Dear Trustee Council,

Thank you for all you have done so far to protect fish and wildlife habitat from Prince William Sound to Kodiak.

We need your help again. Please buy and protect available fish and wildlife habitat on north Afognak Island. In particular, please protect the valuable red, silver, and pink salmon fisheries in the Pauls and Laura Lakes ecosystem. Thank you

Sincerely,

name: <u>Corre Cea (Jey</u> address: <u>8/5 A Laki Locuse</u> city/state/zip: <u>Fodiak AK 996/Sphone</u>: <u>487</u>mine Cenila (signature)

Exxon Valdez Oil Spill Trustee Council 645 G Street Anchorage AK 99603

Dear Trustee Council,

Thank you for all you have done so far to protect fish and wildlife habitat from Prince William Sound to Kodiak.

Sincerely, luclith L. Olsen name: address: P.O. RAY 3455 (signature) city/state/zip: Kodio phone: 486

Exxon Valdez Oil Spill Trustee Council 645 G Street Anchorage AK 99603 مەن بىر مەن يەن يەن . مەن بىر مەن يەن يەن

Dear Trustee Council,

Thank you for all you have done so far to protect fish and wildlife habitat from Prince William Sound to Kodiak.

We need your help again. Please buy and protect available fish and wildlife habitat on north Afognak Island. In particular, please protect the valuable red, silver, and pink salmon fisheries in the Pauls and Laura Lakes ecosystem. Thank you.

Sincerely,

name: Rob Marice Roberts (signature) address: 1119 MaDSEN city/state/zip: Koduk, AK 996/T phone: (907) 486-3634

Exxon Valdez Oil Spill Trustee Council 645 G Street Anchorage AK 99603 Dear Trustee Council,

Thank you for all you have done so far to protect fish and wildlife habitat from Prince William Sound to Kodiak.

Sincerely name: CARL CEA (signature) address: 815 A LAKE city/state/zip: 160=AK, AK, 99615 phone: 487-2230

Dear Trustee Council,

Thank you for all you have done so far to protect fish and wildlife habitat from Prince William Sound to Kodiak.

We need your help again Please buy and protect available fish and wildlife habitat on north Afognak Island. In particular, please protect the valuable red, silver, and pink salmon fisheries in the Pauls and Laura Lakes ecosystem. Thank you

Sincerely,

name <u>hris Benon</u> <u>Guilletto</u> address <u>1004 Fisher Beno</u> (signature) city/state/zip: <u>Kuzec, Ac-79415</u> phone: <u>487-1351</u>

Exxon Valdez Oil Spill Trustee Council 645 G Street Anchorage AK 99603

Dear Trustee Council,

Thank you for all you have done so far to protect fish and wildlife habitat from Prince William Sound to Kodiak.

Sincerely, name Konell K. Kalumikuskinball (signature) phone 207 4 2 - / 152 address: box city/state/zip: Kndi

Dear Trustee Council,

Thank you for all you have done so far to protect fish and wildlife habitat from Prince William Sound to Kodiak

We need your help again Please buy and protect available fish and wildlife habitat on north Afognak Island. In particular, please protect the valuable red, silver, and pink salmon fisheries in the Pauls and Laura Lakes ecosystem. Thank you.

Sincerely

name: <u>Ynn Olson</u> <u>Xum Olson</u> address: <u>P.O. Boc 4436</u> city/state/zip.<u>KoQ cotz</u> phone: <u>487-4991 oxt</u> 28

Exxon Valdez Oil Spill Trustee Council 645 G Street Anchorage AK 99603

Dear Trustee Council,

Thank you for all you have done so far to protect fish and wildlife habitat from Prince William Sound to Kodiak.

Sincerely. Berns name: address: ' AKE LOUISE (signature) phone: (907 city/state/zip: KODiA K 99615

Exxon Valdez Oil Spill Trustee Council

Anchorage AK 99603

Dear Trustee Council,

Thank you for all you have done so far to protect fish and wildlife habitat from Prince William Sound to Kodiak.

We need your help again. Please buy and protect available fish and wildlife habitat on north Afognak Island. In particular, please protect the valuable red, silver, and pink salmon fisheries in the Pauls and Laura Lakes ecosystem. Thank you

Sincerely

signature)

phone: 907 488 - 582K

Exxon Valdez Oil Spill Trustee Council 645 G Street Anchorage AK 99603

Dear Trustee Council,

name: / 1x150nn

city/state/zip: Kodia

address:

Thank you for all you have done so far to protect fish and wildlife habitat from Prince William Sound to Kodiak.

Sincerely. names address: 12205 Shonewood Dra (signature) 58146 phone: 206 - 431 city/state/zip: Scattle



Dear Trustee Council,

Thank you for all you have done so far to protect fish and wildlife habitat from Prince William Sound to Kodiak.

We need your help again. Please buy and protect available fish and wildlife habitat on north Afognak Island. In particular, please protect the valuable red, silver, and pink salmon fisheries in the Pauls and Laura Lakes ecosystem. Thank you.

sincerely, name: <u>Crite Worton</u> address: <u>Po Box 1614</u> city/state/zip: <u>Coducic Ar</u> phone: <u>Po 7 486 - 1927</u> <u>99615</u>

Exxon Valdez Oil Spill Trustee Cours 645 G Street Anchorage AK 99603

Dear Trustee Council,

Thank you for all you have done so far to protect fish and wildlife habitat from Prince William Sound to Kodiak.

We need your help again. Please buy and protect available fish and wildlife habitat on north Afognak Island. In particular, please protect the valuable red, silver, and pink salmon fisheries in the Pauls and Laura Lakes ecosystem. Thank you.

Sincerely, name: $A = \frac{1.5}{5} = \frac{5}{5} = \frac{2.5}{5} = \frac{2.5}{5} = \frac{5}{5} = \frac{5}{5$



Dear Trustee Council,

Thank you for all you have done so far to protect fish and wildlife habitat from Prince William Sound to Kodiak

We need your help again Please buy and protect available fish and wildlife habitat on north Afognak Island. In particular, please protect the valuable red, silver, and pink salmon fisheries in the Pauls and Laura Lakes ecosystem. Thank you

Sincerely

Daray Guyant name: address 209 B Lighthouse signature city/state/zip: Kodigk AK 99615 phone

Exxon Valdez Oil Spill Trustee Council 645 G Street Anchorage AK 99603

Dear Trustee Council,

Thank you for all you have done so far to protect fish and wildlife habitat from Prince William Sound to Kodiak.

Sincerely Charlie Meretall name: address: D. Bo signature) city/state/zip: Ka (a) (hotone:

Dear Trustee Council,

Thank you for all you have done so far to protect fish and wildlife habitat from Prince William Sound to Kodiak

We need your help again. Please buy and protect available fish and wildlife habitat on north Afognak Island In particular, please protect the valuable red, silver, and pink salmon fisheries in the Pauls and Laura Lakes ecosystem. Thank you.

Sincerely,

name: David L Wag	ver (Q 20	
address: P.O. Box 759		(sign	ature)
city/state/zip: KODIAL, AL	299615 phone:	207-486	- 2669

Exxon Valdez Oil Spill Trustee Counci 645 G Street Anchorage AK 99603

Dear Trustee Council,

Thank you for all you have done so far to protect fish and wildlife habitat from Prince William Sound to Kodiak.

Sincerely, ICHART name: (address 0 Box 2701 99615 phone: 907-486 4 city/state/zip: For

Dear Trustee Council,

Thank you for all you have done so far to protect fish and wildlife habitat from Prince William Sound to Kodiak

We need your help again. Please buy and protect available fish and wildlife habitat on north Afognak Island. In particular, please protect the valuable red, silver, and pink salmon fisheries in the Pauls and Laura Lakes ecosystem. Thank you.

name KARL HELLBEZG address: Po 30x 190092 city/state/zip: Koruk ar phone: 487-937<

Sincerely, (signature)

Exxon Valdez Oil Spill Trustee Council 645 G Street Anchorage AK 99603

Dear Trustee Council,

Thank you for all you have done so far to protect fish and wildlife habitat from Prince William Sound to Kodiak.

Sincerely, name: N (signature) address: phohe: city/state/zip: KUNIAK 99615

Dear Trustee Council,

Thank you for all you have done so far to protect fish and wildlife habitat from Prince William Sound to Kodiak.

We need your help again. Please buy and protect available fish and wildlife habitat on north Afognak Island. In particular, please protect the valuable red, silver, and pink salmon fisheries in the Pauls and Laura Lakes ecosystem. Thank you.

Sincerely,

Pindo Men address: L (signature) Bry AL phone: 843 city/state/zip:

Exxon Valdez Oil Spill Trustee Council 645 G Street Anchorage-AK 99603

Dear Trustee Council,

Thank you for all you have done so far to protect fish and wildlife habitat from Prince William Sound to Kodiak.

+ Waterfall airsa

Sincerely, name: Koger (signature) address: 23 Ο. city/state/zip:

Dear Trustee Council,

Thank you for all you have done so far to protect fish and wildlife habitat from Prince William Sound to Kodiak.

We need your help again. Please buy and protect available fish and wildlife habitat on north Afognak Island. In particular, please protect the valuable red, silver, and pink salmon fisheries in the Pauls and Laura Lakes ecosystem. Thank you

Sincerely,

name: TENA Brune address: 2543 MonashKa city/state/zip/coduale,AK phone. 486-4616

Exxon Valdez Oil Spill Trustee Council 645 G Street Anchorage AK 99603

Dear Trustee Council,

Thank you for all you have done so far to protect fish and wildlife habitat from Prince William Sound to Kodiak.

Sincerely name: (address: signature) city/state/zip: /contiste A 1/1) phone:

Dear Trustee Council,

Thank you for all you have done so far to protect fish and wildlife habitat from Prince William Sound to Kodiak.

We need your help again. Please buy and protect available fish and wildlife habitat on north Afognak Island. In particular, please protect the valuable red, silver, and pink salmon fisheries in the Pauls and Laura Lakes ecosystem. Thank you.

Sincerely, name: ELINOR Pour RAMOS address: Bux 3089 (signature) city/state/zip: KORAK, AK-99615 phone: 486-6152

Exxon Valdez Oil Spill Trustee Counci 645 G Street Anchorage AK 99603

Dear Trustee Council,

Thank you for all you have done so far to protect fish and wildlife habitat from Prince William Sound to Kodiak.

Sincerely, James Brune name: address: 2543 Mongshka (signature) phone? 48 4616 city/state/zip: floo 6

Dear Trustee Council,

Thank you for all you have done so far to protect fish and wildlife habitat from Prince William Sound to Kodiak.

We need your help again. Please buy and protect available fish and wildlife habitat on north Afognak Island. In particular, please protect the valuable red, silver, and pink salmon fisheries in the Pauls and Laura Lakes ecosystem. Thank you

Sincerely,

phone: 235-534

(signature)

Exxon Valdez-Oil Spill Trustee Council. 645 G Street

name <u>Chuck Pinkerton</u> address <u>125E. Pioneer</u> city/state/zip: <u>Homer AK</u>, phone:

Anchorage AK 99603

Participan Service

Dear Trustee Council,

Thank you for all you have done so far to protect fish and wildlife habitat from Prince William Sound to Kodiak.

Sincerely name: 1 cm Ynsu (signature) address: 1657phone: 486. Vod city/state/zip:

Exxon Valdez Oil Spill Trustee Courcit 645 G Street

Anchorage AK 99603

Dear Trustee Council,

Thank you for all you have done so far to protect fish and wildlife habitat from Prince William Sound to Kodiak

We need your help again Please buy and protect available fish and wildlife habitat on north Afognak Island. In particular, please protect the valuable red, silver, and pink salmon fisheries in the Pauls and Laura Lakes ecosystem. Thank you.

Sincerely,

name: JOE R BEreskilly address: PO Box 52 Joe R Berete (signature) city/state/zip: UN/A/ASKA.A/C phone 907 561-1395

Exxon Valdez Oil Spill Trustee Council 645 G Street Anchorage AK 99603

Dear Trustee Council,

Thank you for all you have done so far to protect fish and wildlife habitat from Prince William Sound to Kodiak.

We need your help again. Please buy and protect available fish and wildlife habitat on north Afognak Island. In particular, please protect the valuable red, silver, and pink salmon fisheries in the Pauls and Laura Lakes ecosystem. Thank you.

Sincerely,

(signature)

907-487-227

address: 740-F Alveska Dr. city/state/zip: Kodiak AK 99615 phone: ____

name: Mark Crocker

Dear Trustee Council,

Thank you for all you have done so far to protect fish and wildlife habitat from Prince William Sound to Kodiak

We need your help again. Please buy and protect available fish and wildlife habitat on north Afognak Island. In particular, please protect the valuable red, silver, and pink salmon fisheries in the Pauls and Laura Lakes ecosystem. Thank you.

Sincerely,

name: Manter Williams Marta Will address: Hatel 414 Milson 28 (signature) city/state/zip: 10 Lick 14, 99615 phone: (907) 416 - 9495

Exxon Valdez Oil Spill Trustee Council 645 G Street Anchorage AK 99603

Dear Trustee Council,

いいたという

Thank you for all you have done so far to protect fish and wildlife habitat from Prince William Sound to Kodiak.

Sincerely, this name: Michael Green address: 3527 Woodland Dr (signature) city/state/zip: Kodiak Ak 1965 phone: 186-1796

Dear Trustee Council,

Thank you for all you have done so far to protect fish and wildlife habitat from Prince William Sound to Kodiak.

We need your help again. Please buy and protect available fish and wildlife habitat on north Afognak Island. In particular, please protect the valuable red, silver, and pink salmon fisheries in the Pauls and Laura Lakes ecosystem. Thank you

Sincerely,

name: DANIEL RITHOM address: 3201 Spruce Cape Rd (signature) city/state/zip: Kod/AK 99615 phone: 446-9465

Exxon Valdez Oil Spill Trustee Council

645 G Street Anchorage AK 99603

name:

address: POB

city/state/zip: ~

Dear Trustee Council.

They have far all a last

Thank you for all you have done so far to protect fish and wildlife habitat from Prince William Sound to Kodiak.

We need your help again. Please buy and protect available fish and wildlife habitat on north Afognak Island. In particular, please protect the valuable red, silver, and pink salmon fisheries in the Pauls and Laura Lakes ecosystem. Thank you.

Sincerely,

phone:

(signature)

Dear Trustee Council,

Thank you for all you have done so far to protect fish and wildlife habitat from Prince William Sound to Kodiak

We need your help agains Please buy and protect available tish and wildlife habitation north Afognak Isla In particular, please protect the valuable red, silver, and pink salmon 5 sheries in the Pauls and Laura Lakes ecosystem. Thank you

Sincerely,

name: <u>Shannan Rossell</u> <u>Shamon Min</u> address: <u>200 W. (low (crole</u> city/state/zip. <u>Kodak, Ak. 99615</u> phone: <u>(907)</u> 482-1952

Exxon Valdez Oil Spill Trustee Council 645 G Street Anchorage AK 99603

Dear Trustee Council

We need your help again thease buy and protect available fish and wildlife habitation north Afognak Island. In particular, please protect the valuable red, silver, and pink salmon fisheries in the Pauls and Laura Lakes ecosystem. Thank you

name <u>Todel KimBall</u>

address <u>P. Rec. 1429</u> (signature) city/state/zip <u>Kaula K All 986/s</u>thone (<u>707</u>) 1486-105-8

Dear Trustee Council,

Thank you for all you have done so far to protect fish and wildlife habitat from Prince William Sound to Kodiak

We need your help again. Please buy and protect available fish and wildlife habitat on north Afognak Island. In particular, please protect the valuable red, silver, and pink salmon fisheries in the Pauls and Laura Lakes ecosystem. Thank you.

Sincerely,

Steve Achro name: Steve Schrot (signature) address: Box 1614 city/state/zip: Kodiak Ale 19615 phone: 486-1927

Exxon Valdez Oil Spill Trustee Council 645 G Street Anchorage AK 99603

Dear Trustee Council,

Thank you for all you have done so far to protect fish and wildlife habitat from Prince William Sound to Kodiak.

Sincerely, name: riscolla address: 13 115 city/state/zip: 100 phone:

R- 2-97 WED 10:17

9074867655

KODIAK SEINERS ASSOCIATION P.O. Box 2399 Kodiak, Alaska 99615 Phone 907/486-4686 Fax 907/486-7655

April 1, 1997

Exxon Valdez Oil Spill Trustee Council 645 G Street, Suite 401 Anchorage, Alaska 99501-3451

Dear Sirs:

A disaster of great proportion is scheduled to happen this coming spring--the logging of the Paul's Lake and Laura Lake drainage on Afognak Island. This portion of Afognak is one of the most productive and critical habitats on the island. It is a main producer of red, silver, and pink salmon, for sport and commercial fishermen. The north end of Afognak is the most prolific producer of wildlife and fish, (both fresh and saltwater) of the whole Northern islands.

I have lived on Afognak at different times, and on all coasts of the island and can personally attest to the uniqueness of the north side of Afognak.

The "jewel" of the island is the Red Lake/Red Peak area in the northwest corner. This small piece stretches from Blue Fox Bay to Waterfall Bay. This area is also different from all other portions of the island. There is abundant salmon habitat as well as the largest herd of elk and the largest concentration of the sea otter habitat.

This area supports the northern and westernmost single species stand or monoculture of old growth forest. As you know, old growth forests are being logged at an exponential rate. This makes this piece of land uniquely qualified to receive your most special attention. To date, the Council has exercised its protection of this unique part of Alaska well, but there is one tract left which requires immediate protection--the north section of Afognak.

Kodiak Seiners Association urges you to not let this opportunity pass.

Sincerely, uner :

Bruce Schactler ~

cc: Governor Tony Knowles

Please milinde in the broken with the "blue cards" the "blue cards" the thember Eric

We the undersigned support purchase of key parcels of private property from willing sellers on the Homer Spit and in Beluga Slough by the Exxon Valdez Oil Spill Trustee Council in order to preserve important wildlife habitat for spill-injured species that is used and viewed by thousands of Alaskan residents and visitors each year.

Name (Signature)	Name (Print)	Address	Phone Number
AK HANDICRAF	15	4606 Home Sp	it Rd 235.0712
to the	Tom Latimer	Box 15025 Fritz	Crk 235-5541
and in	Steve White	38 98 VIRINIA St #22	Seattle 201-269-0569
Mixing 2	Schliz, your	16310 Kinssury A	41605gC 807-3451340
Willing Butts	Willian F. Blatt	Le 1811 Creant Ori	e Anchen 561-6811
Sicanherache	s succinetle	almes 1065 Lar	109415 2358922
Bandlor i K Hellowicz	- Sandrask YI	1000000 PO-189	Nomer At. 235-4204
Cindi Clirick	CINDI ELERI	ICK POP 1814	·· -· 235-6884
Daw Echot	David Ecker	+ HOU 9314 A	Falmer Ak 1245-4471
Lakh. or	HEIDI RITO	OES BIX 175 HOM	-
Kollero Sallert Chin			5 51Kotha 262-5256
	relutie A Davis	▲ 1 1 1 1 1 1 1 1 1 1 1 1 1 1 1 1 1 1 1	
Wiele I With	as iv. J. HUTCH	INSON BX258	SULDON'T 267-5756
Cindar Magini		where 63064 Skyling	
the for	CLAUD, O		HomEIZ 235 2107
Ruthe Bauma	212		
Valder Vetu	che 1/ALDIA	Zi=Werks BXIN3	73 F.C. AK 235-3669
RV.OV	Riphie (A	regestive Honer (0647
RAL DECK	- Kose I		nivien 29603
Mary C. Dehise	W Mary E. Sch		er Ave Homer 99603
BarbaroDout			5297 Frdz Creek 235-4065
Annie Donee	LAURIED LYL	, , , , , , , , , , , , , , , , , , , ,	
MARIEN / Land	Jones Mary		
Jaca & Dain	Liza Davis	P.0, Boy 2.	
Son m/lation	Jon M Peterso	le e	
Maltie Bymus	1.1 · · · · · · · · · · · · · · · · · ·		y Anchorage 99515
WH XIL		ELLAR POBOX ZNZ	STERLIN 99672
Danet Caniel.	JanetKGAR		
			0 Homer Alaska 99603

We the undersigned support purchase of key parcels of private property from willing sellers on the Homer Spit and in Beluga Slough by the Exxon Valdez Oil Spill Trustee Council in order to preserve important wildlife habitat for spill-injured species that is used and viewed by thousands of Alaskan residents and visitors each year.

Name (Signature) Name (Print) Address Phone Number ver Van Pattan Box 267 Home 235-8316 542 150x POROX 2994 Home 235-6262 line Home 684 6038XA The DAISY LEE BITTER BN 237 29603 Kathy Steben 3665A Ban Homes , AR $K.\omega$ VO DEX 1281 ulor omer, Ak 99603 Putingto HumerAL 99603 P.U. Box 1868 Michell Braw Sallin 199669 VIX & the the SFATTLE WA 98122-6416 412-36ª AVE) R Box 2816 Soldota 99669 262-4965 IC RUDADES Box 2397 HOMER SILWS 106 W BUNNELL Home A. AK 99653 KURT HO 40015 Waterman Rd. HowerAK 92603 POBOX2296 Homer AK 99603 ards HomenAL 99603 305 9963-638 151 200 9,9603 Kov 1448 140 Can Patrici 1/210nc Box 1498 99603 Homer PO BOX 1124 Honer Newby. 9963 AGOLA Ar 996023 Same BEIS 6 MATZLANN AK 99669 ñc. MARTHA WYCKOPF- BYRNE 1100 E Newton Sr Seattle WA 98102 MICHAR YOJAKOWSKI 3099 KACHEMAK DR. Homoe A. 916 53135 MK Neil (Yn Rd Hony AK4. Karla, Freeman

We the undersigned support purchase of key parcels of private property from willing sellers on the Homer Spit and in Beluga Slough by the Exxon Valdez Oil Spill Trustee Council in order to preserve important wildlife habitat for spill-injured species that is used and viewed by thousands of Alaskan residents and visitors each year.

Name (Signature)	Name (Print)	Address	Phone Number
Kayle li fin	Parislas A.L	1 en 7665 Ba	Walters (ton 36 18
Tail tailing ab	FRAN MACAMP	TIL BYX 3	235-5593
La wathing	LAURA Brook		
Att Matthew	PAT MATTICE	S PU BAR 3	11 - 3772
Thomas in fusing	Tomas W. Bush	ck 18734 M/m F	Your Cir Myc. 345-0005
harl butter	Kan Stolt-fre	<u>NO 15043</u> P.Q. Baz 331	FC 91603 235-7578 2. Hover 235-8131
"Iller Rather	Melisscia James Dolo		Benuclikis *1 235-5379 h.clusch 235-6517
Alpinkrolla (Thatis Stick	K. JAMAN FOLIOL Charles E.S	i roeassi	05 Sterling 260-4958 3713 Howen 235-1349
Ina F. Tudy	Una F. Tuc	k 1822 G	udy Low Ly. 563-2532
THU WHOLENIN	EL LYNN MAR		76 fimility 25-5766

We the undersigned support purchase of key parcels of private property from willing sellers on the Homer Spit and in Beluga Slough by the Exxon Valdez Oil Spill Trustee Council in order to preserve important wildlife habitat for spill-injured species that is used and viewed by thousands of Alaskan residents and visitors each year.

Phone Number 2487353 Name (Signature) Address Name (Print) Helenetciner PD Bor 240584 Anch 4 K 99514 YO dina PO BOX 67/002 CHUGAK MARKA e 277 060 VIDT orbus 509 Sterling 6452 Lorrene -849 Benson View POB Tr SHING RIDO Recik c tlopness 99603-235667 r. Pò 11.28 .

We the undersigned support purchase of key parcels of private property from willing sellers on the Homer Spit and in Beluga Slough by the Exxon Valdez Oil Spill Trustee Council in order to preserve important wildlife habitat for spill-injured species that is used and viewed by thousands of Alaskan residents and visitors each year.

	Name (Signature)	Name (Print)	Address	Phone Number
(i	- Alt	Barre HARdeler	Box 5 75	235-2501
L.	Elise	Ed Berg Pol	Box 2608 Soldother	262-5026
	art and	DOB HATAN	630 acequirion	
	ah Stech (any Scoolies	100 2777 10 By Days	235-8485
•	Same li Alah	Susan Derlember	AU PAX 2304	724-7(9)
_	Ray	hauric Cozisele	12220 Sky way Dr	-Amal 99515 3498677
į	amara fletch	her Tamara Flet	ther Box 575	5 2561
	Hans Sapon	By 221 4000	the 91603	
L	Auntari	John (Sillespine	flat 6 (SKe View	19987G
[ton Bollen		CH P.D. B 342	Λ ($-$
•	frie who	Pexter Mich	0305 100ds har	1vel \$224-5372
	VICKI SCHIZADO	HAN Ghicad US	- BC1511 Seu 9	HOMER
	Thurm	MIKE SIR	- 105105-51	A
	thank the.	John Whitfild		Hime
	Marie Midian	Marie Herdeder	7 HC 107.20X1	219 Anchor Pt. 99556
	Nancy S Wainun	nto-Nancy Warner	int 13030 Buck	
	5-Artal	Kichin JTKOSE	Duiz B. 1282	From Ar 93602
	- Signa Jeske	<u>ى بې او د الله الله د الله مار او </u>		
	Carylong Ra			terka judi 91516
	med Dilula	- JAREO'JChu	Hộr	Bix)080 WAYLLA,4K
	IN'L JONITON	M. & Jehn	171 M VE	234 - (37 - 7 - 7)
	Tamana Beinet	, ,		235-6834 2356057
	y cline truly	DAULO VACESCIY	B0+2895	
	<u>¥</u>			

We the undersigned support purchase of key parcels of private property from willing sellers on the Homer Spit and in Beluga Slough by the Exxon Valdez Oil Spill Trustee Council in order to preserve important wildlife habitat for spill-injured species that is used and viewed by thousands of Alaskan residents and visitors each year.

Name (Signature) Name (Print) Address Phone Number lak: Gheen -0595 GX75-16:47 Morelli 593 Covels 2846 B7185W. THOMAS RO 6910 SCHMIN P.O. Lox 1842 Homer. AK. no Phone tman . C PAROXAZZA HOMOFAV 8937 an Schumacher POBORZZEZ Howier Ak 8937 POBOX 1233 Homer AK 99603 beran uen 99603 E. CALOWELL BH 2308 235 21H Pa Brx 2132 Homes 99603 Klock No phone

Homer Spit / Beluga Slough Protection Project We the undersigned support purchase of key parcels of private property from willing sellers on the Homer Spit and in Beluga Slough by the Exxon Valdez Oil Spill Trustee Council in order to preserve important wildlife habitat for spill-injured species that is used and viewed by thousands of Alaskan residents and visitors each year.

Name (Signature)	Name (Print)	Address	Phone Number
Juli Schoe	- John W. Sch.	ocn 12640 Lupi	- R& Anciasis 345-7894
Augunaled Atticted		WELLE 169 WELLE 168	E BAYVIEL TRAVIER 7960
		16356L 5779	
- Recencer	- Kanken		AS Flured Ave Homes Paulo
Junio Force	1		85 Box 9297 Each River 694-54:
MAR ALIA		Down B. Hand	Part 1 7 1 1 1 1 1 1 1 1 1 1 1 1 1 1 1 1 1
ant-	Jathurs		X 202 STERLIM AK 99672 262,495
natha summer	Nathan SE	POBC POBC	× 102264 Anchorage, AK, 995102438
Merch butto	NARK Lut		(Sewara 99664 224 5312
timente & With	Kenneth R.		81743 Frylant AK 475-454
to ennel		ERLEIN 1627	
ARRITE 1	, Brice Balle	- HCBT	Box 9247 Engle Kin 98577 614-543
Ben & Mitchel	1 BenGI		IE ADNOOR HOW 235 830
Janne And A) Dianne A	nclevson 875	50 N Douglus they Junear 586 3424
and suit		Atz Box	266 Horen 99603 235-4207
Int. mat	. John L. H	lartin Bux 32	83 House 9403 235-6546
(DRUSPUU)	ASOK KALLI	MULTOCK	12x 1622 1101111 235-2
TINCK	MARI JAMIESU	N FO 12× 142	
C. C. L. Litt	······································		796. Horeion (4. Homer- 0614
THE MAN	Laurie		12×3713 46 nor AK 97603 2354
and the feature		Our I	
			· · · · · · · · · · · · · · · · · · ·
·			

We the undersigned support purchase of key parcels of private property from willing sellers on the Homer Spit and in Beluga Slough by the Exxon Valdez Oil Spill Trustee Council in order to preserve important wildlife habitat for spill-injured species that is used and viewed by thousands of Alaskan residents and visitors each year.

Name (Signature)	Name (Print)	Address	Phone Number
Anglas Garol 1-tancis Jan Amen A Chartier	- DAVID CRASKIN THAN HIBER CAROL HARDING GED BUTCHT WALTER SONEN Alix CHARTIER	PU BUK 251 BOX 107 5	85 AK277-8189
		••••••••••••••••••••••••••••••••••••••	
	· · · · · · · · · · · · · · · · · · ·	n	-
		104	· · · · · · · · · · · · · · · · · · ·
			anna kanana an a
		- -	
· · ·			
			stran Bassis for first starting of the Starten starting starting starting starting starting starting starting st
	*********	······································	
	·		
••••• ••••••••••••••••••••••••••••••••	· · ·		

We the undersigned support purchase of key parcels of private property from willing sellers on the Homer Spit and in Beluga Slough by the Exxon Valdez Oil Spill Trustee Council in order to preserve important wildlife habitat for spill-injured species that is used and viewed by thousands of Alaskan residents and visitors each year.

Name (Signature)	Name (Print)	Address	Phone Number
Mary Meinste Sitsan PMR 134 Sticard Different T. Midwellymut Spean & Horard Unrell unruh	PLACEN MONTH SWMAPT USO GERARD Dovrid Erites Thomas M. Howard Susan L. Howard CARUL A. ADERHOL	BOX 771338 F 10B907 100 POB907 100 POB15204 + BOX2224 Se POB022221 Se	
Ted main	Ted Moore	14530 Echo -	St. Anchorage 97516
Charles La for-	CHARLES LAFERS	-	HOMED AL 19603
Utren les Brann	reichers		ways La Auch 9956
Ron Mack:	Ron Mack	,	Re Worlda Mk 49654
Jon Ford	Loci ford	POB 3584 H	014 4K 99603 3898 84 Hon- AK 3898
Sallio And Bu	tten Sattie Dott.	Butters PO12	23 Home -235-5994 91 Home #14
Lang Elle	I DAVE EMI	~ 6 to ~ 64645	Pitzman AUE 235-7868
Diano Duches	Pipule Herches 3	479 LANDINGS	Ft \$ 8 Home 99603 231 4229
Jesunte Somuho	Jennifer Sonneborn	Mile 5 Oilwell Rd.	Trapper Creek, AK 49683 N/t
Certry hyperity	JEFTH FREDERICIC	MILLE IS EAST P	D former AK 99603
Minitotic	Mini Tolva	Dot 2111 to	omen 235-8352
Demanustrat	will Kesinaminthe	JULK SICZOFA	si Fu Dad, 14ma, - 72,50
(Varaeth The	es Card V. A	1055 4490	E.H. 11 Rel Homer 8788
Christing Hyde	CHRISTINA HYDE 4	154 Service Terrace	Watsonville, (A (408) 732-24/2
Sally Coutain	SALLY OBERSTEIN 1	1.0. AX 2094 Home	FR. AK 19603 235-2308
n Quettes	Jim Strattan 128	321 mit pluce And	h Ar 99516 -
Elenda Uhl	Jeidi IIhl 54	1000 Dimenal (Slud#1A Anchorage 99515
Til Multenton	1 Jim Phillenberg		Semmel AK. 19661
En Mora	May Reason March		Homen HE ago 3
Please return petitions to	o Kachemak Heritage Lar	nd Trust, PO Box 240	00, Homer, Alaska 99603

We the undersigned support purchase of key parcels of private property from willing sellers on the Homer Spit and in Beluga Slough by the Exxon Valdez Oil Spill Trustee Council in order to preserve important wildlife habitat for spill-injured species that is used and viewed by thousands of Alaskan residents and visitors each year.

Name (Signature)	Name (Print)	Address	Phone Number
RK Paul	Referca Taul	70 1031	235 6576
Annottempuch	Ann Hein bul		
hete itrafe	Nicki Wolfe	· · · · · · · · · · · · · · · · · · ·	ch.Ar 244-2421
A-Dring-	SUSAN BUNTING		tioner 235-238/
Hismis gones	Genral A Jones Lisa McGreni	4067 Mulletin A P. B. Box 2016	Jom <u>h 3441</u> Homor 0617
Bas Rollito	Bruce H MATTS or	and the second	· Eagle from 6942477
Han Matter	KAREN A. MATTSON		Casle River "
Cullestellen) Cindy L. Ecklund	T	a bard AK 224-7078
Denire Farrai	1 Denise Lasso		12 Anchor Point 235-1777
Sana Carlins	SHRA JACKIA	sty Box 10	14 Horris Ak 99603
Alice forta O	Alice Porter	PC Box	
Jerring Player	n Terry Slaven		148
forman K Zur	Theasers Levi	PO.304 22089	
Quart Kineller			the Brundwing UA 2315
3. Waillemuth	Sue Wohlgemu		12 Homer, Ak 99603
Loralee Willis	Loralee Willis Stephen J Wilsu	144 Fionar	Dr. Anchorase, AK-9950+ Is in Anchorage 9956
Stephen Watso	5 Williams Seitz		
Fixedly Wille	S Event W.	- 84al Pione	et Anch 97504
me Jochning	Jane Jeehnin		
Kitchen	Kurt Juchnen	4013 Ma	
Cahar Mores	Richard Mos	201 20324 Rusa	1 D- Easte Rimer Alk 6949003
Went Jusie	REX TURNI	ER P.O BOX 34	59 PalmerAK. 946-6000
The	Jarl Gustatsin	1	famer AK 99603 235-6755
Mar Horios	Brian Hainson	A	
fillute Doo	Joe Mechon	Bux SZSI Ho	Challe Star Deck
A JULVALA NICA	- pauper p	ETIC PUDDLE	2589 Hone 235-0712_

We the undersigned support purchase of key parcels of private property from willing sellers on the Homer Spit and in Beluga Slough by the Exxon Valdez Oil Spill Trüstee Council in order to preserve important wildlife habitat for spill-injured species that is used and viewed by thousands of Alaskan residents and visitors each year.

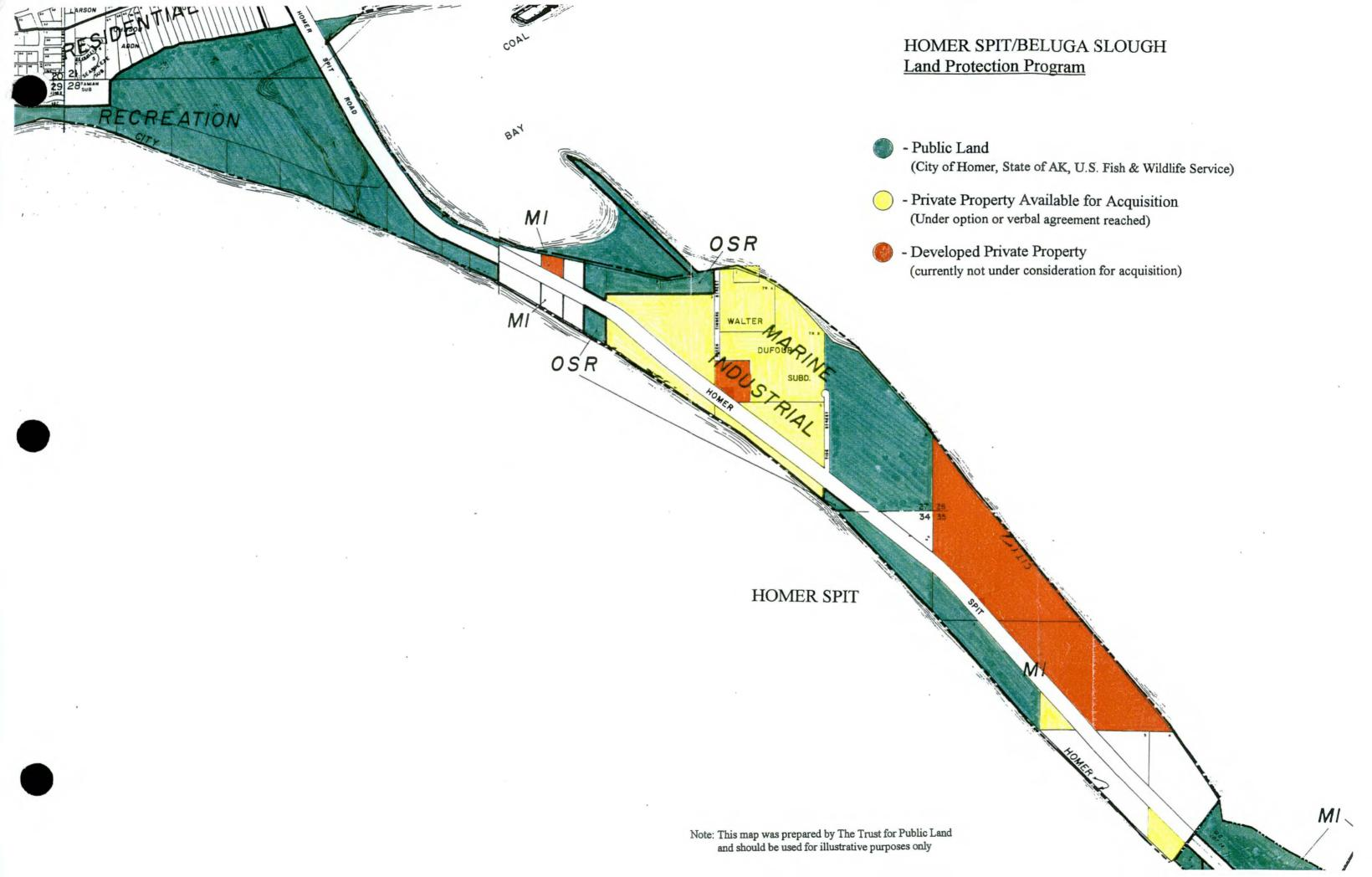
Name (Signature)	Name (Print)	Address	Phone Number
Dean Boren	- JEAN BORE	MARINE	TE, W1715732048
Januka taken!	Jameria Bak Sully Mar	er Avenue Poin 2150 Stranford	4-AK, 907235-6331 907-276-2469
Vigt Fl	Joney Fink	PU-BN 1644	Homer 235-5660
Hallerim Zun	P Rathryn Z.		
amor Bor	Ame C Bacin		
they John -		WAR 120. B. 15.	153 Homse All 99603 615
Juting Schneider	Elaine Chalu		
Les WA		Edeskomp 2111C	Cof and 99512 745-712
Jode pre	Jodee Force,	550 Lochco	
sida Statta fue	Hoy 1205, Ho	mer, ak, 99	1903 A 99504
Julie Murel J.	· · · · ·		Mchonage 333-2773 men A-69603 235-4382
Will Showson	GAIL THOMPON		Tomer
Atthey Imit	k Kathy Smith	\sim	tomer 935-5523
At for the	Kriska Gov	ertren Box207	
Minad Walnes	vene Haristert h	Alterral P.D. Bo	897, Home 235-0624 BDY 1925 HOMER 235-2206
	ten Sallie Dats-	Butters Polla	
Jarle & Glaust		`	15261 FRITZ Cesst 5-747'
youre Mark	Les Louise Har		ackberry St. Anchorage 99502
Drang a limberta	Ly INGRID 174/ IN PL	SFRY FUPO	homen in
Seresa XIL Ca	mg 1753 Barn	ister Ra And	chorage Al 99508 2791195-
And the	look Cindy her	ock POB420	2 Sterling 262-1459
John 28 Weng	L JOHN WEN		DR. <u>4NCH. 4K</u> 56 2-5838 0, Homer, Alaska 99603
riepse recurit pericions w	S Nathemak Hentaye Lar	ia musi, ru dux 240	V, HUHICI, MIASKA JJUUJ

We the undersigned support purchase of key parcels of private property from willing sellers on the Homer Spit and in Beluga Slough by the Exxon Valdez Oil Spill Trustee Council in order to preserve important wildlife habitat for spill-injured species that is used and viewed by thousands of Alaskan residents and visitors each year.

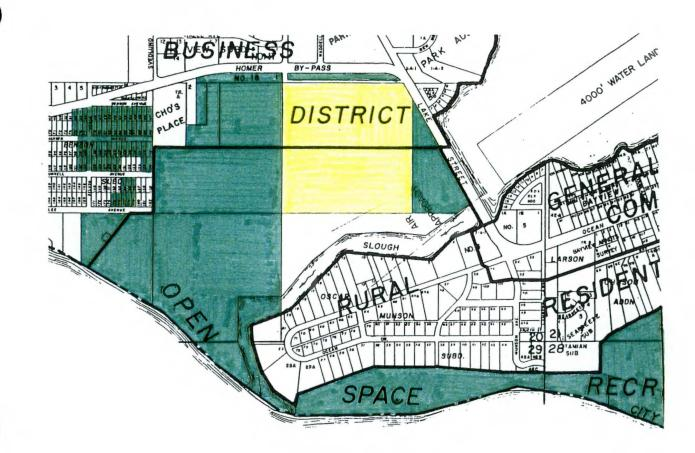
Name (Signature)	Name (Print)	Address	Phone Number
13. F.16	7	- DO Pay 2	SSI Homer 235-6016
Eliza ho			0618 EAGLERINGE 696-1780
Janne R.	Therman.		Dr. ANEH, AK 345-2328
Shulity	life Shirlie Gul	ble BOX 8431	
Parloy Ales	OU NANCY NO		OXIIGA SOLDOTOLA 2007
Hang W Figur	1	pener 200 Steep	
Akabara Neg	BARBARA HI		
Sump syn	SUSAN S. UMONE-14385 KATHYKN E. PEEL	Parking Soldyth	ALL 99664(2(2-5150) 76 Hamer, 235-1017
the on Kong	ELEANOR KLIN		1937 HOMER 135-5927
ayus bel	al A'GRENA K		Box 870075- Wasille AK 9968;
alalis	F len Ba	lard P.C	Box 8.70075 Wesi /0, AK 9968
Linke toda	LINDA FEIL	ER Box 148	ANCHOK PT. 99556 235-845
Ad 1 a herel	Map 76/	tourn A	50602-
William L. Ceanin	Williamt. Graine	0	
Hene Chaine	Irene Crair		
Bernan Dog			illy Aucher. 99515 mil Av. Buch. 99517
Eladys El. Dan	done Gladys!	Jandona P.O.I	
Value Elliot	Valene Ellott		mde (in Anchemage 99515
Hin Seward	Joy steward	PO BOX 35	76 Homer AK 99603
thurn ANBER			
Carol & White	Le CAROL L WHITA)		
Vaul G. Johnson	- KAUG Johnso Lixda Grover	1307 W. 13"	
Julin Millant		GAR 440 N. 15t	
Kalla Broches	* RALPH BROSH		
Mup ally	MARK ALLA		
Please return petitions t			00, Homer, Alaska 99603

We the undersigned support purchase of key parcels of private property from willing sellers on the Homer Spit and in Beluga Slough by the Exxon Valdez Oil Spill Trustee Council in order to preserve important wildlife habitat for spill-injured species that is used and viewed by thousands of Alaskan residents and visitors each year.

Name (Signature)	Name (Print)	Address	Phone Number
l of I.	C 11- (
alex-Viller	S. HLinny		Dair, Hum 235-6594 EOCK BOAMEY 235-6594
Milidy Stillter Chesley		Challey PODOX 243	
Juim af Silan	Vielma Ede	POBR 408	6. Homes 235-8610
Sallywalte	A Jally Li		JeanSt # 301 Oakland (3)
Nary Jamens	Duryl Farren		
The second	T.C. LAING	5035 lowbus	
1 EMP	- Sec NERY	P.O. 34 788	HOMER NN. 55420
Hurtrend	Chrit Arend		We #204 Anchance Atc FESIS
Bunkary English Bel	Renger Burbare ENGLISH-3		
Jugunanie			nos Anchrage garro 3484355
A competer for			B. 38 HOMER 4K 99603
Villa de Souse	ARTHUR B. 1	akway2 Hor	Box 3355 Homer AK 19603 NETAK 99603
- Vinne W. Ours			icher RI 7556
Isd Bar	POB 1104	7 AnchAk.	795/1
Chera Boom	POB MOY		99511
Jack W. Lenth		ENTRER AND	
fine v Tille	- Blenn Sec	albot Aul	<u>99507 3-3-2/63</u> Myspering Source Anch AN 345-4269
Robert H Mo		Hower 99603	
Main Bila	Mariere Belien		lumen AIL 235-7344
Mangen G. Chull	Maureen H. ON?	11 3550 Han	rosa Dr. AnchAK 245-4457
1 Aingragen and	Alice Hagg	ry/ Ro. By	
- Start	Course	and po- 30x	Himmed AK 99603
	A - POBOX 15	244 HOME	RAK 94603 QCK 87
- Junion a	Marker (UT)	$\frac{\sigma_{X}}{\sigma_{X}} \rightarrow \frac{\sigma_{X}}{\sigma_{X}} \rightarrow \frac{\sigma_{X}}{\sigma$	$\frac{1}{1} \frac{1}{1} \frac{1}$



BELUGA SLOUGH



HOMER SPIT/BELUGA SLOUGH Land Protection Program



- Public Land (City of Homer, State of AK, U.S. Fish & Wildlife Service)

- Private Property Available for Acquisition (Under option or verbal agreement reached)



Office of the Mayor

Jack Cushing

Homer City Hall 491 E. Pioneer Avenue Homer, AK 99603 Fax 235-3140

(907) 235-812]

Ms. Molly McCammon Executive Director Exxon Valdez Oil Spill Trustee Council 645 G Street, Suite 401 Anchorage, Alaska 99501-3451

Dear Ms. McCammon:

The City of Homer is pleased to participate in supporting the nominations of the following properties on the Homer Spit and Beluga Slough for consideration of funding under the Small Parcel Habitat Protection Program. The Trust for Public Land (TPL) currently has options to purchase these properties, which total more than 198 acres. TPL is still in negotiations with the property owners of several other high priority properties, and hopes to submit additional nomination forms in the coming weeks.

The City of Homer has a long history of being interested in acquiring private property on the Homer Spit to put into a protected status, and leave undisturbed for future generations. Some of the efforts undertaken by the City, and some of the unique characteristics of the Homer Spit and Beluga Slough are described below.

- The 1990 Homer Comprehensive Plan Land Use Map designated everything north of the Fishin' Hole Lagoon and Beluga Slough as public/governmental.
- In 1990 the City traded a publicly owned lot on the Small Boat Harbor side of the Homer Spit for a lot on the west side of the Spit to protect the undisturbed view and allow public access to the beach.
- The City is concurrently, along with this application, preparing a proposal to the EVOS Trustees for a project at Mariner Park which would reintroduce flushing of the park area, to protect and enhance habitat resources.
- The natural resources of the Homer Spit is enjoyed by over 100,000 visitors each year.
- The Annual Shorebird Festival, which takes place almost entirely on the Homer Spit, is visited by over 2,000 birding enthusiasts.
- In 1996 the Legislature approved the creation of the Beluga Slough Critical Habitat Area surrounding the Homer Airport. The Critical Habitat Area was overwhelmingly endorsed by referendum by the citizens.

Ms. Molly McCammon March 10, 1997 Page 2

- The City of Homer approved in 1996 a conservation easement with the Kachemak Heritage Land Trust for twenty-six acres on the Homer Spit.
- The Spit is host to a traditional silver salmon subsistence fisheries and supports sport claming.
- The City recently created a new Conservation Zoning District, on which the permitted uses are fish and wildlife habitat protection and enhancement and marine-life and wildlife sanctuary or preserve.

In closing, the City of Homer is very excited about this proposal to the EVOS Trustees, and are confident that acquiring these parcels for habitat protection and recreational uses meets the mandate set forth from the Exxon Valdez settlement. The City would consider taking over stewardship of these parcels if the EVOS Trustees find that would be the most effective method of protecting the valuable resources found on the parcels.

CITY OF HOMER

Sincerely,

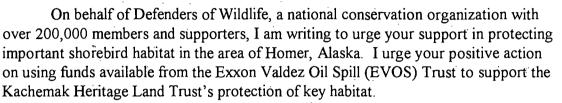
Jack Cushing Mayor



May 12, 1997

Molly McCammon Executive Director EVOS Trustee Council 645 G Street, Suite 401 Anchorage, AK 99501-3451





5 1997

EXXON VALDEZ OIL SPILL

TRUSTEE COUNCIL

I understand that the EVOS Trustee Council is seriously considering applying funds to acquire, through the small parcel program, key tracts of shorebird habitat at the Homer Spit and Beluga Slough. For several reasons, we endorse using available funds for these acquisitions. First, intertidal resources, including this particular area, were damaged by the oil spill in 1989, and restoration of intertidal resources is a stated priority of the Trust. Therefore, protection of these key tracts through acquisition is a particularly appropriate use of those funds.

Second, these tidelands attract tourists and recreationists who enjoy the opportunity to view the huge numbers of shorebirds that rely on this habitat. This tourism, which has minimal impact on the birds, provides economic benefits to the area. Because another priority for the Trust is promotion of tourism that decreased because of the spill, this is a second powerful reason to acquire the parcels by using these funds.

Finally, this area is essential habitat for migrating birds, especially shorebirds. This site is a Western Hemisphere Shorebird Reserve Network site (hosting over 100,000 shorebirds each spring), a designated State Critical Habitat, and the location for the popular Kachemak Bay Shorebird Festival.

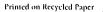
Protecting these parcels will bring permanent protection to essential habitat for shorebirds and fulfill the designated priorities of the EVOS Trust. We hope that you will encourage a positive Council vote on May 29.

National Headquarters 1101 Fourteenth Street, NW Suite 1400 Washington, DC 20005-5605 Telephone 202-682-9400 Fax 202-682-1331

Sincerely,

Laura Hood Policy Analyst

cc: Exxon Valdez Oil Spill Trustee Council



Tara Walker 6918 Gemini Anchorage, Alaska 99504

I am writing to express my support for the purchase of Homer land in Beluga Slough and along the spit, through the Exxon Valdez Oil Spill Trustee Council's small parcel program. I am an Audubon member, and a high school teacher, and I am very aware of the tremendous importance this area has for migrating shorebirds. I have attended the Shorebird Festival with groups of children for three years. Each year we see more and more development along that world class view road, more filling of tidelands, and less natural habitats. I know we are not alone in regretting the wood pile from the log transfer site that now dominates the landscape at the end of the Spit. So, I am happy to hear that some key parcels are available for purchase for protection. These tidelands provide incredible recreational opportunities to hike, watch birds, kayak, dig clams and pick mussels. All of these activities were curtailed by the impact of the spill. I feel this opportunity to restore these resources through habitat acquisition, along with the areas already designated by the city and the State's Katchemak Bay Critical Habitat Area Program, is important. Here is our chance to preserve one of Alaska's crown jewels. Thousands of visitors and Alaskan residents enjoy this area, and the Shorebird Festival is so special, also beginning to draw national attention. Please support the protection of our Spit and Beluga Slough, for the future of tourism, for long time Alaskans like myself, and for the kids I work with. Thank you very much.

Tara Walker

Jan Woch

PECENED

DEPT. OF FISH & GAME COMMISSIONER'S OFFICE

-> ^ 1997

.onorable Tony Knowles, Governor P.O.Box 11001 Juneau, Alaska 99811

EXXON VALDEZ OIL SPILL TRUSTEE COUNCIL

2 1997

MAY

April 1997

Dear Governor Knowles:

I have been following the efforts to protect the Homer Spit and Beluga Slough with very great interest and I write to urge you to exert your influence to see that some of the financial resources available to the Exxon Valdez Oil Spill Trustee Council through its small parcel program are put toward this project.

The oil spill did significant damage to the intertidal resources of this area, impacting the intertidal habitat and the plants and animals which depend upon that habitat. The tidelands along the Homer Spit and in Beluga Slough are not only critically important to the ecology of the area, but are privately owned and still obtainable and undeveloped.

If the "bottom-line" must always be the generation of dollars for local economies, I would only point out the obvious: if the resource is protected, then birdwatchers from all over the world, clam diggers and other local recreationists will continue to pour money into the local economy indefinitely. The relatively few people to be employed by commercial development cannot compare with the value of the natural habitat already bringing growing numbers of visitors and dollars to area bysinesses. irds are a "renewable resource" for so long as their habitats remain .ntact. Bird-watching is the fastest growing recreation in the country. Birdwatchers tend to be upper-income people who will travel anywhere in the world to find concentrations of the birds they seek to admire. Homer is more accessible than many other parts of your beautiful big state. To throw away the opportunity to protect this resource is so short-sighted. The Oil Spill Trustee Council needs to hear this from Alaskans.

The Nuttall Ornithological Club is the oldest organization of its kind in North America. More than a century ago its members were the founders of the American Ornithologists' Union, the AOU. This latter is the largest and most prestigious organization of professional ornithologists in North America. I am only one of hundreds of Nuttall and AOU members who have visited the Kenai Peninsula and specifically the Homer Spit to see the concentrations of migrating shorebirds for which the area is famous, but I know I speak for them all.

Very truly yours, Kathton & Cenderon

Mrs. Kathleen Anderson 22 Winter St. Middleboro, MA 02346

Kathleen S. Anderson Nuttall Representative to the American Bird Conservancy

cc: Mr. Rue, AK Dept. of Fish and Game Ms. Williams, EVOS Trustee EXXON Valdez Oil Spill Trustee Council

PAUL J. BAICICH = P.O. BOX 404 = OXON HILL, MD 20750 = 301/839-9736

8 36 6 19 19 19 19 19 19



Honorable Tony Knowles Governor P.O. Box 11001 Juneau, AK 99881

14 Apr 97 EXXON VALDEZ OIL SPILL TRUSTEE COUNCIL

1997

Dear Governor Knowles,

In a few weeks over 100,000 shorebirds will begin using parts of Kachemak Bay, by Homer, for a stopover migration site. This location was recognized as a site of "international importance" as part of the Western Hemisphere Shorebird Reserve Network at last year's Kachemak Bay Shorebird Festival.

I also understand that in a few weeks the Exxon Valdez Oil Spill Trustee Council will be in a position to consider once again some tracts for acquisition through the "small parcel program" and that these tracts might include sections of the Homer Spit and Beluga Slough

While the Trustees have committed about \$380 million to land acquisition and have made some significant purchases, some people take the view that the remaining funds are best spent to protect the integrity of remote areas that are still wilderness. This is certainly not the case for the Homer Spit, since much of the spit has been developed. However, developed or not, the area is still of tremendous importance to migratory birds and to the people who enjoy watching them.

Let's face it, this is the place the birds themselves have chosen as an important stopover site.

The preservation of these intertidal lands constitutes an appropriate candidate for acquisition, since intertidal resources were badly damaged by the oil spill. Moreover, these tidelands provide a series of high-quality recreation opportunities -- including wildlife viewing, bird-watching, and beach walking. This sort of recreation -- an economic resource -- was a service that was injured by the spill.

So far, I understand that there has been little chance to acquire tidelands that are important to fish and wildlife resources. The Homer Spit does have privately owned tidelands, and they are fast being developed (e.g., filled for log transfer sites). The City of Homer owns some of the tidelands on the spit, and they are committing their remaining holdings to conservation. Thus, the Homer Spit represents a real opportunity to contribute to conservation initiative supported by local government. Indeed, this may be the only EVOC acquisition that would actually bring tidelands into public ownership.

While the costs of these lands may seem somewhat high (approximately \$2 million for about 110 acres), the value for conservation is great. I hope you can bring the powers of your office to resolve this in favor of spending appropriate moneys from the Exxon Valdez Oil Spill fund for this purpose.

Sincerelv

Paul J. Baicich

cc: Exxon Valdez Oil Spill Trustee Council

PAUL J. BAICICH = P.O. BOX 404 = OXON HILL, MD 20750 = 301/839-9736

Mr. Frank Rue Commissioner AK Department of Fish and Game 1255 W. 8th Street Juneau, AK 99802 D)ECEIVE D APR 1 7 1997

Dear Mr. Rue,

14 Apr 9 EXXON VALDEZ OIL SPILL TRUSTEE COUNCIL

In a few short weeks over 100,000 shorebirds will begin using parts of Kachemak Bay for a stopover migration site. This location was recognized as a site of "international importance" as part of the Western Hemisphere Shorebird Reserve Network at last year's Kachemak Bay Shorebird Festival.

I also understand that in a few weeks the Exxon Valdez Oil Spill Trustee Council will be in a position to consider once again some tracts for acquisition through the "small parcel program" and that these tracts might include sections of the Homer Spit and Beluga Slough

While the Trustees have committed about \$380 million to land acquisition and have made some very significant purchases, some people take the view that the remaining funds are best spent to protect the integrity of remote areas that are still wilderness. This is certainly not the case for the Homer Spit, since much of the spit has been developed. However, developed or not, the area is still of tremendous importance to migratory birds and to the people who enjoy watching them.

Untimately, however, this is the place the birds themselves have chosen as an important stopover site.

The preservation of these intertidal lands constitutes an appropriate candidate for acquisition, since intertidal resources were badly damaged by the oil spill. Moreover, these tidelands provide a series of high-quality recreation opportunities -- including wildlife viewing, bird-watching, and beach walking. This sort of recreation -- an economic resource -- was a service that was injured by the spill.

So far, I understand that there has been little chance to acquire tidelands that are important to fish and wildlife resources. The Homer Spit does have privately owned tidelands, and they are fast being developed (e.g., filled for log transfer sites). The City of Homer owns some of the tidelands on the spit, and they are committing their remaining holdings to conservation. Thus, the Homer Spit represents a real opportunity to contribute to conservation initiative supported by local government. Indeed, this may be the only EVOC acquisition that would actually bring tidelands into public ownership.

While the costs of these lands may seem somewhat high (approximately \$2 million for about 110 acres), the value for conservation is great. I hope you can bring the powers of your office to resolve this in favor of spending appropriate moneys from the Exxon Valdez Oil Spill fund for this purpose.

Sincerelv.

Paul J. Baicich

cc: Exxon Valdez Oil Spill Trustee Council

PAUL J. BAICICH = P.O. BOX 404 = OXON HILL, MD 20750 = 301/839-9736

ويتحقق بمشرقت

Ms. Deborah Williams EVOS Trustee U.S. Dept. of the Interior 1689 C. Street Suite #100 Anchorage, AK 99501

14 AREXIZON VALDEZ OIL SPILL TRUSTEE COUNCIL

Dear Ms. Williams,

In just a few weeks short over 100,000 shorebirds will begin using parts of Kachemak Bay, by Homer, for a stopover migration site. This location was recognized as a site of "international importance" as part of the Western Hemisphere Shorebird Reserve Network (WHSRN) at last year's Kachemak Bay Shorebird Festival:

I also understand that in a few weeks the Exxon Valdez Oil Spill Trustee Council will be in a position to consider once again some tracts for acquisition through the "small parcel program" and that these tracts might include sections of the Homer Spit and Beluga Slough

Some people take the view that the remaining funds for use through the Council are best spent to protect the integrity of remote areas that are still wilderness. Such is not the case for the Homer Spit, since much of the spit has been developed. However, the area is still of tremendous importance to migratory birds and to the people who enjoy watching them.

Untimately, this is the place the birds themselves have chosen as an important stopover site.

The preservation of these intertidal lands constitutes an appropriate candidate for acquisition, since intertidal resources were badly damaged by the oil spill. Moreover, these tidelands provide a series of high-quality recreation opportunities -- including wildlife viewing, bird-watching, and beach walking. This sort of recreation -- an economic resource -- was a service that was injured by the spill.


So far, I understand that there has been little chance to acquire tidelands that are important to fish and wildlife resources. The Homer Spit does have privately owned tidelands, and they are fast being developed (e.g., filled for log transfer sites). The City of Homer owns some of the tidelands on the spit, and they are committing their remaining holdings to conservation. Thus, the Homer Spit represents a real opportunity to contribute to conservation initiative supported by local government. Indeed, this may be the only EVOC acquisition that would actually bring tidelands into public ownership.

While the costs of these lands may seem somewhat high (approximately \$2 million for about 110 acres), the value for conservation is great. I hope you can bring the powers of your office to resolve this in favor of spending appropriate money from the Exxon Valdez Oil Spill fund for this purpose.

Sincerely,

Paul J. Balcich

cc: Exxon Valdez Oil Spill Trustee Council-



American Bird Conservancy

Conserving wild birds and their habitats throughout the A m

April 10, 1997

Ms. Deborah Williams EVOS Trustee U.S. Dept. of Interior 1689 C Street, Suite #100 Anchorage, AK 99501

RE:SUPPORT FOR EVOS ACQUISITION OF HOMER SPIT

EXXON VALDEZ OIL SPILL

TRUSTEE COUNCIL

Dear Ms. Williams:

I write on behalf of the American Bird Conservancy to request your support for the acquisition of critical tidelands along the Homer Spit and in the Beluga Slough. ABC is a national conservation organization with a 62 member organization Policy Council. Members include the National Audubon Society, American Birding Association, The Peregrine Fund, American Ornithologists Union, Cornell Ornithological Lab, the Colorado Bird Observatory, and the Pacific Seabird Group. The Homer Spit proposal is before the Exxon Valdez Oil Spill Trustee Council under their small parcel program. These intertidal lands provide essential bird habitat, especially for shorebirds. Many members of our organizations have been to the Homer Spit to bird. And, the area is so significant for birds that there is a Kachemak Bay Shorebird Festival. Our members are dedicated to the conservation of avian species and many are world-class birdwatchers who travel to and lead birding trips to Alaska.

In addition to the many thousands of birdwatchers journeying to this area each year, the Homer Spit and Beluga Slough provide other significant recreational opportunities as well. Many people enjoy pursuits such as clam digging, hiking, and fishing. This is a great opportunity to restore intertidal resources through acquisition of these areas and to continue to provide and enhance recreational opportunities.

The City of Homer is attempting to dedicate some of its tidelands to conservation and is supportive of this request. The areas before the Trustee Council are in private hands and are held by willing sellers. Only 110 acres at a cost of no more than \$2 million are involved. We would urge your support for their acquisition by the Exxon Valdez Oil Spill Trustee Council.

Sincerely. George Fenwick

George Fenwick President American Bird Conservancy

> 1250 24th Street NW, Suite 220 • Washington, DC • 20037 Phone: 202-467-8348 • Fax: 202-467-8352 • E-mail: ABC@MINSING.com



MERICAN BIRD CONSERVANCY

CONSERVING WILD BIRDS AND THEIR HABITATS THROUGHO

April 10, 1997

Governor Tony Knowles PO Box 11001 Juneau, AK 99811

EXXON VALDEZ OIL SPILL TRUSTEE COUNCIL

6 1007

RE:SUPPORT FOR EVOS ACQUISITION OF HOMER SPIT

Dear Governor Knowles:

I write on behalf of the American Bird Conservancy to request your support for the acquisition of critical tidelands along the Homer Spit and in the Beluga Slough. ABC is a national conservation organization with a 62 member organization Policy Council. Members include the National Audubon Society, American Birding Association, The Peregrine Fund, American Ornithologists Union, Cornell Ornithological Lab, the Colorado Bird Observatory, and the Pacific Seabird Group. The Homer Spit proposal is before the Exxon Valdez Oil Spill Trustee Council under their small parcel program. These intertidal lands provide essential bird habitat, especially for shorebirds. Many members of our organizations have been to the Homer Spit to bird. And, the area is so significant for birds that there is a Kachemak Bay Shorebird Festival. Our members are dedicated to the conservation of avian species and many are world-class birdwatchers who travel to and lead birding trips to Alaska.

In addition to the many thousands of birdwatchers journeying to this area each year, the Homer Spit and Beluga Slough provide other significant recreational opportunities as well. Many people enjoy pursuits such as clam digging, hiking, and fishing. This is a great opportunity to restore intertidal resources through acquisition of these areas and to continue to provide and enhance recreational opportunities.

The City of Homer is attempting to dedicate some of its tidelands to conservation and is supportive of this request. The areas before the Trustee Council are in private hands and are held by willing sellers. Only 110 acres at a cost of no more than \$2 million are involved. We would urge your support for their acquisition by the Exxon Valdez Oil Spill Trustee Council.

Sincerely,

George Fenwick President American Bird Conservancy

> 1250 24th Street NW. Suite 220 • Washington, DC • 20037 Phone: 202-467-8348 • Fax: 202-467-8352 • E-Mail: ABC@MNSINC.COM

American Bird Conservancy

CONSERVING WILD BIRDS AND THEIR HABITATS THROUGHOUT THE AMERICAS

April 10, 1997

Mr. Frank Rue, Commissioner Alaska Dept. of Fish and Game 1255 W. 8th Street Juneau, AK 99802

Dear Commissioner Rue:

RE:SUPPORT FOR EVOS ACQUISITION OF HOMER SPIT

I write on behalf of the American Bird Conservancy to request your support for the acquisition of critical tidelands along the Homer Spit and in the Beluga Slough. ABC is a national conservation organization with a 62 member organization Policy Council. Members include the National Audubon Society, American Birding Association, The Peregrine Fund, American Ornithologists Union, Cornell Ornithological Lab, the Colorado Bird Observatory, and the Pacific Seabird Group. The Homer Spit proposal is before the Exxon Valdez Oil Spill Trustee Council under their small parcel program. These intertidal lands provide essential bird habitat, especially for shorebirds. Many members of our organizations have been to the Homer Spit to bird. And, the area is so significant for birds that there is a Kachemak Bay Shorebird Festival. Our members are dedicated to the conservation of avian species and many are world-class birdwatchers who travel to and lead birding trips to Alaska.

In addition to the many thousands of birdwatchers journeying to this area each year, the Homer Spit and Beluga Slough provide other significant recreational opportunities as well. Many people enjoy pursuits such as clam digging, hiking, and fishing. This is a great opportunity to restore intertidal resources through acquisition of these areas and to continue to provide and enhance recreational opportunities.

The City of Homer is attempting to dedicate some of its tidelands to conservation and is supportive of this request. The areas before the Trustee Council are in private hands and are held by willing sellers. Only 110 acres at a cost of no more than \$2 million are involved. We would urge your support for their acquisition by the Exxon Valdez Oil Spill Trustee Council.

Sincerely.

Gerald Winegrad American Bird Conservancy .

APR 1 5 1997

DEPT. OF FISH & GAME COMMISSIONER'S OFFICE

1250-24th Street NW, Suite 220 • Washington, DC • 20037 Phone: 202-467-8348 • Fax: 202-467-8352 • E-Mail: abc@minsing.com

George Fenwick, 07:38 AM 4/11/97, EVOS Acquisition of tidelands Date: Fri, 11 Apr 1997 07:38:13 -0400 (EDT) X-Sender: gfenwick@mailhost.mnsinc.com To: Deborah L Williams@ios.doi.gov From: gfenwick@abcbirds.org (George Fenwick) Subject: EVOS Acquisition of tidelands at Homer Spit and Beluga Slough Cc: ospic@alaska.net April 10, 1997 > >Ms. Deborah Williams >EVOS Trustee >U.S. Dept. of Interior >1689 C Street, Suite #100 >Anchorage, AK **9**9501 RE:SUPPORT FOR EVOS ACQUISITION OF HOMER SPIT/BELUGA SLOUGH >Dear Ms. Williams: > >I write on behalf of the American Bird Conservancy to request your support for the acquisition of critical tidelands along the Homer Spit and in the Beluga Slough. ABC is a national conservation organization with a 62 member organization Policy Council. Members include the National Audubon Society, American Birding Association, The Peregrine Fund, American Ornithologists Union, Cornell Ornithological Lab, the Colorado Bird Observatory, and the Pacific Seabird Group. The Homer Spit proposal is before the Exxon Valdez Oil Spill Trustee Council under their small parcel program. These intertidal lands provide essential bird habitat, especially for shorebirds. Many members of our organizations have been to the Homer Spit to bird. And, the area is so significant for birds that there is a Kachemak Bay Shorebird Festival. Our members are dedicated to the conservation of avian species and many are world-class birdwatchers who travel to and lead birding trips to Alaska. > >In addition to the many thousands of birdwatchers journeying to this area each year, the Homer Spit and Beluga Slough provide other significant recreational opportunities as well. Many people enjoy pursuits such

Printed for ospic@alaska.net

1

George Fenwick, 07:38 AM 4/11/97 , EVOS Acquisition of tidelands

as clam digging, hiking, and fishing. This is a great opportunity to restore intertidal resources through acquisition of these areas and to continue to provide and enhance recreational opportunities. > >The City of Homer is attempting to dedicate some of its tidelands to conservation and is supportive of this request. The areas before the Trustee Council are in private hands and are held by willing sellers. Only 110 acres at a cost of no more than \$2 million are involved. We would urge your support for their acquisition by the Exxon Valdez Oil Spill Trustee Council. > >Sincerely, > > >George Fenwick >President >American Bird Conservanc

2

George Fenwick, 07:39 AM 4/11/97, EVOS Acquisition of tidelands

创新机工具。

Date: Fri, 11 Apr 1997 07:39:58 -0400 (EDT) X-Sender: gfenwick@mailhost.mnsinc.com To: office of the governor@gov.state.ak.us From: gfenwick@abcbirds.org (George Fenwick) Subject: EVOS Acquisition of tidelands at Homer Spit and Beluga Slough Cc: ospic@alaska.net April 10, 1997 > >Governor Tony Knowles >PO Box 11001 >Juneau, AK 99811 RE:SUPPORT FOR EVOS ACOUISITION OF HOMER > SPIT/BELUGA SLOUGH >Dear Governor Knowles: > >I write on behalf of the American Bird Conservancy to request your. support for the acquisition of critical tidelands along the Homer Spit and in the Beluga Slough. ABC is a national conservation organization with a 62 member organization Policy Council. Members include the National Audubon Society, American Birding Association, The Peregrine Fund, American Ornithologists Union, Cornell Ornithological Lab, the Colorado Bird Observatory, and the Pacific Seabird Group. The Homer Spit proposal is before the Exxon Valdez Oil Spill Trustee Council under their small parcel program. These intertidal lands provide essential bird habitat, especially for shorebirds. Many members of our organizations have been to the Homer Spit to bird. And. the area is so significant for birds that there is a Kachemak Bay Shorebird Festival. Our members are dedicated to the conservation of avian species and many are world-class birdwatchers who travel to and lead birding trips to Alaska. > >In addition to the many thousands of birdwatchers journeying to this area each year, the Homer Spit and Beluga Slough provide other significant recreational opportunities as well. Many people enjoy pursuits such as clam digging, hiking, and fishing. This is a great opportunity to restore

٠.

Printed for ospic@alaska.net

· 1·

George Fenwick, 07:39 AM 4/11/97 , EVOS Acquisition of tidelands

intertidal resources through acquisition of these areas and to continue to provide and enhance recreational opportunities. > >The City of Homer is attempting to dedicate some of its tidelands to conservation and is supportive of this request. The areas before the Trustee Council are in private hands and are held by willing sellers. Only 110 acres at a cost of no more than \$2 million are involved. We would urge your support for their acquisition by the Exxon Valdez Oil Spill Trustee Council. > >Sincerely, > > >George Fenwick >President

>American Bird Conservancy

Gerald Winegrad, 10:55 AM 4/10/97 , EVOS Acquisition of tidelands

14、马鲁兰·林

Date: Thu, 10 Apr 1997 10:55:59 -0400 (EDT) X-Sender: gww@mailhost.mnsinc.com To: frankr@fishgame.state.ak.us From: gww@abcbirds.org (Gerald Winegrad) Subject: EVOS Acquisition of tidelands at Homer Spit and Beluga Slough Cc: ospic@alaska.net

April 10, 1997

Mr. Frank Rue, Commissioner Alaska Dept. of Fish and Game 1255 W. 8th Street Juneau, AK 99802

RE:SUPPORT FOR EVOS ACQUISITION OF HOMER

SPIT/BELUGA SLOUGH Dear Commissioner Rue:

I write on behalf of the American Bird Conservancy to request your support for the acquisition of critical tidelands along the Homer Spit and in the Beluga Slough. ABC is a national conservation organization with a 62 member organization Policy Council. Members include the National Audubon Society, American Birding Association, The Peregrine Fund, American Ornithologists Union, Cornell Ornithological Lab, the Colorado Bird Observatory, and the Pacific Seabird Group. The Homer Spit proposal is before the Exxon Valdez Oil Spill Trustee Council under their small parcel program. These intertidal lands provide essential bird habitat, especially for shorebirds. Many members of our organizations have been to the Homer Spit to bird. And, the area is so significant for birds that there is a Kachemak Bay Shorebird Festival. Our members are dedicated to the conservation of avian species and many are world-class birdwatchers who travel to and lead birding trips to Alaska. In addition to the many thousands of birdwatchers journeying to this area

each year, the Homer Spit and Beluga Slough provide other significant recreational opportunities as well. Many people enjoy pursuits such as clam

1

Gerald Winegrad, 10:55 AM 4/10/97 , EVOS Acquisition of tidelands

digging, hiking, and fishing. This is a great opportunity to restore intertidal resources through acquisition of these areas and to continue to provide and enhance recreational opportunities.

The City of Homer is attempting to dedicate some of its tidelands to conservation and is supportive of this request. The areas before the Trustee Council are in private hands and are held by willing sellers. Only 110 acres at a cost of no more than \$2 million are involved. We would urge your support for their acquisition by the Exxon Valdez Oil Spill Trustee Council.

Sincerely,

Gerald Winegrad American Bird Conservancy

Carothers, Gar C./A, 11:09 AM 4/9/97 -, Homer Spit

X-MS-TNEF-Correlator: <c=US%a=_%p=CH2MHILL%l=CH2MHILL/GATE/002151E9@SMTPGATE.ch2m.com> From: "Carothers, Gar C./ANC" <gcarothe@CH2M.com> To: "'Governor'" <office_of_the_governor@gov.state.ak.us> Cc: "'Oil Spill Trustee's'" <ospic@alaska.net> Subject: Homer Spit Date: Wed, 9 Apr 1997 11:09:54 -0600

a Calor - P

Dear Governor Knowles

My first visit to Homer was in 1967 as a small boy traveling with my family. I recall dropping crab pots off of the pier at the end of the spit, near Lands End. Over the years the spit as slowly been industrialized, now when I go to Homer I see the sawdust pile on the spit and wonder what went wrong. The spit is the soul of Homer. The beaches and tidal sloughs of this unique coastal environment should be maintained for generations to come.

1

Gar Carothers garjulie@alaska.net

Attachment Converted: C:\INET-AK\EUDORA\HomerSpi



Carothers, Gar C./A, 11:09 AM 4/9/97 -, Homer Spit

X-MS-TNEF-Correlator: <c=US%a=_%p=CH2MHILL%l=CH2MHILL/GATE/002151E9@SMTPGATE.ch2m.com> From: "Carothers, Gar C./ANC" <gcarothe@CH2M.com> To: "'Governor'" <office_of_the_governor@gov.state.ak.us> Cc: "'Oil Spill Trustee's'" <ospic@alaska.net> Subject: Homer Spit Date: Wed, 9 Apr 1997 11:09:54 -0600

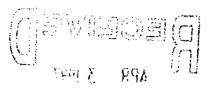
Dear Governor Knowles

My first visit to Homer was in 1967 as a small boy traveling with my family. I recall dropping crab pots off of the pier at the end of the spit, near Lands End. Over the years the spit as slowly been industrialized, now when I go to Homer I see the sawdust pile on the spit and wonder what went wrong. The spit is the soul of Homer. The beaches and tidal sloughs of this unique coastal environment should be maintained for generations to come.

1

Gar Carothers garjulie@alaska.net

Attachment Converted: C:\INET-AK\EUDORA\HomerSpi



EXXON VALLES OIL SPILL

Dear Gov. Knowles:

3 1997 EXXON VALDEZ OIL SPILL TRUSTEE COUNCIL

ECEIVE

APR

I have been going to Homer to watch shorebirds since the 70's, including 2 trips to the Homer Shorebird Festival in the spring. Shorebirds need these tidelands along the Spit, and people need to enjoy them.

The privately owned lands along the Spit and in Beluga Slough should be acquired through the Exxon Valdez Oil Spill Trustee Council 's small parcel program. This is an ideal chance to protect some of the intertidal areas so impacted by the spill.

Alan Seegert POB 203 Denali Park, AK 99755

ž

Regards,

3056

Dear Mr. Rue:

I have been going to Homer to watch shorebirds since the 70's, including 2 trips to the Homer Shorebird Festival in the spring. Shorebirds <u>need</u> these tidelands along the Spit, and people need to enjoy them.

The privately owned lands along the Spit and in Beluga Slough should be acquired through the Exxon Valdez Oil Spill Trustee Council 's small parcel program. This is an ideal chance to protect some of the intertidal areas so impacted by the spill.

.....

(-1) - 1997

Alan Seegert POB 203 Denali Park, AK 99755

Regards,

Eric Knudtson, 05:09 PM 3/31/97 , protection of the Homer Spit,

Date: Mon, 31 Mar 1997 17:09:19 -0900 From: Eric Knudtson <inepk@UAA.ALASKA.EDU> Subject: protection of the Homer Spit, Beluga Slough, and Overlook Park (fwd) To: ospic@alaska.net Dear Trustee Council: I am writing to encourage you to support the protection of several important sites in the Homer area. The Trust for Public Land 'currently has the opportunity to nominate several small parcels on the the Homer Spit and on Beluga Slough for the small parcel program. These sites are a few of our last chances to protect very accessible and highly visible intertidal areas in the area injured by the oil spill. Protection of these sites is important to our community, the intertidal resources (including our internationally recognized shorebird critical habitat), and i recreational visitors. What a fine statment the protection of these areas would make to our summer tourists and recreational visitors! Our city is taking steps to protect city-owned wetlands which combined with contributions from EVOS could make the wetland resources in Homer much safer for all of us to appreciate. Thank you for your time, Eric Knudtson

1

mr. Rue,

plane realize that vitel a et our resource - was state damaged by the Exxon Occolery (3, 73 hig Spill. The lity of Homer and ∢/૩ઝું Truster homeil are doing what they can to salvage remaining pieces? That are arriverity providely vined, but this is no easy task with out of your help. The Horris Spit and Belling Strugh areas are important to ern Stadds health, both in eve publics upon individue agen if an visition. If these areas crist surved, u will have ust wonderful andre in Original when to said water, clamding and to just enjoy vieture. Mease help save Art the Honor Spit and Ballinger blonger, Ę Thank You Harmon Rick

MULA CHARS CALLON Anaborage Mr. Missis This card was created exclusively for use by ASPCA members and supporters – people who care about animals. $(-\gamma_{12})^{-1} - \gamma_{22} \gamma_{22} + pM \gamma_{22} \gamma_{22}$

Reason

. Frenk Kue

more

Juneau All 97802

All . Pupt. of Fish & Grime

84 Strant

EUOS Trustee Conneil! CC: Tory Knowles Frank Rue Debrah willians Please realize that vital areas for Kaą resource n'un state were dame the Exxon valdey Oil Spille The City of Homer and The Trester Corner? are 8 doing what they can to salwage any remaining pieces that are curiestle privalely owned, but this is no easy 4000 with our your help. The Homer Spit and EUOS Trustee Council Belings Slough areas are important to ver 645 "G" Steet, # 400 states hearen, both in our public's eiges and And Are 9950 In the cycs of our annual visitors. Ibithese masarent saved we will have best lost wonderful oneas in which to bind warden, dam lig and to just on joy nature. nal At please help save the Honer Spit and Ś Belly Spit. Thank You Rick Harmon 1007 Heather 5029 Chess Dr Anchorage AK 99508-5632 (90) 33 3-1492 EXXON VALDEZ OIL SPILL This card was created exclusively for use by ASPCA members TRUSTEE COUNCIL and supporters - people who care about animals.

My Trank Kos amnuspense AD50 1255 W. 8457 Janaan Att 91262

John Lyle Po Box 83715 FBKS AK. 99708

Non Commissioners,

Strendy

John

John 2 Lyre

Dim writing in support of efforts to petert the Hime Spit/Belusa Slough, given the stiring cooperation effort shown by City of Homen. Trust for Public land and Kachemak Heistage land Trust.

Hopefielly the EVOS Trustes will see fit to include this site in their list of projects under counderstein. This is a name chance to help nextone intertidal areas vouces the habitat aquiestion to an opportunity as weed, to invost in toucion.

O hope use will support this project in any way you can thanks Commissioner for your

HECEWED

John D. Lyle Box 83715 Fairbanks, AK 99708 U.S.A.

P.O. Box 1479 Homer, Ak. 99603 March &7, 1997

MS Deborah Williams EVOS Trustee U.S. Department of Interior 1689 C Street Suitettico Anchorage, Att- 29501



EXXON VALDEZ OIL SPILL TRUSTEE COUNCIL

Dear Ms. Williams,

I fully support both the acquistion of the undeveloped tracks of privale Fullonds located along the Home Spit and Beluga Slough and the Overload Parts property through the Expon Valdey Oil 3 pill Trustee Councilie small parcel program. The ticlelands provide uch habitat for a variety of marine organisms which are utilized by shorebuils, waterford, certain weldlife and les humons. The recreational value of these tidelonds continues to grow in importance for the people of Homer and for the visitors to our area, providing a high eclucation and just placer relating. The acquistion of these lands, along with proper management will assist in stiking the balonce between the natural environment and a sustainable llonong in our orea. the outslanding view provided at the overlock Parte property along with its potential for quality education opportunity will provide on excellent service to both people and the overall enveronment Sencerela farmack Fielin

FRED M. JARNISCH

Copy TO Exxon valder Oil Spill Truster in 1

P.O. Box 1479 Homer, At. 99603 March 26, 1997

Honorable Tony knowles Governor

P.O. Box 11001

Juneau, Atr. 99811

DECEIVE MAR 3 1 1997

EXXON VALDEZ OIL SPILL TRUSTEE COUNCIL

Lever Covernor to nomles,

I fully support the acquistion of the undeveloped tracks of private tickelonds located along the Homa Spit and Beluga Slough through the EXXON Valdey Out Spill Trustee Councils small parcel program. These tecklands provide uch habitat for a variety of marine organisms which are utilized by shorebucks, waterford, certain witchlife and us humans. The recreational values of these londs also continue to grow in importance for Al people of Some and for the ventors to our orea, providing a high quality service to falks for clamaing, bird viewing, eclucation and furt plain relating.

A spent the first nuneteen years of my life on the southside of Chicago before heading went to become envalued in a life of natural vaourse monogement. While in Checago, I witnessed the final destruction of what was at one time, one of the rechest waterfour habitate is the world. Today this once uch aread it part of the rust belt with less gield by inclusting and more sensitioning to the environment that Orea Could have remained a high quality habitat for waterfoul white at the same time a thriving industrial Center although, march smaller er scope, we have such an apportunity in the some area as well as throughout Alassa to Protect our wich natural environment while providing for a sustainable economy I also support the acquisition of the Overloak Parts property through the small parcel program Besides the outstanding view offered at this site, the educational patential at the site is excellent. thep up the excellent work you are daine as Covernor - a most difficult dost Frech Samuch Fred M. Harnisch Truster

Vepy To Exson Valder ou spill Council

1.0 0021710 Homer, Ak - 98603 March 24, 1997

ECEIVEN $|\Pi|$ MAR 3 1 1997

EXXON VALDEZ OIL SPILL TRUSTEE COUNCIL

Mr. Fronk Rue Commissioner At. Dept of Fish & Came 1255 W. Bth Street Juneau, At. 98803

Deor Mr. Rue,

I fully support the acquistion of the endeveloped tracks of private tedelonds located along the Home Spit and Beluga Slough through the Exxon Valdey Oil Spill Trustee Councels small parcel program. Anexe tidelonds provide uch habitat for a variety of marine organising which are ultiged by shorebuicks, waterfoul, actour wildlife and us humons. The recreational values of these tidelonds Continues to grow en importance for the people of some and for the ventors to our area, providing a high quality service to falles for Clamming, buil viewing, education and just plain relating. By the proper monogement of these tick lands, we can assist in studing that changing balance between the realection of the halinal enveronment and e sustainable lonom I also support the acquestion of the Overlock Part property through the Small Parcels program for the existing und patenual for education at these site are outstanding Frecht. Somerch Truster Fred M. Harnisch

ory To Exxon Viddez Oil Spill Council

Home, At. - 99603 March 24, 1997

Mr. Fronk Rue Commissioner At. Dept of Fish & Come 1255 W: Bth Street Juneau, At. 98803



EXXON VALDEZ OIL SPILL TRUSTEE COUNCIL

Deor Mr. Rue, I fully support the acquistion of the undeveloped tracks of private tedelonds located along the Home Spit and Beluga Slough through the Exxon Valdey Oil Spill Trustee Councels small parcel program. Aneal tidelonds provide rich habitat for a variety of marine organisins which are ultiged by sharebuicks, waterfoul, certain wildlife and us humons. The recreational values of these tidelonds Continues to grow in importance for the people of some and for the veritors to our area, providing a high quality service to falles for Clamming, buil viewing, colucation and just plain relaying. By the proper monogement of these tide londs, We can assert in studing that changing balance between the protection of the halinal enveronment and a sustainable lonom I also support the acquistion of the Treilock Part property through the small parcels program, for the existing remains and patencal for education at the site one outstanding Frecht. Samuel Trutter

Fred M. Harnisch

OPY TO EXXON Voldez Oil Spill Council

Vic Fischer, 04:26 PM 3/27/97 , Homer Spit

Date: Thu, 27 Mar 1997 16:26:42 -0900 From: afvf@UAA.ALASKA.EDU (Vic Fischer) Subject: Homer Spit X-Sender: afvf@cwolf.alaska.edu To: office of the-governor@gov.state.ak.us, frankr@fishgame.state.ak.us Dear Governor, Dear Commissioner: Please add me as another Alaskan who supports taking every possible measure to preserve and protect the Homer Spit and its approaches. I am one of these who have used and uses the area for recreation and access to other natural areas around Kachemak Bay. Please do all yo can to facilitate the preservation and restoration of the habitate of and around Homer Spit. Best personal regards, Vic Fischer Prof. Victor Fischer, University of Alaska Anchorage, Alaska 99508 USA Tel. 907-786-7718 Fax 907-786-7739 Res 907-276-7626 afvf@uaa.alaska.edu

Printed for ospic@alaska.net

1

Patricia Cue 3982 Mullikin St. Homer, AK 99603

281997

EXXON VALDEZ OIL SPILL TRUSTEE COUNCIL

March 26, 1997

Dear Mr. Rue:

Mr. Frank Rue

Commissioner

1255 W. 8th Street

Juneau, AK 99802

AK Dept. Of Fish and Game

I am a 6 year resident of Homer and am asking for your support to protect the Homer Spit and Beluga Slough from continued encroachment by industry. I am referring to the log and chip piles that cover a large portion of the Spit area.

Please support efforts to protect tidelands for migrating birds and other wildlife. In addition to protecting the tidelands for waterfowl, I ask that you keep in mind that tourism is an important revenue producer here in Homer. The next time you visit our wonderful community, take some time to view the horrible display of logs and chips on the Spit. It is a disgrace to this community and to the state of Alaska that such a pristine environment be cluttered with logs and chips.

Again, support efforts to dedicate tidelands to conservation and help us to restore this area so that it will continue offering respite for tourists and migrating birds alike.

Thank you.

Patricia Cue

Patricia Cue 3982 Mullikin St. Homer, AK 99603



EXXON VALDEZ OIL SPILL TRUSTEE COUNCIL

March 26, 1997

Dear Ms. Williams:

Ms. Deborah Williams

1689 C Street, Ste. #100

Anchorage, AK 99501

U.S. Department of the Interior

EVOS Trustee

I am a 6 year resident of Homer and am asking for your support to protect the Homer Spit and Beluga Slough from continued encroachment by industry. I am referring to the log and chip piles that cover a large portion of the Spit area.

Please support efforts to protect tidelands for migrating birds and other wildlife. In addition to protecting the tidelands for waterfowl, I ask that you keep in mind that tourism is an important revenue producer here in Homer. The next time you visit our wonderful community, take some time to view the horrible display of logs and chips on the Spit. It is a disgrace to this community and to the state of Alaska that such a pristine environment be cluttered with logs and chips.

Again, support efforts to dedicate tidelands to conservation and help us to restore this area so that it will continue offering respite for tourists and migrating birds alike.

Thank you.

Patricia Cue

Patricia Cue 3982 Mullikin St. Homer, AK 99603



EXXON VALDEZ OIL SPILL TRUSTEE COUNCIL

March 26, 1997

Honorable Tony Knowles Governor PO Box 11001 Juneau, AK 99811

Dear Governor Knowles:

I am a 6 year resident of Homer and am asking for your support to protect the Homer Spit and Beluga Slough from continued encroachment by industry. I am referring to the log and chip piles that cover a large portion of the Spit area.

Please support efforts to protect tidelands for migrating birds and other wildlife. In addition to protecting the tidelands for waterfowl, I ask that you keep in mind that tourism is an important revenue producer here in Homer. The next time you visit our wonderful community, take some time to view the horrible display of logs and chips on the Spit. It is a disgrace to this community and to the state of Alaska that such a pristine environment be cluttered with logs and chips.

Again, support efforts to dedicate tidelands to conservation and help us to restore this area so that it will continue offering respite for tourists and migrating birds alike.

<u>Thank</u> you.

Patricia Cue

P.O. Box 2994 Homer AK 99603 March 26, 1997

Ms. Deborah Williams EVOS Trustee U.S. Department of the Interior 1689 C. St. Suite #100 Anchorage, AK 99501

Dear Ms. Williams:

The Exxon Valdez Oil Spill Trustee Council has a perfect opportunity to acquire some key shorebird habitat on the Homer Spit and Beluga Slough to mitigate for damages to intertidal areas in Homer during the Exxon Valdez oil spill. The parcels under consideration on the Homer Spit are extremely important given the fast pace of development occurring on the Spit and also because remaining open space in the intertidal area is essential for maintaining this region as part of the International Shorebird Reserve Network. The lands in Beluga Slough are important wetlands near the U.S. Fish and Wildlife Service's proposed visitor center and wildlife viewing area.

All these small parcels are key recreational areas that would help protect and expand areas currently in our local planning process for habitat protection or wildlife viewing. They are important for subsistence use such as clam digging as well as for birdwatching and beach walking. We urge you to make these lands a high priority for acquisition. These are much used areas visited by thousands of visitors especially during our annual shorebird festival in May. It would be particularly poignant if acquisition of these lands could be announced at this year's shorebird festival following last year's dedication of Kachemak Bay as an International Shorebird Reserve. Thank you for your consideration.

Sincerely,

Nina Faust

Nina Faust

Edgar P. Bailey

Edgar Bailey

cc Governor Tony Knowles Commissioner Frank Rue Exxon Valdez Oil Spill Trustee Council

AWA (Scott Thomas), 07:15 AM 3/26/97 , Protect Intertidal areas on Ho

Date: Wed, 26 Mar 1997 07:15:33 -0900 (AKST) X-Sender: coopland@alaska.net To: ospic@alaska.net From: "AWA (Scott Thomas)" <coopland@Alaska.NET> Subject: Protect Intertidal areas on Homer Spit Cc: frank@fishgame.state.ak.us, office of the governor@gov.state.ak.us

To the Exxon Valdez Oil Spill Trustee council,

I urge the council to purchase lands along the Homer spit and Beluga Slough. These areas were injured by the oil spill and they should be protected from the enchroaching development. These intertidal areas support many types of recreation and provide critical habitat for birds. I am particularly concerned about the loss of bird habitat, since I value the opportunity to travel to Homer and watch for the migrating birds. The intertidal areas allow Homer to hold a shorebird festival every spring which brings in birdwatchers as well as money into Homer's economy.

The loss of more intertidal land along the Homer spit will further reduce the qualities that many visitors and tourist seek out.

1

Sincerely,

Scott Thomas 16201 Nickleen St. Anchorage, AK 99516 (907) 348-0527



EXXON VALDEZ OIL SPILL TRUSTEE COUNCIL

March 23, 1997 2428 Tulik Drive Anchorage, Alaska 99517

Hon. Tony Knowles Governor P. O. Box 11001 Juneau, Alaska 99811

Re: Homer Slough Purchase

Dear Governor:

Please consider my support for purchase of bird habitat at Homer spit through the EVOS Trustee Council's small parcel program.

I have first-hand understanding of the public value of the intertidal resources represented by the tidelands of Beluga Slough and Homer Spit. I have lead many birding trips for non-profit groups and visitors in Southcentral Alaska, and have assisted with bird education trips in the Homer Spit area. For example, I have helped the Alaska Center for the Environment's Trailside Discovery Camp bring children to the area's rich intertidal "outdoor laboratory." In April 1989 as EVOS oil approached Kachemak Bay, local tourism and conservation leaders asked me to collect baseline data on intertidal organisms. Subsequently, I lead and supported other scientific efforts in the spill-affected area from Prince William Sound to Kodiak for several years. I know that purchases of privately-owned tidelands from willing sellers in the Homer area are one of the few chances to protect similar resources within the spill-affected area.

Thank you for your support for maintaining the environmental quality of Kachemak Bay.

Sincerely,

Mike Bronson, Ph.D.

cc: Frank Rue Deborah Williams EVOS Trustee Council

A\h:\personal\vace\homer.doc\none:1

George Cutting, 08:53 PM 3/21/97 , Homer

Date: Fri, 21 Mar 97 20:53:56 UT From: "George Cutting" <puffinbase@msn.com> To: office_of_the_governor@gov.state.ak.us Cc: ospic@alaska.net Subject: Homer

Honorable Tony Knowles Governor P.O. Box 11001 Juneau, AK 99811 March 21, 1997

Dear Governor Knowles,

We support the protection of the Homer Spit and Beluga Slough critical habitat areas. These areas are unusual in that they are so readily accessible to the large number of Homer visitors. As beach walkers and bird watchers, we appreciate the importance of the Spit and the Slough to migratory bird populations.

Please use your best efforts to preserve these areas for public use.

Yours Truly,

George and Lucy

33 Yellowcote Road Oyster Bay, NY 11771

1

Cutting

n 19 Na sa

ChrsCaster@aol.com, 10:32 PM 3/18/97 , Purchase of Shoreline Habitat

.

12 8 22

From: ChrsCaster@aol.com Date: Tue, 18 Mar 1997 22:32:45 -0500 (EST) To: deborah l williams@ios.doi.gov cc: ospic@alaska.net Subject: Purchase of Shoreline Habitat in Homer, Alaska Ms. Williams, I am writing to ask that you please support the acquisition of private lands on the Homer Spit using Exxon Valdez Oil Spill funds. It has been documented that over 100,000 shorebirds make use of this area during their spring migration each year. Although it may seem that there would be many other suitable areas, for whatever reason the birds prefer this one. Unfortunately most of our wildlife is not as adaptable to our changing world as we are. When critical high use areas such as this one are lost it can have a huge impact. Areas like the Homer shoreline need to be given priority because they are important. Here in the Iowa City area we have a contingent of birders that make regular trips to Alaska for the purpose of birding. Some go every vear. Some stay for as long as six weeks. Homer is one of their destinations. One of these days I myself will be able to go and I hope that the trip will still be worth the expense. Unfortunately Alaska as a state does not have the very best reputation where the environment is concerned. They have on occasion 'sold their soul' to big business. I would personally like to see Alaska change its image. It is a wonderful treasure and it needs to be protected. I hope that the people of Alaska will feel that way too. It is essentially too late for my home state of Iowa. Through intensive agriculture, Iowa ranks last in percentage of native habitat remaining. There are very few areas where you can view birds in any numbers. Many of the birds that used to breed here were extirpated decades ago. It is not too

Printed for ospic@alaska.net

1

ChrsCaster@aol.com, 10:32 PM 3/18/97 , Purchase of Shoreline Habitat

late for Alaska. It is still young enough and wild enough to be saved if today we are willing to do the little things. This would be a good opportunity for Alaska.

Thank you for your consideration.

Sincerely, Christopher Caster Coralville, IA ChrsCaster@aol.com

ChrsCaster@aol.com, 10:12 PM 3/18/97 , Purchase of Homer Spit Habitat

「「「「「」」 「「」」 「」 「」」 「」

From: ChrsCaster@aol.com
Date: Tue, 18 Mar 1997 22:12:13 -0500 (EST)
To: frankr@fishgame.state.ak.us
cc: ospic@alaska.net
Subject: Purchase of Homer Spit Habitat

Mr. Rue,

I am writing to ask that you support the acquisition of private lands for sale on the Homer Spit using Exxon Valdez Oil Spill funds. It has been documented that well over 100,000 shorebirds make use of this area during their spring migration. Although it may seem that there are other suitable habitats for the birds, for whatever reason they have a preference for this one. Unfortunately most of our wildlife are not as adaptable to our changing world as we are. When critical high use areas like this one are lost it can have a huge impact. Areas like the Homer shoreline need to be given priority because they are important. Here in the Iowa City area we have a contingent of birders that make regular trips to locations in Alaska for the purpose of birding. Some of these individuals go every year. Some stay for as long as six weeks. One of these days I myself will be able to go and I hope that the trip will still be worth the expense. Unfortunately Alaska as a state does not have the best environmental reputation. It has on occasion 'sold its soul' to big business interests. Т would personally like to see Alaska change its image. It is a wonderful treasure and it needs to be protected. I hope that the people of Alaska will feel that way too. It is essentially too late for my home state of Iowa. We rank dead last in the percentage of native habitat remaining. As a result there are only a few places you can go to view birds in any numbers and many birds that used to breed here were extirpated decades ago. Alaska is still young

Printed for ospic@alaska.net

1

ChrsCaster@aol.com, 10:12 PM 3/18/97 , Purchase of Homer Spit Habitat

enough and wild enough to be saved, provide that the little things are taken care of to that end.

Thank you for your consideration.

Sincerely, Christopher Caster Coralville, IA ChrsCaster@aol.com



CEIV 2 0 1997

EXXON VALDEZ OIL SPILL

17 March 1997

AMERICAN BIRDING ASSOCIATION, INC., TRUSTEE CO

GREGORY S. BUTCHER *Executive Director* PO.Box 6599 • Colorado Springs, CO 80934 .719/578-9703 • FAX 719/578-1480

Commissioner Frank Rue Alaska Department of Fish and Game 1255 W 8th Street Juneau, AK 99802

Dear Commissioner,

The American Birding Association is an organization of over 19,000 recreational birders and bird conservationists. This means that we are interested in the enjoyment and preservation of wild birds.

It has come to our attention that the Exxon Valdez Oil Spill Trustee Council is in a position to consider some tracts for acquisition through its "small-parcel program" and that these tracts might include sections of the Homer Spit and Beluga Slough. The American Birding Association believes that the preservation of these intertidal lands around Kachemak Bay constitutes an appropriate candidate for acquisition, since intertidal resources (the tidal habitat and associated flora and fauna, such as clams and mussels) were badly damaged by the Exxon Valdez oil spill.

Moreover, these tidelands provide a series of valuable and high-quality recreation opportunities including wildlife viewing, bird-watching, and beach walking. This sort of recreation — an economic resource — was a service that was injured by the spill. The location in question is renowned as a staging area for migratory shorebirds, producing an uncommon avitourism attraction. In fact, the location was recognized as stopover site of 'international importance' (part of the Western Hemisphere Shorebird Reserve Network) at last year's Kachemak Bay Shorebird Festival. This means that the site hosts over 100,000 shorebirds during each spring migration. The festival itself attracts thousands of people (including many of our members) each year.

The ABA would certainly appreciate positive action on this issue. We hope you can bring the powers of your office to resolve this in favor of spending appropriate moneys from the Exxon Valdez Oil Spill fund for this purpose.

Sincerely,

Gregoly S. Butcher Executive Director

Cc: Exxon Valdez Oil Spill Trustee Council, 645 G Street, Suite 400, Anchorage, AK 99501

PRESIDENT Daniel T. Williams, Ir. VICE-PRESIDENT George G. Daniels REASURER Gerald I. Ziarnon SECRETARY Sharon Bartels DIRECTORS Peter Dunne Daphne Gemmill Frank Gill Kenn Kaufman Stanley R. Lincoln Maisel aybank R. Petersen obert'L. Pyle

Arnold Small William R. Stott, Jr. Claudia P. Wilds

EXECUTIVE DIRECTOR



AMERICAN BIRDING ASSOCIATION, INC

GREGORY S. BUTCHER Executive Director PO Box 6599 • Colorado Springs, CO 80934 719/578-9703 • FAX 719/578-1480

PRESIDENT Daniel T. Williams, Jr. VICE-PRESIDENT George G. Daniels TREASURER Gerald I. Ziarno SECRETARY Sharon Bartels

DIRECTORS Peter Dunne Daphne Gemmill Frank Gill Kenn Kaufman Stanley R. Lincoln 'Maisel laybank ...e R. Petersen Robert L. Pyle Arnold Small William R. Stott, Jr. Claudia P. Wilds

EXECUTIVE DIRECTOR Gregory S. Butcher Ms. Deborah Williams EVOS Trustee U.S. Dept. of the Interior 1689 C. Street Suite #100 Anchorage, AK 99501

17 March, 1997

Dear Ms Williams,

The American Birding Association is an organization of over 19,000 recreational birders and bird conservationists. This means that we are interested in the enjoyment and preservation of wild birds.

It has come to our attention that the Exxon Valdez Oil Spill Trustee Council is in a position to consider some tracts for acquisition through its "small parcel program" and that these tracts might include sections of the Homer Spit and Beluga Slough. The American Birding Association believes that the preservation of these intertidal lands around Kachemak Bay constitutes an appropriate candidate for acquisition, since intertidal resources (the tidal habitat and associated flora and fauna, such as clams and mussels) were badly damaged by the Exxon Valdez oil spill.

Moreover, these tidelands provide a series of valuable and high-quality recreation opportunities including wildlife viewing, bird-watching, and beach walking. This sort of recreation — an economic resource — was a service that was injured by the spill. The location in question is renowned as a staging area for migratory shorebirds, producing an uncommon avitourism attraction. In fact, the location was recognized as stopover site of 'international importance' (part of the Western Hemisphere Shorebird Reserve Network) at last year's Kachemak Bay Shorebird Festival. This means that the site hosts over 100,000 shorebirds during each spring migration. The festival itself attracts thousands of people (including many of our members) each year-

The ABA would certainly appreciate positive action on this issue. We hope you can bring the powers of your office to resolve this in favor of spending appropriate moneys from the Exxon Valdez Oil Spill fund for this purpose.

Sincerely. Greaoby S. Butcher Executive Director.

Cc: Exxon Valdez Oil Spill Trustee Council, 645 G Street Suite 400, Anchorage, AK 99501



AMERICAN BIRDING ASSOCIATION, INC

GREGORY S. BUTCHER Executive Director PO Box 6599 • Colorado Springs, CO 80934 719/578-9703 • FAX 719/578-1480

Honorable Tony Knowles Governor PO Box 11001 Juneau, AK 99881

17 March 1997

Dear Mr. Knowles,

The American Birding Association is an organization of over 19,000 recreational birders and bird conservationists. This means that we are interested in the enjoyment and preservation of wild birds.

It has come to our attention that the Exxon Valdez Oil Spill Trustee Council is in a position to consider some tracts for acquisition through its "small parcel program" and that these tracts might include sections of the Homer Spit and Beluga Slough. The American Birding Association believes that the preservation of these intertidal lands around Kachemak Bay constitutes an appropriate candidate for acquisition, since intertidal resources (the tidal habitat and associated flora and fauna, such as clams and mussels) were badly damaged by the Exxon Valdez oil spill.

Moreover, these tidelands provide a series of valuable and high-quality recreation opportunities including wildlife viewing, bird-watching, and beach walking. This sort of recreation — an economic resource — was a service that was injured by the spill. The location in question is renowned as a staging area for migratory shorebirds, producing an uncommon avitourism attraction. In fact, the location was recognized as stopover site of 'international importance' (part of the Western Hemisphere Shorebird Reserve Network) at last year's Kachemak Bay Shorebird Festival. This means that the site hosts over 100,000 shorebirds during each spring migration. The festival itself attracts thousands of people (including many of our members) each year.

The ABA would certainly appreciate positive action on this issue. We hope you can bring the powers of your office to resolve this in favor of spending appropriate moneys from the Exxon Valdez Oil Spill fund for this purpose.

Sincerely.

Gregory S. Butcher Executive Director

Cc: Exxon Valdez Oil Spill Trustee Council, 645 G Street Suite 400, Anchorage, AK 99501

RESIDENT Daniel /T. Williams, Ir VICE-PRESIDENT George G. Daniels TREASURER Gerald I. Ziarno SECRETARY Sharon Bartels DIRECTORS. Peter Dunne Daphne Gemmill Frank Gill Kenn Kaufman Stanley R. Lincoln Maisel laybank R. Petersen L. Pyle Amold Small William R. Stott, Ir. Claudia P. Wilds

EXECUTIVE DIRECTOR Gregory S. Butcher

Justin, Texas. 17 March 1997

Honorable long Knowles. Lovernor of Alaska P.O. Box 11001 Junian, alaska, 99811

stear Sir: It has come to my attention that the City of Homer, the Tweet For Public Lands (TPL) and the Kachemak Heritage Land Trust are working to obtain protection for small pascele of privatiland around the Nomer Spit and Beluga Slough. I hope you woild give your support to this effort, Future generations should enjoy the beauty and the richness of the area. I have visited Homer and consider it to be worthy of protection and natural enhancement. The shorebirds, the food resources which can still be harvested and the beach walking are unique to this smallarea. Nature lovers hope to contime to observe the beauty of this area. Sencerely yours, A orothy Kabisch 2200 W. North Loop Blod. - apt #125 austin Tx. 787.56-2304

austin, Texas 17 march 1997 Mr. Frank Gue, Commissioner Alaska Dept. of Fishand Game 1255 W. 8th Street Juneau, aK-99802 Dear Sir. of write to you in support of efforts of the City of Homer, the Trust for Public Lands, and the Machemak Bay Heritage Land Trust, The Homer area is beautiful and attractive, as well as appealing to developers. In my visite during recent years & notice establishments crowding in on the Spit, spoiling the joys of beachwalking, and encroaching on habitat for shorebi your support for establishing protected areas around the Spit and Belega slough will benefit future generations who can inherit continuing food resources, growth of habitat for shorebirds, and the natural teauty of that area, Sincerelyyours, Dorothy Kabisch 2200 W. north Loop Blod. apl#125 austin, D. 78756-2304

17 March 1997 10fs. Deborah Hilliams EVOS'Irustee U.S. Department of Interior 1989 C' Street, Suite #100 anchorage, AK-99501 Dear Mrs. Itilliams, lam supporting the efforts of the <u>Cityof Homer</u>, the Trust for Public Lands, and Kachemak Bay Heritage Land trust. The Homerarea is beautiful and attractive, as well as appealing developers. In my visits during recent years & notice establishments crowding in on the Spit, spoiling the joys of beach walking, and encroaching on habitat for shorebirds. your support for establishing protected areas around the Spit and Beluga Slough will benefit future generations who inherit continuing food resources, growth of habitat for shorebirds, and the natural beauty of that area. Sincerely yours, Dorothy Kabisch 2200 W. North Loop Blid, aph.#125 Austin, Nr. 78756-2304

Justin, Myus

Agemmill@aol.com, 09:50 AM 3/17/97 , No Subject

From: Agemmill@aol.com Date: Mon, 17 Mar 1997 09:50:14 -0500 (EST) To: ospic@alaska.net Subject: No Subject

Following is the email letter I just sent to Gov. Knowles. Hope it helps.

Honorable Tony Knowles

Governor

P.O. Box 11001

Juneau, AK 99881

Dear Governor Knowles:

I am one of the bird watchers who spent \$6 billion in the US last year on my

hobby/obsession.

Please take positive action to ensure that the Exxon Valdez Oil Spill Trustee Council acquires tracts in sections of the Homer Spit and Beluga Slough.

These intertidal lands are excellent candidates for acquisition, since intertidal resources were badly damaged by the Valdez oil spill in 1989.

As well, these tidelands provide a series of high-quality recreation opportunities -- including wildlife viewing, bird-watching, and beach This sort of recreation -- an economic resource -- was a walking. service that was injured by the spill. The Beluga Slough/Homer Spit location is renowned as a staging area for migratory shorebirds, producing an avitourism attraction uncommon elsewhere. In fact, the location was recognized as stopover site of 'international importance at last year's Kachemak Bay Shorebird Festival.

Thank you for taking action to ensure that Alaska remains a highly desirable destination for bird watchers and the billions of dollars we spend on avitourism.

1

Arlene Gemmill

Agemmill@aol.com, 09:50 AM 3/17/97 , No Subject

861 Clayton Street San Francisco, CA 94117 agemmill@aol.com

999 - 183) 2009

•

Curtis Smith, 10:03 PM 3/14/97 , Protection of Tidelands in Hom

Date: Fri, 14 Mar 1997 22:03:52 -0800 From: Curtis Smith <ascas1@UAA.ALASKA.EDU> Subject: Protection of Tidelands in Homer To: office_of_the_governor@gov.state.ak.us, frankr@fishgame.state.ak.us,

deborah_1_williams@ios.doi.gov Cc: ospic@alaska.net, Curtis Smith <ascas1@UAA.ALASKA.EDU> Reply-to: ascas1@UAA.ALASKA.EDU

March 14, 1997

My wife and I fully support the acquisition of tideland tracts in the Homer area through the Exxon Valdez Oil Spill Trustee Council's small parcel program. We regularly visit Homer, and thoroughly enjoy a variety

of recreational activities, including the annual Shorebird Festival and

walks throughout Homer's intertidal regions. Each time upon arrival, whether it be on our own or with friends and family from Outside, we can

not help but marvel at the uniqueness of the Homer area. To insure this

pleasure not only for future visitors, but for my wife and myself, please give serious consideration to our request. Thank you very much for your time.

1

Sincerely, Curtis and Stacy Smith

141 N. Lane St. Anchorage, AK 99508 (907)279-2355



John Wenger, 03:34 PM 3/14/97 , Homer spit

Date: Fri, 14 Mar 1997 15:34:30 -0800 From: John Wenger <gowild@Alaska.NET> Organization: Dell Computer Corporation To: ospic@alaska.net Subject: Homer spit

а

Dear Sir/Madame, I have just been informed that the Homer Spit land is in jeopardy as

staging area for shorebirds. As a former Homer resident, I know the area well with its value as shorebird habitat. Also, as a former ADF&G wildlife biologist and now teaching natural history classes

for UAA, I feel strongly that certain sections should be permanently protected. Also, I take my bird class to Homer in May specifically to see the shorebirds and to show the value of these lands to the needs of

the various shorebird species. Please consider these lands for acquisition. Their protection is needed. John Wenger



PROVIDING SCIENTIFIC INFORMATION ABOUT BIRDS

American Ornithologists' Union

Association of Field Ornithologists



Cooper Ornithological Society

Pacific Seabird Group

Raptor Research Foundation

Wilson Ornithological Society

Governor Tony Knowles PO Box 11001 Juneau, AK 998**\$**1

Dear Governor Knowles:

March 13, 1997

EXXON VALDEZ OIL SPILL TRUSTEE COUNCIL

The Ornithological Council represents the 5,000 ornithologists and students of bird life in North America, organized into seven scientific professional societies. We ask you to support the before the Exxon Valdez Oil Spill Trustee Council to purchase critical tidelands along the Homer Spit and in the Beluga Slough.

These intertidal lands provide essential bird habitat, especially for migrating shorebirds. They are world known for the concentrations of migrating birds. Migrating birds by the tens if not hundreds of thousands use the tidelands as a critical feeding ground to put on fat essential for their long migratory journeys. The resources that they provide can not be replaced as it is impossible to create new habitats with these resources. Because the 1989 oil spill significantly damaged intertidal systems in Alaska, it is appropriate to use the Exxon funds for the acquisition of these tidelands in the context of mitigation.

The Homer Spit and Beluga Slough provide significant scientific resources for the study of bird migration and the physiological and behavioral processes involved in the migratory activity.

They also provide significant recreational opportunities as well. A few years ago, the American Ornithologists' Union held its annual meeting in Fairbanks. Many of our members extended their stay in Alaska to pursue birdwatching and other ecotourism activities. I personally have visited the Kenai peninsula to observe your birds and other wildlife.

Birdwatching provides major tourism revenue to Alaska. Thousands of birdwatchers journey to the Homer area each year and there is a Kachemak Bay Shorebird Festival. There are also opportunities for other recreational pursuits such as clam digging, hiking, and fishing.

The Exxon Valdez Oil Spill Trustee Council has an important opportunity to restore intertidal resources through its small parcel program by funding acquisition of these areas.

E.A. Schreiber, Ph.D. Executive Director 4109 Komes Court Alexandria, VA 22306 (703) 768-6726 Fax (703) 768-9010 Email Schreiber£@aol.com http://www.nmnh.si.edu/BIRDNET

E. Blockstein, Ph.D. han of the Board 1725 K St., NW, Suite 212 Washington, DC 20006-1401 (202) 628-1731 Fax (202) 628-4311 Email OC@CNIE.org http://www.nmnh.si.edu/BIRDNET

The ithological Council



PROVIDING SCIENTIFIC INFORMATION ABOUT BIRDS

American Ornithologists' Union

Association of Field Ornithologists

Waterbird Society

Cooper Ornithological Society

Pacific Seabird Group

Raptor Research Foundation

Wilson Ornithological Society

Mr. Frank Rue Commissioner Alaska Dept. of Fish and Game 1255 W. 8th St. Juneau, AK 99802

Dear Commisioner Rue:

The Ornithological Council represents the 5,000 ornithologists and students of bird life in North America, organized into seven scientific professional societies. We ask you to support the before the Exxon Valdez Oil Spill Trustee Council to purchase critical tidelands along the Homer Spit and in the Beluga Slough.

These intertidal lands provide essential bird habitat, especially for migrating shorebirds. They are world known for the concentrations of migrating birds. Migrating birds by the tens if not hundreds of thousands use the tidelands as a critical feeding ground to put on fat essential for their long migratory journeys. The resources that they provide can not be replaced as it is impossible to create new habitats with these resources. Because the 1989 oil spill significantly damaged intertidal systems in Alaska, it is appropriate to use the Exxon funds for the acquisition of these tidelands in the context of mitigation.

The Homer Spit and Beluga Slough provide significant scientific resources for the study of bird migration and the physiological and behavioral processes involved in the migratory activity.

They also provide significant recreational opportunities as well. A few years ago, the American Ornithologists' Union held its annual meeting in Fairbanks. Many of our members extended their stay in Alaska to pursue birdwatching and other ecotourism activities. I personally have visited the Kenai peninsula to observe your birds and other wildlife.

Birdwatching provides major tourism revenue to Alaska. Thousands of birdwatchers journey to the Homer area each year and there is a Kachemak Bay Shorebird Festival. There are also opportunities for other recreational pursuits such as clam digging, hiking, and fishing.

Lagard E. Blockstein, Ph.D. Chairman of the Board 1725 K St., NW, Suite 212 Washington, DC 20006-1401 (202) 628-1731 Fax (202) 628-4311 Email OC@CNIE.org http://www.nmnh.si.edu/BIRDNET

E.A. Schreiber, Ph.D. Executive Director 4109 Komes Court Alexandria, VA 22306 (703) 768-6726 Fax (703) 768-9010 Email Schreiber£@aol.com http://www.nmh.si.edu/BIRDNET

March 13, 1997

n, ages might pro-

to estimate te

The ithological Council



PROVIDING SCIENTIFIC INFORMATION ABOUT BIRDS

American Ornithologists' Union

Association of Field Ornithologists



Cooper Ornithological Society

Pacific Seabird Group

Raptor Research Foundation

Wilson Ornithological Society

Ms. Deborah Williams EVOS Trustee U.S. Dept. of Interior 1689 C St., Suite 100 Anchorage, AK 99802

Dear Ms. Williams:

The Ornithological Council represents the 5,000 ornithologists and students of bird life in North America, organized into seven scientific professional societies. We ask you to support the before the Exxon Valdez Oil Spill Trustee Council to purchase critical tidelands along the Homer Spit and in the Beluga Slough.

These intertidal lands provide essential bird habitat, especially for migrating shorebirds. They are world known for the concentrations of migrating birds. Migrating birds by the tens if not hundreds of thousands use the tidelands as a critical feeding ground to put on fat essential for their long migratory journeys. The resources that they provide can not be replaced as it is impossible to create new habitats with these resources. Because the 1989 oil spill significantly damaged intertidal systems in Alaska, it is appropriate to use the Exxon funds for the acquisition of these tidelands in the context of mitigation.

The Homer Spit and Beluga Slough provide significant scientific resources for the study of bird migration and the physiological and behavioral processes involved in the migratory activity.

They also provide significant recreational opportunities as well. A few years ago, the American Ornithologists' Union held its annual meeting in Fairbanks. Many of our members extended their stay in Alaska to pursue birdwatching and other ecotourism activities. I personally have visited the Kenai peninsula to observe your birds and other wildlife.

Birdwatching provides major tourism revenue to Alaska. Thousands of birdwatchers journey to the Homer area each year and there is a Kachemak Bay Shorebird Festival. There are also opportunities for other recreational pursuits such as clam digging, hiking, and fishing.

The Exxon Valdez Oil Spill Trustee Council has an important opportunity to restore intertidal resources through its small parcel program by funding acquisition of these areas.

E.A. Schreiber, Ph.D. Executive Director 4109 Komes Court Alexandria, VA 22306 (703) 768-6726 Fax (703) 768-9010 Email SchreiberE@aol.com http://www.nmnh.si.edu/BIRDNET

i. Blockstein, Ph.D. an of the Board 1725 K St., NW, Suite 212 Washington, DC 20006-1401 (202) 628-1731 Fax (202) 628-4311 Email OC@CNIE.org http://www.nmnh.si.edu/BIRDNET March 13, 1997

The Ornithological

March 13, 1997

PROVIDING SCIENTIFIC INFORMATION ABOUT BIRDS

American Ornithologists' Union

Association of Field Ornithologists

Colonial Waterbird Society

i umithologicai Society

Pacific Seabird Group

Raptor Research Foundation

Wilson Ornithological Society

Mr. Frank Rue Commissioner Alaska Dept. of Fish and Game 1255 W. 8th St. Juneau, AK 99802

Dear Commisioner Rue:

The Ornithological Council represents the 5,000 ornithologists and students of bird life in North America, organized into seven scientific professional societies. We ask you to support the before the Exxon Valdez Oil Spill Trustee Council to purchase critical tidelands along the Homer Spit and in the Beluga Slough.

These intertidal lands provide essential bird habitat, especially for migrating shorebirds. They are world known for the concentrations of migrating birds. Migrating birds by the tens if not hundreds of thousands use the tidelands as a critical feeding ground to put on fat essential for their long migratory journeys. The resources that they provide can not be replaced as it is impossible to create new habitats with these resources. Because the 1989 oil spill significantly damaged intertidal systems in Alaska, it is appropriate to use the Exxon funds for the acquisition of these tidelands in the context of mitigation.

The Homer Spit and Beluga Slough provide significant scientific resources for the study of bird migration and the physiological and behavioral processes involved in the migratory activity.

They also provide significant recreational opportunities as well. A few years ago, the American Ornithologists' Union held its annual meeting in Fairbanks. Many of our members extended their stay in Alaska to pursue birdwatching and other ecotourism activities. I personally have visited the Kenai peninsula to observe your birds and other wildlife.

Birdwatching provides major tourism revenue to Alaska. Thousands of birdwatchers journey to the Homer area each year and there is a Kachemak Bay Shorebird Festival. There are also opportunities for other recreational pursuits such as clam digging, hiking, and fishing.

D Selockstein, Ph.D. n of the Board St., NW, Suite 212 ngton, DC 20006-1401 (202) 628-1731 Fax (202) 628-4311 Email OC@CNIE.org http://www.mmh.si.edu/BIRDNET

1977 A 1997 A RAME A SOFFICE

E.A. Schreiber, Ph.D. Executive Director 4109 Komes Court Alexandria, VA 22306 (703) 768-6726 Fax (703) 768-9010 Email SchreiberE@aol.com http://www.nmnh.si.edu/BIRDNET The purchase of the private areas being considered by the Trustee Council would greatly complement the efforts of the City of Homer to dedicate some of its tidelands to conservation. We would urge your support for the acquisition of Homer Spit and Beluga Slough by the Exxon Valdez Oil Spill Trustee Council.

Sincerely, Ble F

÷ź

David E. Blockstein, Ph.D. Chairman

RECEIVED MAR 1 7 1997 DEPT. OF FISH & GAME COMMISSIONER'S OFFICE Dear Mr. Rue The City of Homer is taking steps to dedicate some of its tidelands to conservation, but the adjacent undeveloped land is in jeopardy without the action of the Instee council, EVOS. Please use your power to protect & preserve the Hemer Spit and Beluga Slough. It's an area of unequaled ADDRESS ON REVERSE SIDE Time. Sarah B.

Bx 2326 SEWARO, AK 99664

PHOTO BY: G. RANDALL

Luke Cole, 05:31 PM 3/13/97 , Acquire lands at Homer Spit Date: Thu, 13 Mar 1997 17:31:46 -0800 (PST) X-Sender: crpe@pop.igc.org To: The Honorable Tony Knowles <office of the governor@gov.state.ak.us>, Frank Rue <frankr@fishgame.state.ak.us>, Deborah Williams <deborah l williams@ios.doi.gov>, Exxon Valdez Oil Spill Trustee Council <ospic@alaska.net> From: Luke Cole <crpe@igc.apc.org> Subject: Acquire lands at Homer Spit Sender: crpe@igc.org Dear friends: I am a birder who has visited Alaska to see your wonderful birds -and spend my birding tourist dollars, as do many thousands of people each vear. One of the prime birding areas that many people come to is the Homer Spit. I have been alerted that key parcels of private land in the Homer Spit and Beluga Slough region are available from willing sellers. I urge you to support the acquisition of these lands through the small-parcel program of the Exxon Valdez Oil Spill Trustee Council. Since intertidal resources were badly damaged by the oil spill, the preservation of these lands is a highly appropriate use of funds. Moreover, recreation -- including having birders like me visit -is a key Alaskan economic resource that was damaged by the spill. Alaskans would benefit from this acquisition. The importance of birdwatchers to the state's economy cannot be underestimated. Birdwatching is the most popular pastime in the United States. There are currently 65 million birdwatchers in America, and the number is growing rapidly. These people tend to be highly educated and have disposable income available for travel to birding destinations. I hope that you move quickly to make these acquisitions. Thank you for your time and consideration.

Printed for ospic@alaska.net

1

Luke Cole, 05:31 PM 3/13/97 , Acquire lands at Homer Spit

Luke Cole San Francisco, CA crpe@igc.apc.org

2

Janice Schofield, 10:51 AM 3/13/97 , land acquisition

Date: Thu, 13 Mar 1997 10:51:52 +0000 From: Janice Schofield <herbscho@Alaska.NET> Organization: Gardensong Herbs To: ospic@alaska.net Subject: land acquisition

Dear Trustees,

Following is a copy of the letter I have sent to Honorable Tony Knowles,

Mr. Frank Rue, and Ms. Deborah Williams regarding acquisition of lands on Homer Spit/Beluga Slough. I commend you for the acquisitions the Council has made to date and heartily encourage this addition.

As you are well aware, intertidal resources were severely injured by the

Exxon Valdex oil spill. Amongst the lands affected, were lands on Homer

Spit and Beluga Slough. The opportunity is now at hand to "restore" these intertidal resources via habitat acquisition. The City of Homer,

in concert with the Kachemak Heritage Land Trust, are working to protect

key parcels of private land in these areas. The Trust for Public Land (TPL) is also nominating tracts for acquisition through the Exxon Valdex

Trustee Council small parcel program.

As the Nature Conservancy has long been aware, conservation is most effective when the "big picture" is addressed. Please encourage the Trustees to fund the TPL nominated tracts so that these tidelands can be

effectively preserved. These lands provide high-quality recreation, including clam digging, birdwatching, and recreation (all "services" injured by the spill). Homer Spit has approximately 200,000 visitors annually; visitors and residents would benefit greatly from this acquisition.

1

Janice Schofield herbscho@alaska.net

George Matz, 09:50 AM 3/13/97 , [Fwd: Homer Spit Tidelands]

Date: Thu, 13 Mar 1997 09:50:25 -0900 From: George Matz <geomatz@Alaska.NET> Organization: Eco Analysis To: ospic@alaska.net Subject: [Fwd: Homer Spit Tidelands] Content-Disposition: inline

X-Mozilla-Status: 0001 Message-ID: <33284B08.1BD0@alaska.net> Date: Thu, 13 Mar 1997 09:44:24 -0900 From: George Matz <geomatz@alaska.net> Organization: Eco Analysis X-Mailer: Mozilla 2.01KIT (Win95; U) MIME-Version: 1.0 To: deborah_1_williams@ios.doi.gov CC: rebeccaw@oilspill.gov.state.ak.us Subject: Homer Spit Tidelands Content-Type: text/plain; charset=us-ascii Content-Transfer-Encoding: 7bit

Anchorage Audubon Society

P.O. Box 101161 Anchorage, AK. 99510

March 13, 1997

Ms. Deborah Williams EVOS Trustee U.S. Department of Interior 1689 C St. Anchorage, AK 99501

Dear Ms. Williams:

The Anchorage Audubon Society requests your support of the proposal by the Trust for Public Land, the City of Homer, and the Kachemak Heritage Land Trust to the Exxon Valdez Oil Spill Trustee Council to purchase some relatively small but very important parcels of privately owned land in Beluga Slough and on the Homer Spit, an area impacted by the oil spill. The tidelands in this area are rich with clams, mussels, and other intertidal organisms and, for this reason, provide a critical staging area for migrating shorebirds. In fact this area has been designated both a Western Hemisphere Shorebird

1

George Matz, 09:50 AM 3/13/97 , [Fwd: Homer Spit Tidelands]

Reserve Network site as well as a State Critical Habitat Area. It attracts over 100,000 shorebirds during spring migration and is the reason for the very popular Kachemak Bay Shorebird Festival, a major tourism event for the area. These tidelands have both significant ecological and economic values and would greatly complement other publicly owned lands in the adjacent area. Purchase of these lands would make a significant contribution to the mission of the Exxon Valdez Oil Spill Trustee Council.

Thank you for considering our request.

Sincerely,

George Matz President

cc Exxon Valdez Oil Spill Trust Council



George Matz, 09:49 AM 3/13/97 ; [Fwd: Homer Spit Tidelands]

Date: Thu, 13 Mar 1997 09:49:45 -0900 From: George Matz <geomatz@Alaska.NET> Organization: Eco Analysis To: ospic@alaska.net Subject: [Fwd: Homer Spit Tidelands] Content-Disposition: inline

X-Mozilla-Status: 0001 Message-ID: <332849A1.73A0@alaska.net> Date: Thu, 13 Mar 1997 09:38:25 -0900 From: George Matz <geomatz@alaska.net> Organization: Eco Analysis X-Mailer: Mozilla 2.01KIT (Win95; U) MIME-Version: 1.0 To: frankr@fishgame.state.ak.us CC: rebeccaw@oilspill.gov.state.ak.us Subject: Homer Spit Tidelands Content-Type: text/plain; charset=us-ascii Content-Transfer-Encoding: 7bit

Anchorage Audubon Society

P.O. Box 101161 Anchorage, AK. 99510

March 13, 1997

Frank Rue, Commissioner Alaska Department of Fish and Game 1255 W. 8th Street Juneau, AK 99802

Dear Commissioner Rue:

The Anchorage Audubon Society requests your support of the proposal by the Trust for Public Land, the City of Homer, and the Kachemak Heritage Land Trust to the Exxon Valdez Oil Spill Trustee Council to purchase some relatively small but very important parcels of privately owned land in Beluga Slough and on the Homer Spit, an area impacted by the The tidelands in this area are rich with clams, mussels, oil spill. and other intertidal organisms and, for this reason, provide a critical staging area for migrating In fact this area has been designated both a Western shorebirds. Hemisphere Shorebird Reserve Network site as well as a State Critical Habitat Area. Ιt

George Matz, 09:49 AM 3/13/97 , [Fwd: Homer Spit Tidelands]

attracts over 100,000 shorebirds during spring migration and is the reason for the very popular Kachemak Bay Shorebird Festival, a major tourism event for the area. These tidelands have both significant ecological and economic values and would greatly complement other publicly owned lands in the adjacent area. Purchase of these lands would make a significant contribution to the mission of the Exxon Valdez Oil Spill Trustee Council.

Thank you for considering our request.

Sincerely,

George Matz President

cc Exxon Valdez Oil Spill Trust Council

Ornithological Coun, 11:00 AM 3/13/97, Acquisition of tidelands at Ho

X-Sender: box570@mail.crosslink.net Date: Thu, 13 Mar 1997 11:00:55 To: office_of_the_governor@gov.state.ak.us From: Ornithological Council <oc@cnie.org> Subject: Acquisition of tidelands at Homer Spit and Beluga Slough Cc: frankr@fishgame.state.ak.us, deborah_1_williams@ios.doi.gov, ospic@alaska.net

Governor Tony Knowles PO Box 11001 Juneau, AK 99811

March 13, 1997

Dear Governor Knowles:

The Ornithological Council represents the 5,000 ornithologists and students of bird life in North America, organized into seven scientific professional societies. We ask you to support the before the Exxon Valdez Oil Spill Trustee Council to purchase critical tidelands along the Homer Spit and in the Balware Clearch

the Beluga Slough.

These intertidal lands provide essential bird habitat, especially for migrating shorebirds. They are world known for the concentrations of migrating birds. Migrating birds by the tens if not hundreds of thousands

use the tidelands as a critical feeding ground to put on fat essential for

their long migratory journeys. The resources that they provide can not be

replaced as it is impossible to create new habitats with these resources.

Because the 1989 oil spill significantly damaged intertidal systems in Alaska, it is appropriate to use the Exxon funds for the acquisition of

these tidelands in the context of mitigation.

The Homer Spit and Beluga Slough provide significant scientific resources for the study of bird migration and the physiological and behavioral processes involved in the migratory activity.

They also provide significant recreational opportunities as well. A few years ago, the American Ornithologists' Union held its annual meeting

Printed for ospic@alaska.net



1

Ornithological Coun, 11:00 AM 3/13/97, Acquisition of tidelands at H ϕ

in Fairbanks. Many of our members extended their stay in Alaska to pursue birdwatching and other ecotourism activities. I personally have visited the Kenai peninsula to observe your birds and other wildlife. Birdwatching provides major tourism revenue to Alaska. Thousands of birdwatchers journey to the Homer area each year and there is a Kachemak Bay Shorebird Festival. There are also opportunities for other recreational pursuits such as clam digging, hiking, and fishing. The Exxon Valdez Oil Spill Trustee Council has an important opportunity to restore intertidal resources through its small parcel program by funding acquisition of these areas. The purchase of the private areas being considered by the Trustee Council would greatly complement the efforts of the City of Homer to dedicate some of its tidelands to conservation. We would urge your support for the acquisition of Homer Spit and Beluga Slough by the Exxon Valdez Oil Spill Trustee Council. Sincerely, David E. Blockstein, Ph.D. Senior Scientist David E. Blockstein, Ph.D. Chair The Ornithological Council 1725 K St. NW #212 Washington, DC 20006-1401 202-530-5810; fax 202-628-4311 New phone number as of Nov. 13: 202-530-5810 OC@CNIE.org http://www.nmnh.si.edu/BIRDNET "Providing Scientific Information about Birds"

2



March 12, 1997

Mr. Frank Rue Commissioner AK Department of Fish and Game 1255 W. 8th Street Juneau, AK 99802

Dear Mr. Rue,

On behalf of Defenders of Wildlife, I am writing to urge your support in protecting very important shorebird habitat in the area of Homer, Alaska. We urge your positive action on using funds available from the Exxon Valdez Oil Spill Trust to support the Kachemak Heritage Land Trust's protection of key habitat. Defenders of Wildlife, a national conservation organization with nearly 200,000 members and supporters, is active in bird conservation programs around the nation.

We understand that the Exxon Valdez Oil Spill Trustee Council is seriously considering applying funds to acquire, through the 'small parcel program', key tracts of shorebird habitat at the Homer Spit and Beluga Slough. For several reasons, we endorse using available funds for these acquisitions. First, these particular intertidal areas were badly damaged by the oil spill in 1989, therefore, protection of these key tracts through acquisition is a particularly appropriate use of those funds.

Second, these tidelands attract tourists and recreationists who enjoy the opportunity to view the huge numbers of shorebirds that rely on this habitat. This tourism, which has minimal impact on the birds, provides economic benefits to the area. Income from tourism decreased in the area as a result of the oil spill, making this assistance to that sector of the region's economy particularly justified.

Finally, the importance of this area for the shorebirds themselves must not be overlooked. This area is a Western Hemisphere Shorebird Reserve Network site (hosting over 100,000 shorebirds each spring), a designated State Critical Habitat, and the location for the Kachemak Bay Shorebird Festival.

Defenders of Wildlife would certainly appreciate positive action on this issue. The time to act is now.

Sincerely,


Laura Hood Policy Analyst

12

MAR | 6 1997 October of A GAMAE State (Annual State CEFFICE

National Headquarters 1101 Fourteenth Street, NW Suite 1400 Washington, DC 20005-5605 Telephone 202-682-9400 Fax 202-682-1331





Kachemak Bay Wilderness Lodge

Ms. Deborah Williams EVOS 1689 C St. #100 Anchorage, 99501

3/12/97

Dear Ms. Williams,

We are asking you to support the Trust for Public Land, the City of Homer, and Kachemak Heritage Land Trust in their efforts to secure some of the last privately owned parcels of land on the Homer Spit and Beluga Slough. These parcels are valuable intertidal lands and tidelands that provide valuable food sources for, bird populations, thereby allowing high-quality recreation for Alaskans and tourists. This land can be important habitat acquisition with the conservation efforst of the City of Homer . This Critical Habitat Area of Kachemak Bay has seen too much developmental pressure in the last several years.

We hope the Trustee Council will give these parcels serious consideration. We are counting on your support. Thank you.

Respectfully yours,

Diane McBile

Michael and Diane McBride

Copy for distribution to the Council -

Diane and Michael McBride • China Poot Bay • P.O. Box 956 • Homer, Alaska 99603 • USA • (907) 235-8910 Nationally and Internationally Honored Accommodations and Services

Kachemak Bay Wilderness Lodge

Commissioner F. Rue ADFG 1255 W. 8th St. Juneau, AK. 99802

3/12/97

Dear Commissioner Rue,

We are asking you to support the Trust for Public Land, the City of Homer, and Kachemak Heritage Land Trust in their efforts to secure some of the last privately owned parcels of land on the Homer Spit and Beluga Slough. These parcels are valuable intertidal lands and tidelands that provide valuable food sources for bird populations, thereby allowing high-quality recreation for Alaskans and tourists. This land can be important habitat acquisition with the conservation efforst of the City of Homer. This Critical Habitat Area of Kachemak Bay has seen too much developmental pressure in the last several years.

We hope the Trustee Council will give these parcels serious consideration. We are counting on your support. Thank you.

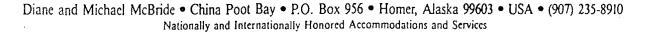
Respectfully yours,

in McBuide

Michael and Diane McBride

風話 1 4 1997

HAGAME ERS OFFICE





Massachusetts Audubon Society

Center for Biological Conservation 208 South Great Road Lincoln, Massachusetts 01773 (617) 259-9500

March 12, 1997

Honorable Tony Knowles Governor P.O. Box 11001 Juneau, AK 99811

72591040

Dear Governor Knowles,

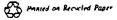
It has recently come to my attention that a wonderful opportunity currently exists for you to support an important conservation initiative that is presently pending in the Homer area of southcoastal Alaska. I am specifically referring to Homer Spit and the efforts that the Trust for Public Land (TPL) and the City of Homer and Kachemak Heritage Land Trust are making to acquire public land areas in Beluga Slough and along Homer Spit.

From a personal perspective, both as a bird tour leader and ornithologist who has brought Massachusetts Audubon Society natural history tour groups to Alaska for the past five years, as well as from the point of view of a member of the Board of Directors of the American Birding Association, there seems to exist a wonderful opportunity to preserve in perpetuity some areas of outstanding importance to both recreational use and to migratory birds, especially shorebirds.

The area intertidal areas in the vicinity of Beluga Slough and Homer took a real hit from the *Exxon Valdez* oil spill, and the area continues to be beleaguered by pressure from various industrial developers whose interests could permanently jeopardize the recovery of the fragile and biologically valuable intertidal areas in the Homer Spit area.

Homer Spit and its extensive intertidal areas, are critically valuable resources, not just as part of Alaska's great wildlife treasure, but also to the people who come, as I do, from great distances to observe and appreciate the beauty and the spectacle that is southern Alaska in late spring. The very existence of the Kachemak Bay Shorebird Festival is ample testament to the importance the Homer area represents to the local economy and ecotourism industry! Remember, economic assets can be measured in various ways.





Keeping these thoughts in mind, even though they seem to "come from afar", I strongly urge you to support the TPL's efforts to nominate for land acquisition intertidal areas in the Homer Spit area through the use of the *Exxon Valdez* Oil Spill Trustee Council's small parcel program. With the same enlightened spirit that has directed certain previous appropriations toward acquiring valuable intertidal lands despoiled by the *Exxon Valdez* oil spill, I would hope that the Trustee Council would support the current effort to preserve as much of the Homer Spit as funding opportunities allow.

Thank you for seriously considering this matter and its importance to not just the residents of the Homer area, but also to the many visitors who annually come to your great state to appreciate it in all of it glory.

Sincerely, Wayne K. Kell

Wayne R. Petersen Field Ornithologist



22 WINTER ST. RED #2

MIDDLEBORO, MA 02346

The Commonwealth of Massachusetts Division of FISHERIES AND WILDLIFE

25.

TELEPHONE

(617) 947-0218 (H)

WOLF TRAP HILL , R. F. D. No. 22 Winter Stree Middleborough, Massachusetts, 0

KATHLEEN S. ANDERSON

Mr. Frank Rue, Commissioner Alaska Dept. of Fish and Game 1255 West 8th Street Juneau, AK 99811

Dear Commissioner Rue:

Both my father and his eldest brother traveled to Alaska in the last decade of the 1800s, attracted by your beautiful wilderness and the diversity and abundance of wildlife. My father was unable to stay but my uncle remained in the Ketchikan area until he was an old man.

I, too, have visited Alaska, timing my travels to coincide with the concentrations and migrations of wildlife, particularly birds. One of my favorite memories is of time spent on the Kenai Peninsula, searching for shorebirds on the Homer Spit and taking boats from there to find seabirds we never see here on the East coast. The area is wellknown to increasing numbers of ardent birdwatchers who travel world-wide seeking bird concentrations such as are found in Homer.

Need I point out that birds have become BIG BUSINESS? Birders generate billions of dollars of economic activity wherever birds are found in predictable numbers. And they are a renewable resource as long as their needed habitats are preserved. Increased bird populations ensure a variety of recreational opportunities and economic benefits to nearby communities, as long as the birds continue to come at traditional times.

I understand that the Trust for Public Land, the City of Homer and the Lachemak Heritage Land Trust are working to obtain some key pieces of private land from willing sellers in the Beluga Slough and along the Spit. Funds obtained through the Exxon Valdez Oil Spill Trustee Council have been used already for several valuable land acquisitions in other places, but the opportunity to protect the Beluga Slough and the Homer Spit has arisen only recently and must be acted upon quickly.

Intertidal resources suffered badly as a result of the oil spill. This opportunity to preserve tidelands along the spit and slough must not be allowed to slip away for this habitat and the flora and fauna it supports will, if preserved, support high-quality recreation indefinitely for as long as local communities can provide accomodations for the thousands of Alaskan residents and visitors who will seek such beauty. Renewable resources provide for much more stable economies than do the traditional boom-and-bust cycles that accompany resource extraction.

On behalf of all who love Alaska, both residents and non-residents, please do what you can to encourage and accomplish this opportunity to restore intertidal resources through habitat acquisition and thus make something of permanent benefit result from the tragedy of the infamous Exxon Valdez oil spill.


Very truly yours, hter (indus Kathleen S. Anderson

· 新潟市 〒 6 1997

Section SH & GAME



EXXON VALDEZ OIL SPILL



WOLF TRAP HILL FARM 22 WINTER STREET MIDDLEBOROUGH, MA 02346

12 March 1997

Wolf Trap Hill Farm

TRUSTEE COUNCIL Honorable Tony Knowles Governor P.O. Box 11001 Juneau, AK 99811

Dear Governor Knowles:

Both my father and his eldest brother traveled to Alaska in the last decade of the 1800s, attracted by your beautiful wilderness and the diversity and abundance of wildlife. My father was unable to stay but my uncle remained in the Ketchikan area until he was an old man.

I, too, have visited Alaska, timing my travels to coincide with the concentrations and migrations of wildlife, particularly birds. One of my favorite memories is of time spent on the Kenai Peninsula, searching for shorebirds on the Homer Spit and taking boats from there to find seabirds we never see here on the East coast. The area is wellknown to increasing numbers of ardent birdwatchers who travel world-wide seeking bird concentrations such as are found in Homer.

Need I point out that birds have become BIG BUSINESS? Birders generate billions of dollars of economic activity wherever birds are found in predictable numbers. And they are a renewable resource as long as their needed habitats are preserved. Increased bird populations ensure variety of recreational opportunities and economic benefits to nearby communities, as long às the birds continue to come at traditional times.

I understand that the Trust for Public Land, the City of Homer and the Lachemak Heritage Land Trust are working to obtain some key pieces of private land from willing sellers in the Beluga Slough and along the Spit. Funds obtained through the Exxon Valdez Oil Spill Trustee Council have been used already for several valuable land acquisitions in other places, but the opportunity to protect the Beluga Slough and the Homer Spit has arisen only recently and must be acted upon quickly.

Intertidal resources suffered badly as a result of the oil spill. This opportunity to preserve tidelands along the spit and slough must not be allowed to slip away for this habitat and the flora and fauna it supports will, if preserved, support high-quality recreation indefinitely for as long as local communities can provide accomodations for the thousands of Alaskan residents and visitors who will seek such beauty. Renewable resources provide for much more stable economies than do the traditional boom-and-bust cycles that accompany resource extraction.

On behalf of all who love Alaska, both residents and non-residents, please do what you can to encourage and accomplish this opportunity to restore intertidal resources through habitat acquisition and thus make something of permanent benefit result from the tragedy of the infamous Exxon Valdez oil spill.

Very truly yours, alpheen S. Undun

Kathleen S. Anderson

CC: ExxonValder Oil Spill Trustee Conniel

Cathi Pelletier, 05:34 PM 3/12/97 , RE: EVOS Funds for Intertidal

The set of the presence of the second of

To: office_of_the_governor@gov.state.ak.us (The Honorable Tony Knowles)

Cc: frankr@fishgame.state.ak.us (Frank Rue),

Dear Sir:

I am an avid birder. I frequently travel to see birds. I plan to visit the Lower Rio Grande Valley of Texas and the Seattle/Tacoma area of Washington this year. Within the next 2 years, I plan to make a trip to Alaska.

To me, one of highlights of a visit to Alaska would be the excellent shorebird habitat in the Homer area. This is a critical staging area for migrating shorebirds, hosting over 100,000 shorebirds each spring. The Kachemak Bay Shorebird Festival celebrates this remarkable natural event.

I have been alerted that key parcels of private land in the Homer Spit and Beluga Slough region are available from willing sellers. I urge you to support the acquisition of these lands through the small-parcel program of the Exxon Valdez Oil Spill Trustee Council. Since intertidal resources were badly damaged by the oil spill, the preservation of these lands is a highly appropriate use of funds. Moreover, recreation -including tourism --is a key Alaskan economic resource that was damaged by the spill. Alaskans would benefit from this acquisition. The importance of

birders to the state's economy should not be underestimated. Birdwatching is the

most popular pastime in the United States.

According to the U.S. Fish and Wildlife Service, 76 million Americans watched, photographed and fed birds and other wildlife in 1991. This generated nearly \$40 billion in economic activity, supported 766,000 jobs, and resulted in \$3 billion in state and federal tax revenues. \$7.5

1

billion was travel-related expenditures.

Cathi Pelletier, 05:34 PM 3/12/97 , RE: EVOS Funds for Intertidal

The number of birders is growing rapidly. Birders tend to be welleducated and have disposable income available for travel to birding destinations.

2

I strongly encourage you to make this worthwhile investment in Alaska's economic future.

Sincerely,

Cathi Pelletier Heronwing@juno.com Waterbury, CT Member, The American Birding Association Member, The Cornell Laboratory of Ornithology Member, The Nature Conservancy

KerrieK@aol.com, 01:03 PM 3/12/97 , Intertidal Wetlands

From: KerrieK@aol.com
Date: Wed, 12 Mar 1997 13:03:18 -0500 (EST)
To: ospic@alaska.net
Subject: Intertidal Wetlands

Exxon Valdez Oil Spill Trustee Council 645 G Street Suite 400 Anchorage, AK 99501

Council Trustees:

The following letter has been sent to:

Honorable Tony Knowles Governor P.O. Box 11001 Juneau, AK 99881 office of the governor@gov.state.ak.us

Mr. Frank Rue Commissioner AK Department of Fish and Game 1255 W. 8th Street Juneau, AK 99802 frankr@fishgame.state.ak.us

Ms. Deborah Williams EVOS Trustee U.S. Dept. of the Interior 1689 C. Street Suite #100 Anchorage, AK 99501 deborah l williams@ios.doi.gov

Homer Spit and Beluga Slough would be excellent considerations for Exxon Valdez Oil Spill Trustee Council land acquisition through the 'small parcel program'. Oil spill funds are intended for "preservation of intertidal lands"; since intertidal resources were badly damaged by the oil spill, these lands are well suited for inclusion. These parcels also yield high-quality recreation opportunities: beach activities, wildlife viewing and bird-watching. This site is well know as a staging area for migratory shorebirds, and the Kachemak Bay Shorebird Festival is an internationally renowned ecotourism destination. This sort of recreation, an economic resource, was a service impacted by the spill.

Printed for ospic@alaska.net

1

KerrieK@aol.com, 01:03 PM 3/12/97 , Intertidal Wetlands

Northern Virginia Bird Club is the Washington DC area chapter of the Virginia Society of Ornithology. We sponsor 150 local field trips each year for our 700 plus members. Many of us travel widely to see birds. Alaska, despite the distance, is a prime destination. Our group would very much like to see this accomplished.

2

Sincerely,

Kerrie L. Kirkpatrick, President, Northern Virginia Bird Club AVCON Wildlife Information 3413 Surrey Lane, Falls Church, VA 22042 703-560-4950 FAX:560-5532 KerrieK@aol.com

John Riley, 01:26 AM 3/12/97 , Homer Spit

Date: Wed, 12 Mar 1997 01:26:51 -0500
From: John Riley <JRILEY@compuserve.com>
Subject: Homer Spit
To: Tony Knowles <office_of_the_governor@gov.state.ak.us>
Cc: EVOS Trustee Council <ospic@alaska.net>

化合于 化乙酸

I am writing in support of preserving the intertidal resources of the Homer Spit by inclusion in the EVOS small parcel program. This is an invaluable highly visible Alaskan resource which is rapidly vanishing with development of the spit. My family and I visit the area every year and my daughter has gained knowledge and an appreciation of marine life in this natural outdoor classroom. I urge the EVOS to protect this land for all Alaskans.

John Riley



1

X-Sender: rcreshkoff@pop.mindspring.com Date: Wed, 12 Mar 1997 06:45:14 -0500 To: office_of_the_governor@gov.state.ak.us From: Rebekah Creshkoff <rcreshkoff@mindspring.com> Subject: EVOS Funds for Intertidal Lands in the Homer Spit/Beluga Slough Region Cc: ospic@alaska.net

The Honorable Tony Knowles Governor P.O. Box 11001 Juneau, AK 99881

Dear Governor Knowles:

I co-chair the Conservation Committee of the Linnaean Society of New York, the oldest organization dedicated to the study of natural history in the U.S. We have an active membership of more than 500 people, virtually all of whom are avid birdwatchers. Many frequently travel to see birds. They are "avitourists." Indeed, our field trip committee is rapidly expanding its list out-of-state destinations, and a trip to Alaska is definitely under consideration. To an avitourist, one of highlights of a visit to Alaska is the prime shorebird habitat in the Homer vicinity. This is an important staging area for migrating shorebirds, hosting in excess of 100,000 shorebirds each spring. Indeed, the Kachemak Bay Shorebird Festival capitalizes on this remarkable natural event. I have been alerted that key parcels of private land in the Homer Spit and Beluga Slough region are available from willing sellers. I urge you to support the acquisition of these lands through the small-parcel program of the Exxon Valdez Oil Spill Trustee Council. Since intertidal resources were badly damaged by the oil spill, the preservation of these lands is a highly appropriate use of funds. Moreover, recreation -- including avitourism -is a key Alaskan economic resource that was damaged by the spill.

Printed for ospic@alaska.net

1

Alaskans would benefit from this acquisition. The importance of birdwatchers to the state's economy cannot be overestimated. Birdwatching is the most popular pastime in the United States. There are currently 65 million birdwatchers in America, and the number is growing rapidly. These people tend to be highly educated and have disposable income available for travel to birding destinations.

ь.

2

I strongly encourage you to make this worthwhile investment in Alaska's economic future.

Sincerely, Rebekah Creshkoff The Linnaean Society of New York 15 West 77th Street New York, NY 10024

cc: Exxon Valdez Oil Spill Trustee Council

Printed for ospic@alaska.net

in the service of the

X-Sender: rcreshkoff@pop.mindspring.com Date: Wed, 12 Mar 1997 06:45:17 -0500 To: frankr@fishgame.state.ak.us From: Rebekah Creshkoff <rcreshkoff@mindspring.com> Subject: EVOS Funds for Intertidal Lands in the Homer Spit/Beluga Slough Region Cc: ospic@alaska.net

法、管理の許ない

Mr. Frank Rue Commissioner AK Department of Fish & Game 1255 W. 8th Street Juneau, AK 99802

Dear Commissioner Rue:

I co-chair the Conservation Committee of the Linnaean Society of New York, the oldest organization dedicated to the study of natural history in the U.S. We have an active membership of more than 500 people, virtually all of whom are avid birdwatchers. Many frequently travel to see birds. They are "avitourists." Indeed, our field trip committee is rapidly expanding its list out-of-state destinations, and a trip to Alaska is definitely under consideration. To an avitourist, one of highlights of a visit to Alaska is the prime shorebird habitat in the Homer vicinity. This is an important staging area for migrating shorebirds, hosting in excess of 100,000 shorebirds each spring. Indeed, the Kachemak Bay Shorebird Festival capitalizes on this remarkable natural event. I have been alerted that key parcels of private land in the Homer Spit and

Beluga Slough region are available from willing sellers. I urge you to support the acquisition of these lands through the small-parcel

program of the Exxon Valdez Oil Spill Trustee Council. Since intertidal resources were

badly damaged by the oil spill, the preservation of these lands is a highly appropriate use of funds. Moreover, recreation -- including

1

avitourism --

is a key Alaskan economic resource that was damaged by the spill.

Alaskans would benefit from this acquisition. The importance of birdwatchers to the state's economy cannot be overestimated. Birdwatching is the most popular pastime in the United States. There are currently 65 million birdwatchers in America, and the number is growing rapidly. These people tend to be highly educated and have disposable income available for travel to birding destinations.

2

I strongly encourage you to make this worthwhile investment in Alaska's economic future.

Sincerely, Rebekah Creshkoff The Linnaean Society of New York 15 West 77th Street New York, NY 10024

cc: Exxon Valdez Oil Spill Trustee Council

X-Sender: rcreshkoff@pop.mindspring.com Date: Wed, 12 Mar 1997 06:45:22 -0500 To: deborah_l_williams@ios.doi.gov From: Rebekah Creshkoff <rcreshkoff@mindspring.com> Subject: EVOS Funds for Intertidal Lands in the Homer Spit/Beluga Slough Region Cc: ospic@alaska.net

Ms. Deborah Williams Exxon Valdez Oil Spill Trustee U.S. Dept. of the Interior 1689 C. Street, Ste. 100 Anchorage, AK 99501

Dear Ms. Williams:

this

I co-chair the Conservation Committee of the Linnaean Society of New York. the oldest organization dedicated to the study of natural history in the U.S. We have an active membership of more than 500 people, virtually all. of whom are avid birdwatchers. Many frequently travel to see birds. They are "avitourists." Indeed, our field trip committee is rapidly expanding its list out-of-state destinations, and a trip to Alaska is definitely under consideration. To an avitourist, one of highlights of a visit to Alaska is the prime shorebird habitat in the Homer vicinity. This is an important staging area for migrating shorebirds, hosting in excess of 100,000 shorebirds each spring. Indeed, the Kachemak Bay Shorebird Festival capitalizes on

I have been alerted that key parcels of private land in the Homer Spit and Beluga Slough region are available from willing sellers. I urge you to support the acquisition of these lands through the small-parcel program of the Exxon Valdez Oil Spill Trustee Council. Since intertidal resources were badly damaged by the oil spill, the preservation of these lands is a highly appropriate use of funds. Moreover, recreation -- including avitourism --

Printed for ospic@alaska.net

remarkable natural event.

1

is a key Alaskan economic resource that was damaged by the spill. Alaskans would benefit from this acquisition. The importance of birdwatchers to the state's economy cannot be overestimated. Birdwatching is the most popular pastime in the United States. There are currently 65 million birdwatchers in America, and the number is growing rapidly. These people tend to be highly educated and have disposable income available for travel to birding destinations.

I strongly encourage you to make this worthwhile investment in Alaska's economic future.

Sincerely, Rebekah Creshkoff The Linnaean Society of New York 15 West 77th Street New York, NY 10024

cc: Exxon Valdez Oil Spill Trustee Council

Marty Michener, 07:31 AM 3/12/97 , Land Purchases for Shorebird P

Date: Wed, 12 Mar 1997 07:31:50 -0800 From: Marty Michener <marty@mich.mv.com> Reply-To: marty@mich.mv.com Organization: MIST Software Associates To: Frank Rue <frankr@fishgame.state.ak.us> CC: Exxon Valdez Oil Spill Trustee Council <ospic@alaska.net> Subject: Land Purchases for Shorebird Protection

بالاسترياط المعاطية والمع

Dear Mr. Rue:

March 12, 1997

Although I have never been to Alaska, my son-in-law has bicycled from Massachusetts to your fair state. I am a PhD in ornithology from Harvard and am currently preparing a computer-based field guide to all 2000 birds on the AOU checklist - ranging from Panama to Alaska. My family just returned Sunday from a very successful two-week bird watching trip to Belize, costing us nearly \$4000.

Shoreline habitat is of critical importance to hundreds of these species. After breeding in the tundra of North America, many rely on the tiny coastline sand and marsh habitats for their annual migration. Many bird watchers become tourists to see these remarkable events, probably providing a large revenue for coastal cities and towns, yet hidden from conventional economic surveys.

I urge you to make use of the Exxon-Valdez funds to purchase local lands abutting the coast to keep these migrations intact - that of the birds using them for millenia and those of the birding tourists yet to come.

Sincerely,

Marty Michener, Ph.D. 42.73N, 71.53W marty@mich.mv.com MIST Software Associates 75 Hannah Drive, Hollis, NH 03049 (603)-598-1605 (FAX 889-8388)

cc: Exxon Valdez Oil Spill Trustee Council



1

Marty Michener, 07:34 AM 3/12/97 , Land Purchase in Alaska for Sh

Date: Wed, 12 Mar 1997 07:34:10 -0800 From: Marty Michener <marty@mich.mv.com> Reply-To: marty@mich.mv.com Organization: MIST Software Associates To: Deborah Williams <deborah_l_williams@ios.doi.gov> CC: Exxon Valdez Oil Spill Trustee Council <ospic@alaska.net> Subject: Land Purchase in Alaska for Shorebirds

Dear Ms. Williams:

March 12, 1997

1

Although I have never been to Alaska, my son-in-law has bicycled from Massachusetts to your fair state. I am a PhD in ornithology from Harvard and am currently preparing a computer-based field guide to all 2000 birds on the AOU checklist - ranging from Panama to Alaska. My family just returned Sunday from a very successful two-week bird watching trip to Belize, costing us nearly \$4000.

Shoreline habitat is of critical importance to hundreds of these species. After breeding in the tundra of North America, many rely on the tiny coastline sand and marsh habitats for their annual migration. Many bird watchers become tourists to see these remarkable events, probably providing a large revenue for coastal cities and towns, yet hidden from conventional economic surveys.

I urge you to make use of the Exxon-Valdez funds to purchase local lands abutting the coast to keep these migrations intact - that of the birds using them for millenia and those of the birding tourists yet to come.

Sincerely,

Marty Michener, Ph.D. 42.73N, 71.53W marty@mich.mv.com MIST Software Associates 75 Hannah Drive, Hollis, NH 03049 (603)-598-1605 (FAX 889-8388)

cc: Exxon Valdez Oil Spill Trustee Council

Martin Reid, 08:13 AM 3/12/97 , EVOS Funds for Intertidal Land

A COMPANY OF A

Dear Sir/Madam,

I operate a Texas-based travel agency dedicated to birdwatching travel - I am also a keen birder. Within the United States Alaska is one of the top three destinations for birdwatchers, and within Alaska the Homer Spit area is a vital "must see" element of almost every planned itinerary - largely due to the fantastic array of migratory shorebirds found on the intertidal flats. I have been informed that key parcels of private land in the Homer Spit and Beluga Slough region are available from willing sellers. I urge you support the acquisition of these lands through the small-parcel program of the Exxon Valdez Oil Spill Trustee Council. Since intertidal resources were badly damaged by the oil spill, the preservation of these lands is a highly appropriate use of funds. Moreover, recreation -- including avitourism -is a key Alaskan economic resource that was damaged by the spill. Alaskans would benefit from this acquisition. The importance of birdwatchers to the state's economy cannot be underestimated. Birdwatching is the most popular pastime in the United States. There are currently 65 million birdwatchers in America, and the number is growing rapidly -

if fact birdwatching is THE FASTED GROWING HOBBY IN THE UNTIED STATES. These people tend to be highly educated, environmentally aware, and have disposable income available for travel to birding destinations.

1

Martin Reid, 08:13 AM 3/12/97 , EVOS Funds for Intertidal Land

Alaska faces a unique challenge in balancing the economic necessities with a careful stewardship of the fabulous natural resources within its borders. I strongly encourage you to make this worthwhile investment in Alaska's environmental and economic future.

Respectfully, Martin Reid Birding Consultant, Clockwork Travel, 5210 Pershing Ave, Fort Worth, Texas 76107

cc: Exxon Valdez Oil Spill Trustee Council

Richard Wood, 07:40 AM 3/12/97 , No Subject

X-Sender: pawood@mail.azstarnet.com Date: Wed, 12 Mar 1997 07:40:26 -0700 To: office of the governor@gov.state.ak.us From: Richard Wood <pawood@azstarnet.com> Cc: frankr@fishgame.state.ak.us, deborah l williams@ios.doi.gov, ospic@alaska.net I have visited the great state of Alaska many times on business and for pleasure. The issue of Homer Spit etc. came to our attention and we ask the state of Alaska carefully consider the purchase of available land on the spit for the future generations to observe the migration pheonoma both on the land and in the water. Alaska represents natural beauty not available in the lower 48. To an avitourist, one of highlights of a visit to Alaska is the prime shorebird habitat in the Homer vicinity. This is an important staging area for migrating shorebirds, hosting in excess of 100,000 shorebirds each spring. Indeed, the Kachemak Bay Shorebird Festival capitalizes on this remarkable natural event. I have been alerted that key parcels of private land in the Homer Spit and Beluga Slough region are available from willing sellers. I urge you to support the acquisition of these lands through the small-parcel program of the Exxon Valdez Oil Spill Trustee Council. Since intertidal resources were badly damaged by the oil spill, the preservation of these lands is a highly appropriate use of funds. Moreover, recreation -- including avitourism -is a key Alaskan economic resource that was damaged by the spill. Alaskans would benefit from this acquisition. The importance of birdwatchers to the state's economy cannot be underestimated. Birdwatching is the most popular pastime in the United States. There are currently 65 million birdwatchers in America, and the number is growing rapidly. These people tend to be highly educated and have disposable income available for

Printed for ospic@alaska.net

1

Richard Wood, 07:40 AM 3/12/97 , No Subject

travel to birding destinations.

I strongly encourage you to make this worthwhile investment in Alaska's economic future.

Thank you for your consideration in this matter. Dick Wood Tucson, AZ pawood@azstarnet.com En la tierra del sol y el cactus saguaro

ish he

Printed for ospic@alaska.net

2

Thede Tobish, 08:45 PM 3/11/97 , Homer Purchase

Date: Tue, 11 Mar 1997 20:45:08 +0000 From: Thede Tobish <tgt@Alaska.NET> To: frankr@fishgame.state.ak.us CC: ospic@alaska.net Subject: Homer Purchase

Frank-Recently found out that the Trustees were considering a recommendation for acquisition of intertidal areas near Homer. I would

like to weigh in my opinion that this would represent a wise use of Oil

Spill restoration funds since this is a high profile, active human use recreation area. It would serve as a prime example site for the restoration council. These intertidal areas are used by locals all year, by visitors mostly in the summer and most importantly, by scores of visiting birdwatchers who visit the Homer area each year as part of the organized commercial bird tour business. I estimate that each year

at least 30 organized commercial (and some "local club" groups) visit Alaska and easily comprise several hundred individuals. What better way

to educate these visitors, who would already be sensitive to the spill and impacts they might have read about, with a restoration site in the midst of areas these groups regularly visit. There are few if any such

heavily used birding sites in the spill affected area that offer the potential of these Homer flats. Please support the acquisition of these

acres not simply for the restoration/protection of prime waterbird habitat, but for the educational value they offer a growing group of users.

1

Thanks for your consideration, Frank.

Thede Tobish Anchorage

Ctschaefer@aol.com, 04:57 PM 3/11/97 , Homer Spit and Beluga Slough

From: Ctschaefer@aol.com
Date: Tue, 11 Mar 1997 16:57:34 -0500 (EST)
To: frankr@fishgame.state.ak.us, ospic@alaska.net
Subject: Homer Spit and Beluga Slough

Dear Mr. Rue:

I understand that the Exxon Valdez Oil Spill Trustee Council is in a position to consider some tracts for acquisition through the "small parcel program" and that these tracts might include intertidal lands bordering Homer Spit and Beluga Slough. To acquire and preserve these particular lands would be an appropriate expenditure of funds, since intertidal resources were badly damaged by the oil spill. Moreover, these tidelands provide a variety of high-quality recreation opportunities including bird-watching, wildlife viewing, and beach walking. This sort of recreation -- an economic resource -- is a service that was injured by the spill. The area is internationally. renowned as a staging area for migratory shorebirds and therefore constitutes a tourism attraction uncommon elsewhere. I urge you to support the use of small parcel program funds to preserve the intertidal lands bordering Homer Spit and Beluga Slough.

1

Sincerely,

C. Thomas Schaefer



Ctschaefer@aol.com, 04:54 PM 3/11/97 , Homer Spit and Beluga Slough

From: Ctschaefer@aol.com
Date: Tue, 11 Mar 1997 16:54:23 -0500 (EST)
To: deborah_l_williams@ios.doi.gov, ospic@alaska.net
Subject: Homer Spit and Beluga Slough

Dear Ms. Williams:

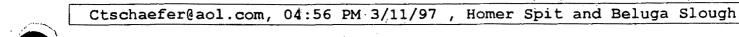
I understand that the Exxon Valdez Oil Spill Trustee Council is in a position to consider some tracts for acquisition through the "small parcel program" and that these tracts might include intertidal lands bordering Homer Spit and To acquire and preserve these particular lands would Beluga Slough. be an appropriate expenditure of funds, since intertidal resources were badly damaged by the oil spill. Moreover, these tidelands provide a variety of high-quality recreation opportunities including bird-watching, wildlife viewing, and beach walking. This sort of recreation -- an economic resource -- is a service that was injured by the spill. The area is internationally renowned as a staging area for migratory shorebirds and therefore constitutes a tourism attraction uncommon elsewhere. I urge you to support the use of small parcel program funds to preserve the intertidal lands bordering Homer Spit and Beluga Slough.

1

Sincerely,

C. Thomas Schaefer

"增加有限的"。这个事情的错



From: Ctschaefer@aol.com
Date: Tue, 11 Mar 1997 16:56:18 -0500 (EST)
To: office_of_the_governor@gov.state.ak.us, ospic@alaska.net
Subject: Homer Spit and Beluga Slough

Dear Governor Knowles:

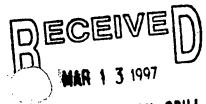
I understand that the Exxon Valdez Oil Spill Trustee Council is in a position to consider some tracts for acquisition through the "small parcel program" and that these tracts might include intertidal lands bordering Homer Spit and Beluga Slough. To acquire and preserve these particular lands would be an appropriate expenditure of funds, since intertidal resources were badly damaged by the oil spill. Moreover, these tidelands provide a variety of high-quality recreation opportunities including bird-watching, wildlife viewing, and beach walking. This sort of recreation -- an economic resource -- is a service that was injured by the spill. The area is internationally renowned as a staging area for migratory shorebirds and therefore constitutes a tourism attraction uncommon elsewhere. I urge you to support the use of small parcel program funds to preserve the intertidal lands bordering Homer Spit and Beluga Slough.

1

Sincerely,

C. Thomas Schaefer





EXXON VALDEZ OIL SPILL TRUSTEE COUNCIL

909 Mission Rd. Kodiak, AK 99615

10 March, 1997

Ms. Deborah Williams EVOS Trustee U.S. Department of the Interior 1689 C St, Suite 100 Anchorage, AK 99501

Dear Ms. Williams,

I first spent time on the Homer Spit in 1970. My trips back to Homer in recent years have been infrequent, so every time I go back I am amazed at the phenomenal rate of development of the Spit. I urge the EVOS Trustees to spend money acquiring tidelands for bird habitat, open space, etc. in Beluga Slough and on the Homer Spit before it is too late!!! From the looks of it you don't have too much time left!

I live in Kodiak and am very supportive of the acquisitions you have made in my area and those you may make in the future (Termination Point, Long Island). I guess I am willing to have you jack up the priority of the Beluga Slough and Homer Spit tidelands on the acquisition list, even at the expense of parcels closer to where I live!!!

Cheers,

Richard Madutol

Richard MacIntosh

cc: Honorable Tony Knowles Mr. Frank Rue members EVOS Trustee Council UNIVERSITY OF CALIFORNIA, SANTA BARBARA





SANTA BARBARA + SANTA CRUZ

DEPARTMENT OF ECOLOGY, EVOLUTION & MARINE BIOLOGY PHONE: (805) 893-3511 FAX: (805) 893-4724

SANTA BARBARA, CALIFORNIA 93106-9610

March 10, 1997

Mr. Frank Rue Commissioner AK Dept. of Fish and Game 1255 W. 8th Street Juneau, AK 99802

Dear Mr. Rue:

tid

This letter supports the efforts of the Trust for Public Land, the City of Homer and Kachemak Heritage Land, to protect parcels of private land in Beluga Slough and along Homer Spit.

In 1993 I visited Homer and was impressed with the opportunities for tourists to enjoy many educational and research activities. I took the field trip to Peterson Bay for viewing tide-pools, walked the Homestead Trail just opened by Kachemak Heritage and Land Trust and was invited to view sea birds and mammals from a private boat.

My association with Alaska spans more than 40 years. I've witnessed the transition of Alaska from territory to State, from emphasis on exploitation activities to a fast-growing awareness of the opportunities for tourism. Homer Spit and environs is an area of priceless value for serious ornithological research as well as recreational tourism.

I urge you to support the protection of Homer tidelands from pressure of commercial development. To preserve, for public benefit, lands of natural, recreational and cultural values will benefit the public for generations. As Will Rogers once said: "Invest in the land. They're not making land anymore."

Sincerely,

Barbara B. Delitable

Barbara B. DeWolfe Professor of Zoology, Emeritus

HER 1 6 1997 DEFT: OF HEH & GAME DUMATIBBIONER'S OFFICE

UNIVERSITY OF CALIFORNIA, SANTA BARBARA

BERKELEY . DAVIS . IRVINE . LOS ANGELES . RIVERSIDE . SAN DIEGO . SAN FRANCISCO

SANTA BARBARA . SANTA CRU

DEPARTMENT OF ECOLOGY, EVOLUTION & MARINE BIOLOGY PHONE: (805) 893-3511 FAX: (805) 893-4724

SANTA BARBARA, CALIFORNIA 93106-9610

March 10, 1997

Ms. Deborah Williams EVOS Trustee U. S. Department of Interior 1689 C Street, Suite #100 Anchorage, AK 99501

EXXON VALDEZ OIL SPILL TRUSTEE COUNCIL

Dear Ms. Williams:

This letter supports the efforts of the Trust for Public Land, the City of Homer and Kachemak Heritage Land, to protect parcels of private land in Beluga Slough and along Homer Spit.

In 1993 I visited Homer and was impressed with the opportunities for tourists to enjoy many educational and research activities. I took the field trip to Peterson Bay for viewing tide-pools, walked the Homestead Trail just opened by Kachemak Heritage and Land Trust and was invited to view sea birds and mammals from a private boat.

My association with Alaska spans more than 40 years. I've witnessed the transition of Alaska from territory to State, from emphasis on exploitation activities to a fast-growing awareness of the opportunities for tourism. Homer Spit and environs is an area of priceless value for serious ornithological research as well as recreational tourism.

I urge you to support the protection of Homer tidelands from pressure of commercial development. To preserve, for public benefit, lands of natural, recreational and cultural values will benefit the public for generations. As Will Rogers once said: "Invest in the land. They're not making land anymore."

Sincerely,

Barbara B. DeWolfe Professor of Zoology, Emeritus

tid

UNIVERSITY OF CALIFORNIA, SANTA BARBARA

BERKELEY . DAVIS . IRVINE . LOS ANGELES . RIVERSIDE . SAN DIEGO . SAN FRANCISCO



SANTA BARBARA · SANTA CRUZ

DEPARTMENT OF ECOLOGY, EVOLUTION & MARINE BIOLOGY PHONE: (805) 893-3511 FAX: (805) 893-4724 SANTA BARBARA, CALIFORNIA 93106-9610

March 10, 1997

Honorable Tony Knowles Governor P. O. Box 11001 Juneau, AK 99811

Dear Governor Knowles:

This letter supports the efforts of the Trust for Public Land, the City of Homer and Kachemak Heritage Land, to protect parcels of private land in Beluga Slough and along Homer Spit.

In 1993 I visited Homer and was impressed with the opportunities for tourists to enjoy many educational and research activities. I took the field trip to Peterson Bay for viewing tide-pools, walked the Homestead Trail just opened by Kachemak Heritage and Land Trust and was invited to view sea birds and mammals from a private boat.

My association with Alaska spans more than 40 years. I've witnessed the transition of Alaska from territory to State, from emphasis on exploitation activities to a fast-growing awareness of the opportunities for tourism. Homer Spit and environs is an area of priceless value for serious ornithological research as well as recreational tourism.

I urge you to support the protection of Homer tidelands from pressure of commercial development. To preserve, for public benefit, lands of natural, recreational and cultural values will benefit the public for generations. As Will Rogers once said: "Invest in the land. They're not making land anymore."

Sincerely,

Barbara B. DeWolfe Professor of Zoology, Emeritus

tjd



March 10, 1997

Molly McCammon, Executive Director Exxon Valdez Oil Spill Trustee Council 645 G. Street, Suite 402 Anchorage, Alaska 99501

Dear Ms. McCammon,

Kachemak Heritage Land Trust (KHLT) wishes to express its strong support for the acquisition of land submitted in three packages of proposals from the Trust for Public Land. These packages include lands which are both highly valuable as habitat for species injured by the oil spill, and as popular recreation areas. I would like to take this opportunity to briefly explain the nusual and precedent-setting nature of this project, since it might bear merit where further nportant decisions will be made.

Over the past few years, KHLT has created a comprehensive conservation stategy based on intensive mapping of natural, recreational and cultural values and the threats impacting them. The maps revealed that the highest priority in the southern Kenai Peninsula was the intertidal lands of the Homer Spit and Beluga Slough. KHLT has not had the resources to protect these lands simply by purchase, and when an opportunity arose to involve the national Trust for Public Land (TPL) in the preservation of these important places, we gladly took advantage of it. TPL is currently assisting in a collaborative effort with the City of Homer and Kachemak Heritage Land Trust to achieve cooperative protection of resources very dear to both resident's and visitors's hearts and to this community's long-term economic well-being.

Because of strong and consistant interest over the years from the local community in preserving the Homer Spit, the City of Homer has made a serious commitment to conservation by working with KHLT to finalize a very restrictive and perpetual conservation easement on 26 acres of shorebird habitat. In the process of working through the details of this project, KHLT encouraged the City in adopting a new conservation zone classification which we hope will grow to include most of the remaining municipal lands on the Spit.

We appreciate the Trustee Council's consideration of this important habitat and recreation preservation project. Thank you for this wonderful opportunity to help make such a positive impact on the future of this spectacular place.

Sincerely, RANNA

Barbara Seaman Executive Director



March 10, 1997 Exxon Valdez OIL SPILL TRUSTEE COUNCIL

EXXON VALDEZ OIL SPILL TRUSTEE COUNCIL

Dear Sirs:

645 G Street, Suite 400

Anchorage, Alaska 99501

I am writing, somewhat belatedly, in support of the privately owned tidelands on the Homer Spit being acquired for public lands with access to these productive tidelands and intertidal ecosystems.

PO Box 1281 Homer, Alaska 99603

During the public discussions last week when you folks made us all very happy by agreeing to purchase our wonderful "Overlook Park" acreage, you asked Pam Brodie if we had any ideas on what moneys might be used to purchase the parcels out on the Homer Spit and in our Slough area. One suggestion has occurred to me this past week in answer to this question. It was indicated during that same public discussion that the property which lies just to the East of the Overlook Park parcel was still in the negotiating stages. This surprised me a bit as the owner had turned down an extremely generous offer from EVOS some months back. This man had to be legally restrained by the City of Homer because he put in a very poor roadway on this property without obtaining any of the necessary permits. While there are a few small portions of this parcel which would compliment the Overlook Park property (Most notably the mouth of the creek draining the Park), much of the rest is perhaps more suitable to careful and legal development as homesites.

I would suggest that the excessively large sums needed to obtain this property might better be used to acquire the Spit and Slough properties.

In notifying him (I believe the owner's name is Bullock or Bullard) next time, you might suggest to him that if he is willing, the Kachemak Heritage Land Trust is ready to work with him at any time to put easements of his choosing on any of the steep and otherwise inaccessible portions of this property. He might then realize some income tax advantages. One of KHLT's Goals is to acquire any lands which are contiguous to lands already preserved, such as the Overlook Park Property.

As you probably know, the City of Homer is already working on an easement on 26 acres of Spit Property which lies next to the large parcels that EVOS and TPL are working on at present. Setting these parcels aside for Public Recreation is extremely important and this may be the last opportunity to do so.

Thank You

Richard W. Tyler.

Exxon Valdez Oil Spill Trustee Council

645 G Street, Suite 401, Anchorage, AK 99501-3451 907/278-8012 fax: 907/276-7178



March 14, 1997

Richard W. Tyler P.O. Box 1281 Homer Alaska 99603

Dear Mr. Tyler:

Thank you for your recent letter of comment in regard to the Trustee Council small parcel program.

As you are perhaps aware, the Trustee Council took action at its last meeting to make a formal offer to purchase the KEN 55/Overlook Park parcel. It is our hope that this fair market value offer will be accepted and that this parcel can be acquired and protected. Your comments and suggestion regarding the nearby KEN 12/Baycrest parcel have been forwarded to the state's lead negotiator who is working on this parcel nomination.

Your comments concerning the recent Homer Spit and Beluga Slough nominations by the Trust for Public Lands are also appreciated and a copy of your letter will be provided to each of the Trustee Council members.

Sincerely,

Wally M. Cam

Molly McCammon **Executive** Director



Federal Trustees U.S. Department of Interior Alaska Department of Fish and Game U.S. Department of Agriculture Alaska Department of Environmental Conservation National Oceanic and Almospheric Administration Alaska Department of Law

State Trustees

PO Box 1281 Homer, Alaska 99603 March 10, 1997

21.212.0022.22

Exxon Valdez OIL SPILL TRUSTEE COUNCIL 645 G Street, Suite 400 Anchorage, Alaska 99501

Dear Sirs:

I am writing, somewhat belatedly, in support of the privately owned tidelands on the Homer Spit being acquired for public lands with access to these productive tidelands and intertidal ecosystems.

During the public discussions last week when you folks made us all very happy by agreeing to purchase our wonderful "Overlook Park" acreage, you asked Pam Brodie if we had any ideas on what moneys might be used to purchase the parcels out on the Homer Spit and in our Slough area. One suggestion has occurred to me this past week in answer to this question. It was indicated during that same public discussion that the property which lies just to the East of the Overlook Park parcel was still in the negotiating stages. This surprised me a bit as the owner had turned down an extremely generous offer from EVCS some months back. This man had to be legally restrained by the City of Homer because he put in a very poor roadway on this property without obtaining any of the necessary permits. While there are a few small portions of this parcel which would compliment the Overlook Park property (Most notably the mouth of the creek draining the Park), much of the rest is perhaps more suitable to careful and legal development as homesites.

I would suggest that the excessively large sums needed to obtain this property might better be used to acquire the Spit and Slough properties.

In notifying him (I believe the owner's name is Bullock or Bullard) next time, you might suggest to him that if he is willing, the Kachemak Heritage Land Trust is ready to work with him at any time to put easements of his choosing on any of the steep and otherwise inaccessible portions of this property. He might then realize some income tax advantages. One of KHLT's Goals is to acquire any lands which are contiguous to lands already preserved, such as the Overlook Park Property.

As you probably know, the City of Homer is already working on an easement on 26 acres of Spit Property which lies next to the large parcels that EVOS and TPL are working on at present. Setting these parcels aside for Public Recreation is extremely important and this may be the last opportunity to do so.

Thank You

Rein Wilk

福田 十月 授明

CONTRACT.

Richard W. Tyler

MR. FRANK RUE: I am sending you a copy of my letter to EVOS in support of the small parcel acquisitions on the Homer Spit. While a late development, it is never-the-less a very timely acquisition. Thanks.

Philippa Shepherd, 02:15 PM 3/10/97 , Exxon Valdez Oil Spill Trustee

From: Philippa Shepherd <pshepher@sfu.ca>
Subject: Exxon Valdez Oil Spill Trustee Council
To: deborah_l_williams@ios.doi.gov
Date: Mon, 10 Mar 1997 14:15:30 -0800 (PST)
Cc: ospic@alaska.net

University

Sciences

Simon Fraser

Dept. of Biological

Burnaby, B.C. V5A 1S6

March 10, 1997

Ms. Deborah Williams EVOS Trustee U.S. Dept. of the Interior 1689 C. Street, Suite # 100 Anchorage, AK 99501

Dear Ms. Williams,

I understand that the Exxon Valdez Oil Spill Trustee Council is in a position to consider some tracts for acquisition through the 'small parcel program' and that these tracts might include sections of the Homer

Spit and Beluga Slough. The preservation of these intertidal lands constitutes an appropriate candidate for acquisition, since intertidal resources were badly damaged by the oil spill. Moreover, these tidelands

provide a series of high-quality recreation opportunities -- including wildlife viewing, bird-watching, and beach walking. This sort of recreation -- an economic resource -- was a service that was injured by

the spill. The location is renowned as a staging area for migratory shorebirds, producing an avitourism attraction uncommon elsewhere. In fact, the location was recognized as stopover site of 'international importance' at last year's Kachemak Bay Shorebird Festival. I myself visited the Seward Peninsula (among a number of other sites) as an avitourist in 1993, and would enjoy the opportunity of traveling back to

attend the Kachemak Bay Shorebird Festival in the future. In order to guarantee the preservation of this incomparable area for future generations of wildlife, ecotourists and others, I would certainly appreciate positive action on this issue.

. Sincerely yours,

Philippa Shepherd

1

Philippa Shepherd, 02:15 PM 3/10/97 , Exxon Valdez Oil Spill Trustee

PhD student

2

.

P.S. I have sent copies of this letter to Governor Tony Knowles and Commissioner Frank Rue.

March 9, 1997

Mr. Frank Rue Commissioner AK Dept. of Fish and Game 1255 W. 8th Street Juneau, AK 99802

Dear Mr. Rue:

My business is leading tours of avid birdwatchers to prime wildlife habitats throughout the United States for recreational birdwatching. We normally spend about a week in an area, utilizing restaurants, hotels, and shops, as well as birding.

1. S. (1. A. (1. Z.

ECC SFICE

It has come to my attention that key parcels of undeveloped tidelands can restore some of the resources in this area that were lost or badly injured during the Exxon oil spill - but only if they are protected. I would like to voice my support of the acquisition of habitat by the Trust for Public Land, the City of Homer and Kachemak Heritage Land Trust.

Homer Spit is a critical staging area for migrating shorebirds that are difficult to see in such numbers elsewhere. We are giving consideration to a tour to Homer so that our clients can enjoy the opportunity to see this spectacle. If continued encroachment of intensive commercial devleopment is not halted and these tidelands protected, the value of this area will be lost and the vital link it provides our wildlife destroyed. We cannot allow that to happen.

Please support the protection of the tidelands. The oil spill damaged large areas; can't we save what's left?

Thank you for your help - for making it possible for me to bring a group to Homer in the future. Protecting these tidelands will lead to long-term economic gain for the Homer area.

Sincerely, Chilsau Sherry C. Nelson

SHERRY C. NELSON MASTER TEACHER

THE MAGIC BRUSH, INC.

P.O.Box 530 Creek Road Portal, A 2 85632 Fax & Phone 520/558-2285

<u>North to Alaska</u>

Tour: July 2-13, 1997 Seminar July 13-18, 1997

Join Sherry and Deb for this long-awaited trip to Southeast Alaska. You may tour or paint or both... and whatever you choose will be filled with the birds and animals of this, our last wilderness. We've been there and we'll share the best of Alaska with you.

Here's the highlights.... for a complete itinerary, please call Sherry right away...(520) 558-2285

- * Kechikan shopping at Creek Row, birding at historical Totem Bight... under the watchful eye of Bald Eagles; land on a glacial lake in a pontoon plane at Misty Fjords.
- * At Wrangell, we'll go to Chief Shakes Island.. and travel by jet boat to observe Grizzlies and Eagles from a platform in Anan Creek Bear Preserve.
- * Sitka offers incredible Russian history and the Alaska Raptor Center... and an all-day spectacular by boat to St. Lazaria Island, home of Puffins & Auklets.. we'll toss fish to the Eagles, hear the rush of wing feathers as they dive right in front of our cameras...

Black-legged Kittiwake

ry CALEISI

2

- * Mendenhall Glacier & Tracy Arm Fjord beckon us to the community & capital city of Juneau.
- * We'll board our ferry in Juneau for a day at Point Adolphus to watch the largest concentration of whales in a state known for them... we'll travel to the West Arm of Glacier Bay... we'll see the incredible calving glaciers, the seals on ice floes.. the Kittiwakes and Orcas... the wildlife that only Alaska can offer...Lifebirds for your list found nowhere else!!!

The tour package includes:

*All airline flights and other travel from time of departure from Seattle on July 3 until our return on the 13th.

*All lodging beginning the night of July 2, and some meals

*All the fabulous activities listed in the itinerary - and then some!

Total cost of tour, per person, based on double occupancy: \$2875.00

Deposits: \$300.00 required to hold your space and are due immediately. Deposits are non-refundable. Please act promply so we can confirm our space usage.

The Painting Seminar: Wildlife of the Last Frontier

Sherry C. Nelson, MDA will teach the follow-up seminar beginning July 14 in Seattle. We'll paint at the Clarion Inn at the Sea/Tac Airport... for four days. Plan to fly in on the 13th & depart on the 18th. You need not tour to enjoy the excitement of painting with Sherry.

Paintings will feature some of the wonderful wildlife we'll see: Eagles, bears, and birds will all promise painting at its best. New pieces - designed for your pleasure. for this seminar.

The Seminar fees include:

*4 days of classes, lodging, instructional materials, photographs and paint, along with some supplies. It does not include meals.

Total cost of the seminar: \$475.00. Deposit of \$50.00 required to hold your space. And deposit are nonrefundable.

Come paint with Sherry - plan on it! We'll welcome you, even if you are unable to go on the tour... Send deposits to: The Magic Brush, Inc., PO Box 530, Portal, AZ 85632. Call and we'll mail or fax you a complete itinerary and more information about the tour and seminar. March 9, 1997

Honorable Tony Knowles Governor PO Box 11001 Juneau, AK 99811



EXXON VALDEZ OIL SPILL TRUSTEE COUNCIL

Dear Mr. Knowles:

My business is leading tours of avid birdwatchers to prime wildlife habitats throughout the United States for recreational birdwatching. We normally spend about a week in an area, utilizing restaurants, hotels, and shops, as well as birding.

It has come to my attention that key parcels of undeveloped tidelands can restore some of the resources in this area that were lost or badly injured during the Exxon oil spill - but only if they are protected. I would like to voice my support of the acquisition of habitat by the Trust for Public Land, the City of Homer and Kachemak Heritage Land Trust.

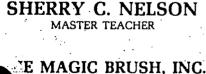
Homer Spit is a critical staging area for migrating shorebirds that are difficult to see in such numbers elsewhere. We are giving consideration to a tour to Homer so that our clients can enjoy the opportunity to see this spectacle. If continued encroachment of intensive commercial devleopment is not halted and these tidelands protected, the value of this area will be lost and the vital link it provides our wildlife destroyed. We cannot allow that to happen.

Please support the protection of the tidelands. The oil spill damaged large areas; can't we save what's left?

Thank you for your help - for making it possible for me to bring a group to Homer in the future. Protecting these tidelands will lead to long-term economic gain for the Homer area.

Sincerely,

Sherry C. Nelson



P.O.Box 530 Creek Road Portal, A Z 85632 Fax & Phone 520/558-2285

North to Alaska

Tour: July 2-13, 1997 **Seminar** July 13-18, 1997

Join Sherry and Deb for this long-awaited trip to Southeast Alaska. You may tour or paint or both... and whatever you choose will be filled with the birds and animals of this, our last wilderness. We've been there and we'll share the best of Alaska with you.

Here's the highlights.... for a complete itinerary, please call Sherry right away...(520) 558-2285

- * Kechikan shopping at Creek Row, birding at historical Totem Bight... under the watchful eye of Bald Eagles; land on a glacial lake in a pontoon plane at Misty Fjords.
- * At Wrangell, we'll go to Chief Shakes Island.. and travel by jet boat to observe Grizzlies and Eagles from a platform in Anan Creek Bear Preserve.
- * Sitka offers incredible Russian history and the Alaska Raptor Center... and an all-day spectacular by boat to St. Lazaria Island, home of **Puffins & Auklets**.. we'll toss fish to the Eagles, hear the rush of wing feathers as they dive right in front of our cameras...

Black-legged Kittiwake

Sherry Calelso

2

- * Mendenhall Glacier & Tracy Arm Fjord beckon us to the community & capital city of Juneau.
- * We'll board our ferry in Juneau for a day at Point Adolphus to watch the largest concentration of whales in a state known for them... we'll travel to the West Arm of Glacier Bay... we'll see the incredible calving glaciers, the seals on ice floes.. the Kittiwakes and Orcas... the wildlife that only Alaska can offer...Lifebirds for your list found nowhere else!!!

The tour package includes:

*All airline flights and other travel from time of departure from Seattle on July 3 until our return on the 13th.

*All lodging beginning the night of July 2, and some meals

*All the fabulous activities listed in the itinerary - and then some!

Total cost of tour, per person, based on double occupancy: \$2875.00

Deposits: \$300.00 required to hold your space and are due immediately. Deposits are non-refundable. Please act promply so we can confirm our space usage.

The Painting Seminar: Wildlife of the Last Frontier

Sherry C. Nelson, MDA will teach the follow-up seminar beginning July 14 in Seattle. We'll paint at the Clarion Inn at the Sea/Tac Airport... for four days. Plan to fly in on the 13th & depart on the 18th. You need not tour to enjoy the excitement of painting with Sherry.

Paintings will feature some of the wonderful wildlife we'll see: Eagles, bears, and birds will all promise painting at its best. New pieces - designed for your pleasure. for this seminar.

The Seminar fees include:

*4 days of classes, lodging, instructional materials, photographs and paint, along with some supplies. It does not include meals.

Total cost of the seminar: \$475.00. Deposit of \$50.00 required to hold your space. And deposits are nonrefundable.

Come paint with Sherry - plan on it! We'll welcome you, even if you are unable to go on the tour... Send deposits to: The Magic Brush, Inc., PO Box 530, Portal, AZ 85632. Call and we'll mail or fax you a complete itinerary and more information about the tour and seminar. Mar-10-97 10:57Å John Schoen

National Audubon Society

ALASKA – HAWAII REGIONAL OFFICE 308 G STREET, SUITE 217 • ANCHORAGE, AK 99501 • (907) 276-7034 • FAX (907) 276-5069

March 7, 1997

Honorable Tony Knowles Governor P.O. Box 11001 Juneau, AK 99881

Dear Governor Knowles:

We understand that the Exxon Valdez Oil Spill Trustee Council is in a position to consider some tracts for acquisition through the 'small parcel program' and that these tracts might include sections of the Homer Spit and Beluga Slough. The preservation of these intertidal lands constitutes an appropriate candidate for acquisition, since intertidal resources were badly damaged by the oil spill.

Moreover, these tidelands provide a series of high-quality recreation opportunities — including wildlife viewing, bird-watching, and beach walking. This sort of recreation — an economic resource — was a service that was injured by the spill. The location is renowned as a staging area for migratory shorebirds, producing an avitourism attraction uncommon elsewhere. In fact, the location was recognized as stopover site of 'international importance' at last year's Kachemak Bay Shorebird Festival.

National Audubon Society would certainly appreciate positive action on this issue.

Sincere

John W. Schoen Executive Director

Q

National Audubon Society

ALASKA – HAWAII REGIONAL OFFICE

308 G STREET, SUITE 217 • ANCHORAGE, AK 99501 • (907) 276-7034 • FAX (907) 276-5069

March 7, 1997

Mr. Frank Rue Commissioner AK Department of Fish and Game 1255 W. 8th Street Juneau, AK 99802

Dear Frank:

We understand that the Exxon Valdez Oil Spill Trustee Council is in a position to consider some tracts for acquisition through the 'small parcel program' and that these tracts might include sections of the Homer Spit and Beluga Slough. The preservation of these intertidal lands constitutes an appropriate candidate for acquisition, since intertidal resources were badly damaged by the oil spill.

Moreover, these tidelands provide a series of high-quality recreation opportunities — including wildlife viewing, bird-watching, and beach walking. This sort of recreation — an economic resource — was a service that was injured by the spill. The location is renowned as a staging area for migratory shorebirds, producing an avitourism attraction uncommon elsewhere. In fact, the location was recognized as stopover site of 'international importance' at last year's Kachemak Bay Shorebird Festival.

National Audubon Society would certainly appreciate positive action on this issue.

Sincerely

John W. Schoen Executive Director

Mar-10-97 10:57A John Schoen

907-276-5069

National Audubon Society

ALASKA – HAWAII REGIONAL OFFICE 308 G STREET, SUITE 217 • ANCHORAGE, AK 99501 • (907) 276-7034 • FAX (907) 276-5069

March 7, 1997

Ms. Deborah Williams EVOS Trustee U.S. Dept. of the Interior 1689 C. Street Suite #100 Anchorage, AK 99501

Dear Ms. Williams:

We understand that the Exxon Valdez Oil Spill Trustee Council is in a position to consider some tracts for acquisition through the 'small parcel program' and that these tracts might include sections of the Homer Spit and Beluga Slough. The preservation of these intertidal lands constitutes an appropriate candidate for acquisition, since intertidal resources were badly damaged by the oil spill.

Moreover, these tidelands provide a series of high-quality recreation opportunities -- including wildlife viewing, bird-watching, and beach walking. This sort of recreation -- an economic resource -- was a service that was injured by the spill. The location is renowned as a staging area for migratory shorebirds, producing an avitourism attraction uncommon elsewhere. In fact, the location was recognized as stopover site of 'international importance' at last year's Kachemak Bay Shorebird Festival.

National Audubon Society would certainly appreciate positive action on this issue.

Sincere

John W. Schoen Executive Director

WORTHINGTON 716 North Almond Drive Simpsonville, S C, 29681 March 7, 1997.



Honorable Tony Knowles, Governor, P.O. Box 11001, Juneau, AK, 99811.

EXXON VALDEZ OIL SPILL TRUSTEE COUNCIL

Subject: Acquisition of Katchemak Bay Intertidal Lands.

Dear Governor,

As a frequent visitor (25 weeks in the last 4 years) to Alaska I would like to add my voice to that of many other recreational visitors to your state, and strongly urge the use of the EXXON VALDEZ OIL SPILL TRUSTEES FUNDS to acquire and protect the rich resources represented by the undeveloped tidelands in the Homer Spit and Katchemak Bay area.

Besides being arguably one of the most naturally beautiful areas in Alaska, the intertidal resources of the immediate Homer Spit area are unique enough to have been designated a "*Global Site*" for the protection of *Migratory Species*, and it is indeed this renown that has drawn my family twice to Homer, together with many thousands of other out of state visitors, giving a great boost to the entire Kenai economy.

Since I hope to return to the area sometime in the not too distant future, I can only pray that by wise actions taken now by the State and Trustees, I will still be able to see and enjoy all the natural beauty of such a unique area.

Thank you for your thoughtful consideration and support.

Sincerely.

Peter L. Worthingt

WORTHINGTON 716 North Almond Drive Simpsonville, S C , 29681 March 7, 1997.



EXXON VALDEZ OIL SPILL TRUSTEE COUNCIL

Ms. Deborah Williams, EVOS Trustee, U>S> Department of the Interior, 1689 C Street, Suite # 100, Anchorage, AK, 99501.

Subject: Acquisition of Katchemak Bay Intertidal Lands.

Dear Ms. Williams,

As a frequent visitor (25 weeks in the last 4 years) to Alaska I would like to add my voice to that of many other recreational visitors to your state, and strongly urge the use of the EXXON VALDEZ OIL SPILL TRUSTEES FUNDS to acquire and protect the rich resources represented by the undeveloped tidelands in the Homer Spit and Katchemak Bay area.

Besides being arguably one of the most naturally beautiful areas in Alaska, the intertidal resources of the immediate Homer Spit area are unique enough to have been designated a "Global Site" for the protection of *Migratory Species*, and it is indeed this renown that has drawn my family twice to Homer, together with many thousands of other out of state visitors, giving a great boost to the entire Kenai economy.

Since I hope to return to the area sometime in the not too distant future, I can only pray that by wise actions taken now by the State and Trustees, I will still be able to see and enjoy all the natural beauty of such a unique area.

Thank you for your thoughtful consideration and support.

Sincerely.

Peter L. Worthington

WORTHINGTON 716 North Almond Drive Simpsonville, S C , 29681 March 7, 1997.



EXXON VALDEZ OIL SPILL TRUSTEE COUNCIL

Mr. Frank Rue, Commissioner, AK Dept. of Fish & Game, Juneau, AK, 99802.

Subject: Acquisition of Katchemak Bay Intertidal Lands.

Dear Mr. Rue,

As a frequent visitor (25 weeks in the last 4 years) to Alaska I would like to add my voice to that of many other recreational visitors to your state, and strongly urge the use of the EXXON VALDEZ OIL SPILL TRUSTEES FUNDS to acquire and protect the rich resources represented by the undeveloped tidelands in the Homer Spit and Katchemak Bay area.

Besides being arguably one of the most naturally beautiful areas in Alaska, the intertidal resources of the immediate Homer Spit area are unique enough to have been designated a "*Global Site*" for the protection of *Migratory Species*, and it is indeed this renown that has drawn my family twice to Homer, together with many thousands of other out of state visitors, giving a great boost to the entire Kenai economy.

Since I hope to return to the area sometime in the not too distant future, I can only pray that by wise actions taken now by the State and Trustees, I will still be able to see and enjoy all the natural beauty of such a unique area.

Thank you for your thoughtful consideration and support.

Sincerely.

orthington

2944 211 S. Bailey Palmer, AK 99645 March 7, 1997 by Frank Rue FK Dipt. Fishiand Game 1255 8mist Juneau, PK 99802 Please Save Homer Spit for Shorebird Habitat. As a 44 year resident of Alaska, one of my family's Favorite spaces is Homer. Our children loved to spot birds and waterfoul, the quiet, Elean atmosphere of the spit. I dislike all the tourist shops, many of which do not sell Alaskan items. A person scarcely can find the beach to walk on. My last trops, as a Kayaker, to Homer Spit, apalled me, especially seeing the sawdust pile. Alaska must preserve the intertidal resources. Don't allow the quality to further deteriorate. Help Homer restore the Intertidal zone. Helen Woodings S. Gran -S CFFICE



OFFICE OF THE SECRETARY 1689 C Street, Suite 100 Anchorage, Alaska 99501-5151

March 7, 1997



EXXON VALDEZ OIL SPILL **TRUSTEE COUNCIL**

Mr. Dale Bondurant HC 1, Box 1197 Soldotna, Alaska 99669

Dear Mr. Bondurant:

Thank you for your letter of February 28, 1997, supporting acquisition of critical tidelands along the Homer Spit and Beluga Slough. As Secretary of the Interior Bruce Babbitt's designee on the Exxon Valdez Oil Spill Trustee Council, I look forward to reviewing these undeveloped intertidal lands and other Homer properties as part of the EVOS restoration process and under the process and procedures established by the EVOS Small Parcel Habitat Protection Program.

The Homer Spit is truly a beautiful and unique area of the State. For your information, I have previously met with Chris Rogers from Trust for Public Lands on this matter, as well as received correspondence from several residents of Homer and the surrounding area. Thank you again for your letter.

Sincerely,

Deborah L. Williams Special Assistant to the Secretary For Alaska

cc: Governor Tony Knowles, State of Alaska Commissioner Frank Rue, Alaska Dept. of Fish and Game Molly McCammon, Executive Director, EVOS Trustee Council



OFFICE OF THE SECRETARY 1689 C Street, Suite 100 Anchorage, Alaska 99501-5151

March 7, 1997



EXXON VALDEZ OIL SPILL

TRUSTEE COUNCIL

Ms. Mary Barrett Box 124 Sutton, Alaska 99674

Dear Ms. Barrett:

Thank you for your letter of March 6, 1997, supporting acquisition of critical tidelands along the Homer Spit. As Secretary of the Interior Bruce Babbitt's designee on the Exxon Valdez Oil Spill Trustee Council, I look forward to reviewing these undeveloped intertidal lands and other Homer properties as part of the EVOS restoration process and under the process and procedures established by the EVOS Small Parcel Habitat Protection Program.

The Homer Spit is truly a beautiful and unique area of the State. For your information, I have previously met with Chris Rogers from Trust for Public Lands on this matter, as well as received correspondence from several residents from Homer and throughout Alaska. Thank you again for your letter.

Sincerely,

Deborah L. Williams Special Assistant to the Secretary For Alaska

cc: Molly McCammon Executive Director, EVOS Trustee Council



OFFICE OF THE SECRETARY 1689 C Street, Suite 100 Anchorage, Alaska 99501-5151

March 7, 1997



EXXON VALDEZ OIL SPILL TRUSTEE COUNCIL

Dear Miss Kramer:

Miss Lucile Kramer

14640 Loc Lomond Lane

Anchorage, Alaska 99516

Thank you for your letter of March 4, 1997, supporting acquisition of critical tidelands along the Homer Spit and Beluga Slough. As Secretary of the Interior Bruce Babbitt's designee on the Exxon Valdez Oil Spill Trustee Council, I look forward to reviewing these undeveloped intertidal lands and other Homer properties as part of the EVOS restoration process and under the process and procedures established by the EVOS Small Parcel Habitat Protection Program.

The Homer Spit is truly a beautiful and unique area of the State. For your information, I have previously met with Chris Rogers from Trust for Public Lands on this matter, as well as received correspondence from several residents of Homer and the surrounding area. Thank you again for your letter.

Sincerely,

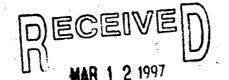
Deborah L. Williams Special Assistant to the Secretary For Alaska

cc: Molly McCammon, Executive Director, EVOS Trustee Council



OFFICE OF THE SECRETARY 1689 C Street, Suite 100 Anchorage, Alaska 99501-5151

March 7, 1997



EXXON VALDEZ OIL SPILL

TRUSTEE COUNCIL

Mr. Randall Z. Davis P.O. Box 772 Soldotna, Alaska 99669

Dear Mr. Davis:

Thank you for your letter of February 28, 1997, supporting acquisition of critical tidelands along the Homer Spit. As Secretary of the Interior Bruce Babbitt's designee on the Exxon Valdez Oil Spill Trustee Council, I look forward to reviewing these undeveloped intertidal lands and other Homer properties as part of the EVOS restoration process and under the process and procedures established by the EVOS Small Parcel Habitat Protection Program.

The Homer Spit is truly a beautiful and unique area of the State. For your information, I have previously met with Chris Rogers from Trust for Public Lands on this matter, as well as received correspondence from several residents of Homer and the surrounding area. Thank you again for your letter.

Sincerely,

Deborah L. Williams Special Assistant to the Secretary For Alaska

cc: Molly McCammon Executive Director, EVOS Trustee Council



OFFICE OF THE SECRETARY 1689 C Street, Suite 100 Anchorage, Alaska 99501-5151

March 7, 1997



EXXON VALDEZ OIL SPILL TRUSTEE COUNCIL

Mr. Gerald R. Brookman 715 Muir Avenue Kenai, Alaska 99611

Dear Mr. Brookman:

Thank you for your letter of March 2, 1997, supporting acquisition of critical tidelands along the Homer Spit and Beluga Slough. As Secretary of the Interior Bruce Babbitt's designee on the Exxon Valdez Oil Spill Trustee Council, I look forward to reviewing these undeveloped intertidal lands and other Homer properties as part of the EVOS restoration process and under the process and procedures established by the EVOS Small Parcel Habitat Protection Program.

The Homer Spit is truly a beautiful and unique area of the State. For your information, I have previously met with Chris Rogers from Trust for Public Lands on this matter, as well as received correspondence from several residents of Homer and the surrounding area. Thank you again for your letter.

Sincerely,

Deborah L. Williams

Special Assistant to the Secretary For Alaska

cc: Molly McCammon Executive Director, EVOS Trustee Council

BB Hahn, 02:55 PM 3/7/97 E, Intertidal lands-small parcel

221

1 1. 1. 1. 1. 1.

4.4

To: office_of_the_governor@gov.state.ak.us Cc: frankr@fishgame.state.ak.us, ospic@alaska.net Subject: Intertidal lands-small parcel program X-Juno-Line-Breaks: 0-7,9,11-12,14-20,22-24,26-27,33-42 From: chickaddd@juno.com (BB Hahn) Date: Fri, 07 Mar 1997 14:55:57 EST

To: Honorable Tony Knowles, Governor, State of Alaska cc: Mr. Frank Rue, Comm. USF&W Exxon Valdez Oil Spill Trustee Council

Gentlemen:

I understand that the Exxon Valdez Oil Spill Trustee Council is in a position to consider some tracts for acquisition through the 'small parcel program' and that these tracts might include sections of the Homer Spit and Beluga Slough. The preservation of these intertidal lands constitutes an appropriate candidate for acquisition, since intertidal resources were badly damaged by the oil spill. Moreover, these tidelands provide a series of high-quality recreation opportunities -- including wildlife viewing, bird-watching, and beach walking. This sort of recreation -- an economic resource -- was a service that was injured by the spill. The location is renowned as a staging area for migratory shorebirds, producing an avitourism attraction uncommon elsewhere. In fact, the location was recognized as stopover site of 'international importance' at last year's Kachemak Bay Shorebird Festival. I and my birding friends here in the Black Forest area would certainly appreciate positive action on this issue. As I'm sure you are aware, birders such as myself spend billions of "eco-dollars" each year, visiting natural areas such as the above. I and my friends intend to visit your beautiful state in the future, and onlv hope the above tracts will be preserved in their natural state, providing an opportunity for us to enjoy the beauty, avifauna, and other wildlife

Printed for ospic@alaska.net

1

BB Hahn, 02:55 PM 3/7/97 E, Intertidal lands-small parcel

and flora.

Sincerely,

Mrs. BB Hahn 2915 Hodgen Road Black Forest, CO 80921 chickaddd@juno.com 3/7/97

KCCBIRDER@aol.com, 10:17 PM 3/7/97 -, Preservation of Intertidal Lan

March 7, 1997

Honorable Tony Knowles Mr. Frank Rue Ms. Deborah Williams

It has come to my attention that the Exxon Oil Spill Trustee Council is able to consider some tracts of intertidal lands in the Homer, AK area for acquisition through the "small parcel program".

I have been an avid birder for many years and have traveled to Alaska twice for the purpose of observing birds and other wildlife. While I enjoyed my Alaska experiences immensely, I was aware of the damage done to prime

shorebird habitat as a result of the Exxon spill.

Although I live far away, I and many others consider Alaska to be a unique wildlife viewing location and look forward to future opportunities to come back and spend more time pursuing this hobby. Since Kachemak Bay is well known as a shorebird staging area and since the proposed acquisitions will help preserve and enhance this phenomenon, I would urge you to give positive consideration to the acquisition and preservation of intertidal lands in the Homer area.

1

.

Respectfully,

Kermit C. Cummings Pineville, Louisiana kccbirder@aol.com

HAZELBLUHM@aol.com, 07:06 PM 3/7/97 -, Shorebird habitat preservation

From: HAZELBLUHM@aol.com Date: Fri, 7 Mar 1997 19:06:21 -0500 (EST) To: office of the governor@gov.state.ak.us cc: ospic@alaska.net Subject: Shorebird habitat preservation -Exxon oil spill restoration fund "I understand that the Exxon Valdez Oil Spill Trustee Council is in a position to consider some tracts for acquisition through the 'small parcel program' and that these tracts might include sections of the Homer Spit and Beluga Slough. The preservation of these intertidal lands constitutes an appropriate candidate for acquisition, since intertidal resources were badly damaged by the oil spill. Moreover, these tidelands provide a series of high-guality recreation opportunities -- including wildlife viewing, bird-watching, and beach walking. This sort of recreation -- an economic resource -- was a service that was injured by the spill. The location is renowned as a staging area for migratory shorebirds, producing an avitourism attraction uncommon elsewhere. In fact, the location was recognized as stopover site of 'international importance' at last year's Kachemak Bav Shorebird Festival. Our organization would certainly appreciate positive action on this issue." Key parcels of private land are available from willing sellers. The money is available from the Exxon Valdez Oil Spill Fund. Please use some of it for this purpose. Many thanks for your attention to this matter which concerns me as a visitor to Alaska. Hazel Bluhm Rt 4 Box 767 Jefferson, Tx 75657 email-hazelbluhm@aol.com

1

Michael Gochfeld, 03:03 PM 3/7/97 -, (Fwd) Shorebird habitat preser

Cc: ospic@alaska.net

Last September I had the opportunity to participate in an EVOS sponsored

雪相 許

workshop on waterbirds and seabirds which, among many other issues, gave

serious attention to the priorities for habitat acquisition using EVOS funds, in areas which were not primarily damaged by the oil. I understand that that acquisition of areas along the Homer Spit and Beluga Slough, one of the hemisphere's most important migrant shorebird

habitats, is currently under consideration.

I want to register my strong support for acquisition of this important habitat.

The opportunity to preserve such important intertidal lands will only partially offset the damage to intertidal habitats.

Having spent some time at Homer I am familiar with some of the habitat in question and know that it is a prime area for bird watching, an important ecotourism function and fulfills an important recreational function.

1

Sincerely yours,

Michael Gochfeld, MD, PhD Professor of Occupational Health and Environmental Toxicology Environmental and occupational Health Sciences Institute Piscataway, NJ 08855-1179 Phone 908-445-2917 FAX 908-445-0130

mike frank, 05:19 PM 3/6/97 -, No Subject

Date: Thu, 6 Mar 1997 17:19:49 -0800 (PST) X-Originating-IP: [199.165.116.250] From: " mike frank" <nordicfrank@hotmail.com> To: ospic@alaska.net

We endorse purchase of Homer Spit and Beluga Slough tidelands using EVOS Trust Funds. Increasing developmental pressures on the Spit and Slough endanger wildlife and high quality recreation which form the basis for Homer's economy. We have noticed a decline in birdlife particular since the oil spill, and therefore believe that habitat acquisition is critical. Mike and Diane Frank, 2224 Turnagain Pkwy., Anchorage 99517

1

Get Your *Web-Based* Free Email at http://www.hotmail.com

Gerald Winegrad, 03:33 PM 3/6/97 -, Acquisition of tidelands at Ho

网络花属白蝇

Date: Thu, 6 Mar 1997 15:33:38 -0500 (EST) X-Sender: gww@mailhost.mnsinc.com To: ospic@alaska.net From: gww@abcbirds.org (Gerald Winegrad) Subject: Acquisition of tidelands at Homer Spit and Beluga Slough

Please distribute the following message to the Council:

6 (A.S.)

March 6, 1997

Governor Tony Knowles PO Box 11001 Juneau, AK 99811

Dear Governor Knowles:

On behalf of the American bird Conservancy, we write to request your support for the acquisition of critical tidelands along the Homer Spit and in the Beluga Slough. This proposal is before the Exxon Valdez Oil Spill Trustee Council under their small parcel program. These intertidal lands provide essential bird habitat, especially for shorebirds. The oil spill in 1989 resulted in significant damage to intertidal systems in Alaska and the acquisition of these tidelands would be a great use of the Exxon funds. The Homer Spit and Beluga Slough provide significant recreational opportunities as well. Thousands of birdwatchers journey to this area each year and there is a Kachemak Bay Shorebird Festival. There are also opportunities for other recreational pursuits such as clam digging, hiking, and fishing. This is a great opportunity to restore intertidal resources through acquisition of these areas. ABC is a national conservation organization with a 62 member organization Policy Council. Members include the Environmental Defense Fund, National Audubon Society, American Birding Association, The Peregrine Fund, American Ornithologists Union, Cornell Ornithological Lab, and the Colorado Bird Observatory, and the Pacific Seabird Group. Our members are dedicated to

1

Gerald Winegrad, 03:33 PM 3/6/97 -, Acquisition of tidelands at Ho

the conservation of avian species and many are world-class birdwatchers who travel to and lead birding trips to Alaska.

We understand that the City of Homer is attempting to dedicate some of its tidelands to conservation, but the areas before the Trustee Council are in private hands. We would urge your support for their acquisition by the Exxon Valdez Oil Spill Trustee Council.

2

Sincerely,

Gerald W. Winegrad Director of Government Relations

Deborah L Williams, 03:30 PM 3/6/97 E, Re: spit acquisition

Date: Thu, 06 Mar 97 15:30:28 EST From: "Deborah L Williams" <Deborah L Williams@ios.doi.gov> Encoding: 53 Text To: brann@alaska.net Cc: ospic@alaska.net Subject: Re: spit acquisition

Dear Ms. Brann:

Thank you for your letter supporting acquisition of critical tidelands

along the Homer Spit and Beluga Slough. As Secretary of the Interior

Bruce Babbitt's designee on the Exxon Valdez Oil Spill Trustee Council, I look forward to reviewing these undeveloped intertidal lands and other Homer properties as part of the EVOS restoration process and under the process and procedures established by the

EVOS

Small Parcel Habitat Protection Program.

The Homer Spit is truly a beautiful and unique area of the State. For

your information, I have previously met with Chris Rogers from Trust

for Public Lands on this matter, as well as received correspondence

from several residents of Homer. Thank you again for your letter.

Sincerely,

Deborah L. Williams Special Assistant to the Secretary for Alaska

Reply Separator

-**k**.*

. 1

Subject: spit acquisition Author: brann@Alaska.NET at ~internet 3/3/97 8:40 AM Date:

Ms. Deborah Williams EVOS Trustee U.S. Department of Interior 1689 C Street, Suite #100 Anchorage, AK 99501 deborah l williams@ios.doi.gov

Deborah L Williams, 03:30 PM 3/6/97 E, Re: spit acquisition

March 1, 1997

Dear Ms. Deborah Williams, I am writing you to request that you support acquisition of intertidal land along the Homer Spit and Beluga Slough into the StateOlSs Kachemak Bay Critical Habitat Area. The land along the Spit and in Beluga Slough is very important recreational land. The pleasure the public receives from walking, viewing shorebirds, playing and relaxing along the beach is in jeprody. Little by little this land is being developed for commercial uses. The spit is critical for tourism in the Homer area. The habitat is critical for the shorebirds and their northernly migration every spring.


Molly Brann P.O. Box 1901, Homer, AK 99603 907-235-6018 * brann@alaska.net

Printed for ospic@alaska.net

2



OFFICE OF THE SECRETARY 1689 C Street, Suite 100 Anchorage, Alaska 99501-5151



Dorle Scholz, Coordinator Shorebird Festival Committee P.O. Box 541 Homer, Alaska 99603

Dear Dorle Scholz:

Thank you for your letter dated February 28, 1997, regarding Homer's Kachemak Bay Shorebird Festival and the special features of Homer Spit. As Secretary of the Interior Bruce Babbitt's designee on the Exxon Valdez Oil Spill Trustee Council, I look forward to reviewing these undeveloped intertidal lands and other Homer properties as part of the EVOS restoration process and under the process and procedures established by the EVOS Small Parcel Habitat Protection Program.

The Homer Spit is truly a beautiful and unique area of the State. For your information, I have previously met with Chris Rogers from Trust for Public Lands on this matter, as well as received correspondence from several other residents of Homer. Thank you again for your letter.

Sincerely,

Deborah L. Williams Special Assistant to the Secretary For Alaska

cc: Molly McCammon Executive Director, EVOS Trustee Council

American Bird Conservancy

CONSERVING WILD BIRDS AND THEIR HABITATS THROUGHOUT THE AMERICAS

March 6, 1997

Mr. Frank Rue, Commissioner Alaska Dept. of Fish and Game 1255 W. 8th Street Juneau, AK 99802

Dear Commissioner Rue:

On behalf of the American bird Conservancy, we write to request your support for the acquisition of critical tidelands along the Homer Spit and in the Beluga Slough. This proposal is before the Exxon Valdez Oil Spill Trustee Council under their small parcel program. These intertidal lands provide essential bird habitat, especially for shorebirds. The oil spill in 1989 resulted in significant damage to intertidal systems in Alaska and the acquisition of these tidelands would be a great use of the Exxon funds.

The Homer Spit and Beluga Slough provide significant recreational opportunities as well. Thousands of birdwatchers journey to this area each year and there is a Kachemak Bay Shorebird Festival. There are also opportunities for other recreational pursuits such as clam digging, hiking, and fishing. This is a great opportunity to restore intertidal resources through acquisition of these areas.

ABC is a national conservation organization with a 62 member organization Policy Council. Members include the Environmental Defense Fund, National Audubon Society, American Birding Association, The Peregrine Fund, American Ornithologists Union, Cornell Ornithological Lab, and the Colorado Bird Observatory, and the Pacific Seabird Group. Our members are dedicated to the conservation of avian species and many are world-class birdwatchers who travel to and lead birding trips to Alaska.

We understand that the City of Homer is attempting to dedicate some of its tidelands to conservation, but the areas before the Trustee Council are in private hands. We would urge your support for their acquisition by the Exxon Valdez Oil Spill Trustee Council.

Sincerely, ola. Wurd

Gerald W. Winegrad \mathcal{O} Director of Government Relations

,风凉 1 3 1997 CANE FARTE CLIER'S OFFICE

1250-24th Street NVV. Suite 220 • \\//shington. DC • 20037 Phone: 202-467-8348 • Fax: 202-467-8352 • E-mail: abc@minsing.com CONSERVING WILD BIRDS AND THEIR HABITATS THROUGHOUT THE AMERICAS

ndegela o tro recelle extensio groem 1991 - Antone Etersoria, ar Recellora

MERICAN BIRD CONSERVANCY

March 6, 1997

Honorable Tony Knowles Governor PO Box 11001 Juneau, AK 99811

EXXON VALDEZ OIL SPILL TRUSTEE COUNCIL

Dear Governor Knowles:

On behalf of the American bird Conservancy, we write to request your support for the acquisition of critical tidelands along the Homer Spit and in the Beluga Slough. This proposal is before the Exxon Valdez Oil Spill Trustee Council under their small parcel program. These intertidal lands provide essential bird habitat, especially for shorebirds. The oil spill in 1989 resulted in significant damage to intertidal systems in Alaska and the acquisition of these tidelands would be a great use of the Exxon funds.

The Homer Spit and Beluga Slough provide significant recreational opportunities as well. Thousands of birdwatchers journey to this area each year and there is a Kachemak Bay Shorebird Festival. There are also opportunities for other recreational pursuits such as clam digging, hiking, and fishing. This is a great opportunity to restore intertidal resources through acquisition of these areas.

ABC is a national conservation organization with a 62 member organization Policy Council. Members include the Environmental Defense Fund, National Audubon Society, American Birding Association, The Peregrine Fund, American Ornithologists Union, Cornell Ornithological Lab, and the Colorado Bird Observatory, and the Pacific Seabird Group. Our members are dedicated to the conservation of avian species and many are world-class birdwatchers who travel to and lead birding trips to Alaska.

We understand that the City of Homer is attempting to dedicate some of its tidelands to conservation, but the areas before the Trustee Council are in private hands. We would urge your support for their acquisition by the Exxon Valdez Oil Spill Trustee Council.

Sincerely. W. Wind

Gerald W. Winegrad Director of Government Relations

March 6, 1997 Deer Mr. Rue, I am an avid birder and attend the Homer Shorebird festival every year. I am concerned about protecting the Home-Spit habitat and the encroachment of intense commercial development that is running the area

2900

I strongly support the acquusition. of private and through the Exxon Valdez Oil Spill Trustee Councilis small parcel program, to dedicate to conservation If the habitant is not preserved, Homer

will lose the dollers that birders spend to view the unique habitat of Homer Spid.

Thank you for your prompt attention to this matter. Sincerely

Masy Barrett

Box (24.

HECEMARY Barut

.aam (0 %) Sutton Ak 9967-DEPT. OF F. SGANE COMMISSIE CHAS SHENCE 3-5-47 2411 DEAR COMMISSIGNER

As in ALISTIN SINCE 1961 / MAUE ALENE FRIST-NANE KNOLLOSGE OF HOMORI AND THE SFIT, AND INE CAMPUT PHORE AND FLOWN OUT OF BULUCA LAK. FLOWN OUT OF BULUCA LAK. LITH BILL DE CREEFT ON ST UCCLESIONS

/ FUEL THAT THU Spir AND BELUCA SLOUGH ALD THE NOMABY UN-DUNCLOPED AREAS NOOP PROTECTION ACAINSI MORE 1055 OF LILULIES (#143)757 Ant LEHOLOSOMOR SURCETIONS OfforTUNITICS THROUGH BUING CLUTTORESP UP BY OVER - BUILDING OF SMILL BUSINESSET. 1 NOPE THA THE Portlopment Lili 115 Kept AT A STAND STILL NOW. THISIT TOU SPECIAL AN AREA TO BE RUINED! SINCERELY, 13ant1. Detere

 \sim

Ċ.

G

15A20

 $\widehat{}$

ららい

10534 Spindrift Loop Anchorage, AK 99515

March 5, 1997

Mr. Frank Rue Commissioner Alaska Dept of Fish and Game 1255 W. 8th Street Juneau, AK 99802

Dear Commissioner Roe:

I would like to stress that intertidal resources (intertidal habitat and the associated flora and fauna, such as clams and mussels) were badly injured by the oil spill. Privately owned tidelands along the Homer Spit and in Beluga Slough are one of the few chances to protect these resources in the spill area. These same tidelands provide high-quality recreation (i.e., clam digging, birdwatching, beach walking), and recreation was a service injured by the spill.

みそんろ

The City of Homer is taking steps to dedicate some of the tidelands to conservation, but the remaining undeveloped land is in jeopardy without action by the Trustee Council. The change to restore intertidal resources through habitat acquisition, coupled with the areas the City will dedicate to conservation and the State's Kachemak Bay Crucial Habitat Area, make this a once-in-a-lifetime chance to preserve key wildlife habitats that are used and viewed by thousands and thousands of Alaskan residents and visitors each year.

Also, please prioritize the Overlook Park property. I understand that a new appraisal is being reviewed and this is a good chance for the acquisition and preservation of this wonderful place for the us of both Alaskans and visitors.

2 1997

FIGH & GAME

Thank you for your time and interest in these matters.

Sincerely,

Sherry L. Wilken

10534 Spindrift Loop Anchorage, AK 99515

March 5, 1997

Ms. Deborah Williams EVOS Trustee U. S. Department of Interior 1689 C Street, Suite #100 Anchorage, AK 99501

MAR 1 0 1997

EXXON VALDEZ OIL SPILL TRUSTEE COUNCIL

Dear Ms. Williams:

I would like to stress that intertidal resources (intertidal habitat and the associated flora and fauna, such as clams and mussels) were badly injured by the oil spill. Privately owned tidelands along the Homer Spit and in Beluga Slough are one of the few chances to protect these resources in the spill area. These same tidelands provide high-quality recreation (i.e., clam digging, birdwatching, beach walking), and recreation was a service injured by the spill.

The City of Homer is taking steps to dedicate some of the tidelands to conservation, but the remaining undeveloped land is in jeopardy without action by the Trustee Council. The change to restore intertidal resources through habitat acquisition, coupled with the areas the City will dedicate to conservation and the State's Kachemak Bay Crucial Habitat Area, make this a once-in-a-lifetime chance to preserve key wildlife habitats that are used and viewed by thousands and thousands of Alaskan residents and visitors each year.

Also, please prioritize the Overlook Park property. I understand that a new appraisal is being reviewed and this is a good chance for the acquisition and preservation of this wonderful place for the us of both Alaskans and visitors.

Thank you for your time and interest in these matters.

Sincerely,

Sherry L. Wilken

This letter was also sent to Commessioner Rue Couverson Knowles

Anne Marie Holen, 09:03 AM 3/5/97 -, Homer tidelands

Date: Wed, 5 Mar 1997 09:03:07 -0900 (AKST) To: ospic@alaska.net From: amholen@Alaska.NET (Anne Marie Holen) Subject: Homer tidelands (copy of letter sent to Gov. Knowles, Frank Rue, and Deborah Williams): I am writing to urge you to support the acquisition of shorebird habitat at the base of the Homer Spit and in the Beluga Slough tidelands. I understand that there is an opportunity for acquisition through the Exxon Valdez Oil Spill small parcel program. These lands would be perfect for that program. I was living in Homer at the time of the 1989 oil spill. I remember driving out to Lands End at the end of the spit after a particularly stressful day working at the Center for Alaskan Coastal Studies, fielding frantic calls about the spill. At Lands End I ordered a drink to help myself unwind, then looked out the window and saw a seagull attemping to fly. I soon realized it had oil on it and could not fly. I burst into tears. I worked on the original Pratt Museum oil spill exhibit that summer. Several years later I saw the exhibit at one of the Smithsonian galleries in Washington, DC. It immediately brought tears to my eyes as I relived the anguish of that period in Homer. This is a rare opportunity to protect habitat in an area affected by the spill. Please do what you can to encourage acquisition of the Homer tidelands. This action would not only protect the shorebirds, it would ensure that generations of Alaskans can continue to enjoy the magic of this stunning and unique environment. Sincerely, Anne Marie Holen 11241 Latta Circle Anchorage, AK 99516



Printed for ospic@alaska.net

907-346-2789

1

Charles I. Maas, 08:16 PM 3/5/97 -, Homer Spit Tidelands

X-Sender: cmaas@arctic.net Date: Wed, 05 Mar 1997 20:16:09 -0900 To: office_of_the_governor@gov.state.ak.us From: cmaas@arctic.net (Charles I. Maas) Subject: Homer Spit Tidelands Cc: ospic@Alaska.NET

Dear Governor Knowles,

I wish to add my support for the protection of intertidal resources in and

near the Homer Spit, particularly adjacent undeveloped land parcels. Kachemak Bay is too valuable to let die the slow death of overdevelopment.

I spend time on the Homer Spit at least twice each summer and believe we

1

.

should make every effort to protect the local wildlife habitat. Respectfully yours,

Charles Maas

CHRISTINE W. MAACK, 07:19 PM 3/5/97 -, Copy of message

Date: Wed, 5 Mar 1997 19:19:35 -0500 From: "CHRISTINE W. MAACK" <CMaack@compuserve.com> Subject: Copy of message To: Trustee Council <ospic@alaska.net>

----- Forwarded Message ---------- The following addresses had delivery problems ----rebeccaw@oilspill.gov.state.ak.us (unrecoverable error)

----- Original message follows -----Received: by dub-img-4.compuserve.com (8.6.10/5.950515) id DAA21480; Wed, 5 Mar 1997 03:11:00 -0500 Date: Wed, 5 Mar 1997 03:10:51 -0500 From: "CHRISTINE W. MAACK" <CMaack@compuserve.com> Subject: Copy of: Homer Spit To: EVOS Trustee Council <rebeccaw@oilspill.gov.state.ak.us> Message-ID: <199703050310 MC2-121A-9A90@compuserve.com>

----- Forwarded Message ------I sent this message also to Commissioner Frank Rue and to Deborah Williams, EVOS Trustee.

From: CHRISTINE W. MAACK, 73201,3124 TO: Governor Knowles, INTERNET: office of the governor@gov.state.ak.us DATE: 3/3/97 10:25 PM

RE: Copy of: Homer Spit

Governor,

Please give serious consideration to the purchase by EVOS of some private tracts along the Homer Spit and on Beluga Slough, which are currently being negotiated by the Trust for Public Land, the City of Homer and the Kachemak Heritage Land trust. This possibility has taken shape rather suddenly and may not survive long delays.

Being a birder and a supporter of habitat conservation, I can testify to the use of these areas by migrating birds - notably the shorebirds

that are now the objects of an annual festival which has extended the Homer

CHRISTINE W. MAACK, 07:19 PM 3/5/97 -, Copy of message

tourist season almost a month. The rapid development of log storage facilities, snagging ponds and various commercial uses has squeezed the birds down to these few parcels, this in addition to the intertidal life having been damaged by the oil spill.

Giving our wildlife a better chance is always meaningful, and in this case, we will be doing eco-tourists and the town of Homer a favor also.

2

Christine Maack 3522 Alexander Ave. Anchorage, AK 99508 907-278-4265

ospic@alaska.net,,Homer tidelands

To: ospic@alaska.net From: amholen@alaska.net (Anne Marie Holen) Subject: Homer tidelands

(copy of letter sent to Gov. Knowles, Frank Rue, and Deborah Williams):

I am writing to urge you to support the acquisition of shorebird habitat at the base of the Homer Spit and in the Beluga Slough tidelands. I understand that there is an opportunity for acquisition through the Exxon Valdez Oil Spill small parcel program. These lands would be perfect for that program.

I was living in Homer at the time of the 1989 oil spill. I remember driving out to Lands End at the end of the spit after a particularly stressful day working at the Center for Alaskan Coastal Studies, fielding frantic calls about the spill. At Lands End I ordered a drink to help myself unwind, then looked out the window and saw a seagull attemping to fly. I soon realized it had oil on it and could not fly. I burst into tears.

I worked on the original Pratt Museum oil spill exhibit that summer. Several years later I saw the exhibit at one of the Smithsonian galleries in Washington, DC. It immediately brought tears to my eyes as I relived the anguish of that period in Homer.

This is a rare opportunity to protect habitat in an area affected by the spill. Please do what you can to encourage acquisition of the Homer tidelands. This action would not only protect the shorebirds, it would ensure that generations of Alaskans can continue to enjoy the magic of this stunning and unique environment.

Sincerely,

Anne Marie Holen 11241 Latta Circle Anchorage, AK 99516 907-346-2789

To: EVOS Trustec Conneil 276-7178 Deborah Williams 271-4102

1

1

Beverly Hayes

From: To: Subject: Date:

Oil Spill Public Information Center **Beverly Hayes** Homer spit and Beluga Slough Conservatio Tuesday, March 04, 1997 12:35PM

Original Subject: Homer spit and Beluga Slough Conservation

>From: Emilie Cover <emmy@xyz.net>

- >To: "'Deborah Williams'" <deborah_1_williams@ios.doi.gov>,
 > "'Commissioner Frank Rue'" <frankr@fishgame_state.ak.us>,

 - "'Governor Knowles'" < office of the governor@gov.state.ak.us>,

 - "'EVOS Trustee'" <ospic@alaska.net>, "'EVOS Trustee'" <ospic@alaska.net>
- > Subject: Homer spit and Beluga Slough Conservation

>Date: Tue, 4 Mar 1997 11:39:08 -0900

>To whom it may concern:

>

>

~ ~ ~ ~ ~ ~ ~

> I would like to show my support for the acquisition of privately owned tracts on the Homer Spit and Beluga Slough by the Exxon Valdez Oil Spill Trustee Council's small parcel program. As a recreational birder and a supporter of the sustainable tourism industry, I believe it is essential to protect the remaining tidelands in these areas.

> The Kachemak Bay Shorebird Festival has grown over the past years drawing many tourist to Homer before the traditional summer season. This helps buisnesses extend the short tourism season. I believe the industry already in place on the spit has adversely affected the scenic beauty of the Homer. It has also destroyed essential habitat for shorebirds, clams, mussels, and intertidal organisms. Mud Bay is an important staging area for migration shorebirds and was dedicated last year as part of the Western Hemisphere Shorebird Reserve Network. The City of Homer is taking steps to dedicate some of its tidelands to conservation also. These intertidal resources were badly injured by the oil spill. This is a once in a lifetime chance to preserve key wildlife habitats that are used and viewed by thousands and thousands of Alaskans residents and visitors each year. >

Sincerely,

Emilie Otis PO Box 1402 Homer, Alaska 99603 emmy@xyz.net

Page 1

4 March 1997 as the Rule, I am writing to ask that the EVES Trustee Conneil purchase various parcels of private land in Baluga Slough and along the Spitin Homer. These wich, which provide much needed habitat for clams, mussele and a variety of birds, and in jerparcing of development. Hequisition of these pources will present such deviltporrient and heap it is much recalled parcels notical. I hope you will give serious consideration to purchasing these parcels in themer. Thank you

for your time and effort.

Sincere Un. BUTCH Bodh (a-Ison 19632 De Whin Circle Engle-River AK 99577

MAR : 0 1997

DEFC. OF FISH & GAME COMMISSIONER'S OFFICE

3-4-97 EVOS TRUSTEE COUNCIL 6456 STREET#400 ANCHORAGEAIZ 99501 GENTLEMEN: AS A RESIDENT OF OUR BEAUTIFUL STATE OF ALASKA, I HAVE SO OFTED ENDOYED THE PRISTENE BEAUTY AND THE POUNTY OPTHE TISELANDS ORTHOMERSPIT AND POCUEA SLOUGH-YOUR ACQUISITION OF THESE TIDEZANDS WOULD PRESERVE THEM FOR ENADYMENT AND USE OF AND BY BOTH OUR RESIDENTS AND VIS (TORS TO OUR STATE-THANK YOU -D)ECEIVE SINCERELY, ucile Esperme 7 1997 EXXON VALDEZ OIL SPILL TRUSTEE COUNCIL



Miss Lucile Kramer 14640 Loc Lomond La Anchorage, AK 99516

3-4-97

FRANKRUE MMISSIONAR DEPTOFFISHE GAME 55 WOTHST NEAN HR99802 AR COMMISSIONER RUES IT IS VITALLY IMPORTANT TO ESERVE THE LIDELANDS OF BOTH NER SPIT AND BELUGA SLOUGH THE CONTINUING USE AND YOYMENT BY AND FOR BOTH BIDENTS OF AND VISITORS TO 2 BEAUMPUL STATE-HLASKA HE EVOSTRUSTEE COUNCIL "LS-HEZP US DO SO-LEASE DO ENCOURAGE LETHEY AREAVAILABLE HANK YOU -SINCERELY, Lucile E. Samer

Eric Knudtson, 02:56 PM 3/3/97 -, protection of the Homer Spit,

1

15 4 4 15 4 m

Date: Mon, 03 Mar 1997 14:56:59 -0900 From: Eric Knudtson <inepk@UAA.ALASKA.EDU> Subject: protection of the Homer Spit, Beluga Slough, and Overlook Park (fwd) To: ospic@alaska.net Dear Sirs: I am writing to encourage you to support the protection of several important sites in the Homer area. The Trust for Public Land currently has the opportunity to nominate several small parcels on the the Homer Spit and on Beluga Slough for the small parcel program. These sites are a few of our last chances to protect very accessible and highly visible intertidal areas in the area injured by the oil spill. Protection of these sites is important to our community, the intertidal resources (including our internationally recognized shorebird critical habitat), and recreational visitors. What a fine statment the protection of these areas would make to our summer tourists and recreational visitors! Our city is . taking steps to protect city-owned wetlands which combined with contributions from EVOS could make the wetland resources in Homer much safer for all of the appreciate. Thank you for your time, Eric. Knudtson

1



United States Department of the Interior

OFFICE OF THE SECRETARY 1689 C Street, Suite 100 Anchorage, Alaska 99501-5151

March 3, 1997

Formasp



EXXON VALOEZ OIL SPILL

TRUSTEE COUNCIL

Mr. Willy Dunne Naturalist Guide P.O. Box 15043 Fritz Creek, Alaska 99603

Dear Mr. Dunne:

Thank you for your letter dated February 24, 1997, regarding Homer's Kachemak Bay Shorebird Festival and the special features of Homer Spit. As Secretary of the Interior Bruce Babbitt's designee on the Exxon Valdez Oil Spill Trustee Council, I look forward to reviewing these undeveloped intertidal lands and other Homer properties as part of the EVOS restoration process and under the process and procedures established by the EVOS Small Parcel Habitat Protection Program.

The Homer Spit is truly a beautiful and unique area of the State. For your information, I have previously met with Chris Rogers from Trust for Public Lands on this matter, as well as received correspondence from several other residents of Homer. Thank you again for your letter.

Sincerely,

Deborah L. Williams

Special Assistant to the Secretary For Alaska

cc: Molly McCammon Executive Director, EVOS Trustee Council

March 3, 1997

907

235

6652

2869

Mr. Frank Rue Commissioner Alaska Dept. of Fish and Game 1255 W. 8th Street Juneau, AK 99802

Re: The Homer Spit

Dear Commissioner Rue,

We stand on the brink of an opportunity. It is not one we should allow to go by. I speak specifically of the intertidal areas of the Homer Spit, areas that were affected by the Exxon Valdez oil spill, areas that are of prime importance to migrating shorebirds and to thousands of visitors each year, and community residents.

PM From: MILLI.MARTIN/PHOTO-

The Homer Spit of 20 years ago has been greatly changed. We are seeing yearly growth of industry, the filling of tidelands to satisfy this industry. But what about the shorebirds that depend on these tidelands in their yearly migrations? What about those of us who treasure the Spit for recreation. for claming (which we lost because of the oil spill, and which has not recovered) and for the tourists who also treasure the spit for birdwatching and recreating?

The chance to save intertidal resources through habitat acquisition, coupled with the lands the City is dedicating to conservation and the State's Kachemak Bay Critical Habitat Area make this a golden opportunity to preserve key wildlife habitats.

I urge you support the acquisition of these tracts as nominated to the Exxon Valdez Oil Spill Council small parcel program. This is a once in a lifetime opportunity. Once these lands are developed, they are lost. Let us please save these.

Thank you.

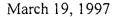
Very sincerely,

Mildred "Milli" Martin PO Box 2652 Homer, Alaska 99603 phone/FAX 235-6652

DEPARTMENT OF FISHAND GAME

OFFICE OF THE COMMISSIONER

P.O. BOX 25526 JUNEAU, ALASKA 99802-5526 PHONE: (907) 465-4100 FACSIMILE: (907) 465-2332



Mildred "Milli" Martin P.O. Box 2652 Homer, AK 99603

Dear Ms. Martin:

Thank you for your recent letter in regard to protection of intertidal areas on the Homer Spit. Please know that I appreciate the importance of the habitat values in the Homer area as recognized by the recent designation as part of the Western Hemisphere Shorebird Reserve Network.

It is my understanding that the City of Homer is jointly working with the Kachemak Heritage Land Trust and the Trust for Public Lands (TPL) to identify and nominate a number of small parcels for consideration through the Trustee Council's small parcel program. At the most recent Trustee Council meeting, the Alaska Department of Natural Resources indicated that it would sponsor the (TPL) nominations for the purpose of evaluation to see how protection of these parcels would help restore the injured biological resources and human services damaged by the Exxon Valdez oil spill.

Thank you again for your comments. I have asked the Trustee Council staff to keep me informed of these nominations, and I look forward to learning more about them as they move through the evaluation process.

Sincerely,

Frank Rue

Commissioner

cc: Molly McCammon

MAR-03-97 MON 01:17 PM From:.MILLI.MARTIN/PHOTO 907 235 6652

March 3, 1997

01

Ms. Deborah Williams EVOS Trustee U.S. Department of Interior 1689 C Street, Suite # 100 Anchorage, AK 99501

Re: The Homer Spit

Dear Ms. Williams,

We stand on the brink of an opportunity. It is not one we should allow to go by. I speak specifically of the intertidal areas of the Homer Spit, areas that were affected by the Exxon Valdez oil spill, areas that are of prime importance to migrating shorebirds and to thousands of visitors each year, and community residents.

The Homer Spit of 20 years ago has been greatly changed. We are seeing yearly growth of industry, the filling of tidelands to satisfy this industry. But what about the shorebirds that depend on these tidelands in their yearly migrations? What about those of us who treasure the Spit for recreation, for claming (which we lost because of the oil spill, and which has not recovered) and for the tourists who also treasure the spit for birdwatching and recreating?

The chance to save intertidal resources through habitat acquisition, coupled with the lands the City is dedicating to conservation and the State's Kachemak Bay Critical Habitat Area make this a golden opportunity to preserve key wildlife habitats.

I urge you support the acquisition of these tracts as nominated to the EVOS Council small parcel program. This is a once in a lifetime opportunity. Once these lands are developed, they are lost. Let us please save these. Let something good come of the oil spill.

I also urge support of acquisition of Homer's Overlook Park property, also under the small parcel program. This is another little gem that is so deserving of protection. The Council has already set aside wonderful lands. It now has the opportunity to preserve a few more. Again, I encourage support of both the Spit lands and the Overlook Park.

Thank you.

Very sincerely,

Mildred "Milli" Martin PO Box 2652 Homer, Alaska 99603 phone/FAX 235-6652

cc: Exxon Valdez Oil Spill Trustee Council

715 Muir Avenue Kenai, Alaska 99611 March 2, 1997

To: EVOS Trustee Council

I am sending a copy of a letter I am sending to Governor Knowles, Commissioner of Fish & Game Rue, and Federal EVOS Trustee Deborah Williams. I would appreciate it if you would reproduce this letter to all of the EVOS Trustee Council members. Thank you.

Sincerely,

R. Brokman

Gerald R. Brookman

715 Muir Avenue Kenei, Alaska 99611 March 2, 1997

Dear Governor Knowles:

I am writing to urge that you give a high priority to the acquisition for public use of lands on the Homer Spit, and Beluga Slough, available for sale using EVOS trustee council funds. This would allow the protection of very important intertidal resources, replacing those damaged by the 1989 EVOS and not yet fully recovered. The opportunity to make this acquisition, together with the Trust for Public Land, City of Homer, and Kachemak Heritage Land Trust, is one that should not be missed, as once it is gone I believe that it will not again be available. Please instruct the state's representaive on the EVOS Trustee Council to vote funds for this acquisition, and take whatever actions may be necessary, to make it happen.

Sincerely,

Gerald R. Bookn

Gerald R. Brookman

715 Muir Avenue Kenai, Alaska 99611 March 2, 1997

Dear Commissioner Rue:

I am concerned about the Homer Spit and Beluga Slough intertidal lands, and adjacent onshore lands, having high wildlife habitat value, in private ownership. I would like to see as many as possible of these areas purchased with EVOS Trustee Council funds as is possible. If you agree, which I hope you will, I hope that you will give this project your full support, placing as high a priority on it as possible.

Sincerely,

Gerald R. Bookwan

Gerald R. Brookman



RECEIVED

MAR = 6 1997 26:00 of Fish & GAM

DERIC OF FISH & GAME COMMISSIONER'S OFFICE Nancy Lord P. O. Box 558 Homer, Alaska 99603 (907) 235-8252 phone (907) 235-8253 fax IFNJL@uaa.alaska.edu

March 2, 1997

EVOS Trustee Council 645 G St., Suite 400 Anchorage, AK 99501

RE: HOMER AREA TIDELANDS (SMALL PARCEL PROGRAM)

Dear Trustee Council Members:

It has come to my attention that there's a pending opportunity for key parcels of private land in the Homer area (specifically along Beluga Slough and the Spit) to be acquired through the Trustee Council's small parcel program. I believe this is an excellent chance to preserve and protect intertidal areas that are incredibly productive as habitat and are also very heavily used by bird watchers, clam diggers, beach walkers, and others who either live in the Homer area or visit because of the wildlife, scenic, and recreational values we have here.

I would very much appreciate your attention to these small parcel nominations.

Sincerely, ha Nancy Lore

MAR 4 1997

EXXON VALUEZ OIL SPILL TBUSTEE COUNCIL

brann@Alaska.NET, 10:20 AM 3/1/97 -, Spit Acquisition

Date: Sat, 01 Mar 1997 10:20:32 -0500
From: brann@Alaska.NET
To: office_of_the_governor@gov.state.ak.us
CC: ospic@alaska.net
Subject: Spit Acquisition

Honorable Tony Knowles Governor PO Box 11001 Juneau, Ak 99811 office_of_the_governor@gov.state.ak.us

March 1, 1997

Dear Governor Knowles,

I am writing you to request that you support acquisition of intertidal

land along the Homer Spit and Beluga Slough into the State's Kachemak Bay Critical Habitat Area. The land along the Spit and in Beluga Slough

is very important recreational land. The pleasure the public receives from walking, viewing shorebirds, playing and relaxing along the beach is in jeprody. Little by little this land is being developed for commercial uses. The spit is critical for tourism in the Homer area. The habitat is critical for the shorebirds and their northernly migration every spring.

Sincerely, Molly Brann P.O. Box 1901, Homer, AK 99603 907-235-6018 * brann@alaska.net

brann@Alaska.NET, 10:30 AM 3/1/97 -, spit acquisition

Date: Sat, 01 Mar 1997 10:30:51 -0500 From: brann@Alaska.NET To: deborah l_williams@ios.doi.gov CC: ospic@alaska.net Subject: spit acquisition

Ms. Deborah Williams EVOS Trustee U.S. Department of Interior 1689 C Street, Suite #100 Anchorage, AK 99501 deborah 1 williams@ios.doi.gov

March 1, 1997

Dear Ms. Deborah Williams,

I am writing you to request that you support acquisition of intertidal

land along the Homer Spit and Beluga Slough into the State's Kachemak Bay Critical Habitat Area. The land along the Spit and in Beluga Slough

is very important recreational land. The pleasure the public receives from walking, viewing shorebirds, playing and relaxing along the beach is in jeprody. Little by little this land is being developed for commercial uses. The spit is critical for tourism in the Homer area. The habitat is critical for the shorebirds and their northernly migration every spring.

1

Sincerely, Molly Brann P.O. Box 1901, Homer, AK 99603 907-235-6018 * brann@alaska.net

Printed for ospic@alaska.net

spwhite@kpbsd.k12.a, 09:20 AM 2/28/97 , Homer Habitat

From: spwhite@kpbsd.kl2.ak.us
To: deborah_1_williams@ios.doi.gov
Cc: ospic@alaska.net
Reply-To: spwhite@kpbsd.kl2.ak.us
Date: Fri, 28 Feb 1997 09:20:18 -0900
Subject: Homer Habitat
Organization: Kenai School District
X-Gateway: FirstClass Gateway for SMTP/NNTP (MacPPC) version 1.01

As a person involved in the recreational study of birds, I am very much interested in protecting the resources of the Homer Spit and Beluga Slough. Efforts should be taken to provide the services damaged by the Exxon Valdez oil spill and restore the intertidal resources which are so critical to a healthy habitat. Please work to help preserve this unique and wonderful recreational opportunity. Thank you.

1


Stan White P.O. Box 3034 Homer, AK 99603 Kenai Peninsula Borough School District 148 N. Binkley Soldotna, Alaska 99669

Printed for ospic@alaska.net

M. S. R. M. Ed. a February 28, 1997 Honorable Tony Knowle DECEIVE CEIVED PO Box 11001 |∏ MAR 1 0 1997 Juneau, AK 99811 MAR - 5 1997 DEPT. OF FISH & GAME EXXON VALDEZ OIL SPILL TRUSTEE COUNCIL Dear Sir, The Homer Spit and the contiguous tidelands including the Beluga Slough, are valuable protective components of the Kachemak Bay. The Bay is recognized as one of the richest marine ecosystem in the world. Some may view these tide lands' resources as the lower end of the the marine life cycle, but they dre an importante necessary link in the chain. Tidelands are the more vulnerable resource in the ecosystem's habitat and was the most damaged by the oil spill. Along with that damage and the present pressure of fast pased development of the surrounding property, there is an immediate need for increased habitat protection and the resources conservation. It is fortunate that there is a window of opportunity to provide for the vidbility of the birds, plants and marine life resources. Homer is prepared to dadicate some public property to conservation and some private property owners are willing sellersofthesp lands for additions to the Kachemak Bay Critical Habitat Area.

Your assistance is requested in encouraging the Exxon Valdez Oil Spill Trustee ___ Council to fund the purchase of these ____private properties. Present and future AlasKans will be privileged to the continuing enjoyment of the birds, clams, fish, recreation and beauty of this area. Thank you for any consideration Sincerely Dale Bondmant HC 1 Box 1197 Soldotna AN 99669 •••• Copies to: Mr Frank Ruo, Ms Deborch Williams EVOS Trustee Commissioner Alaska Dept of Fish & Gime US Dept of Interior ···· ····· ______ · · · · · · · · · . .

· · ·	•• `		 			
					•	



Kachemak Bay Shorebird Festival P. O. Box 541 Homer, Alaska 99603 (907) 235-7740

February 28, 1997



EXXON VALDEZ OIL SPILL TRUSTEE COUNCIL

Exxon Valdez Trustee Council 645 G Street, Suite 400 Anchorage, AK 99501 (907)276-7178 FAX

Dear Trustee Council Members,

The Kachemak Bay Shorebird Festival is a unique partnership among local businesses, non-profit groups and government agencies. Since 1993 the festival has centered around the staging of hundreds of thousands of migrating shorebirds in Kachemak Bay and specifically in the intertidal areas of the Homer Spit. By educating the public about these specialized habitats and encouraging them to observe the gatherings of shorebirds here, the festival has not only increased public awareness of the phenomenon, but has also helped businesses in the area increase revenues at a time of year when tourism has traditionally been slow. The success of the festival depends on maintaining suitable open space and habitat for the returning shorebirds.

Much of the remaining natural habitat on the Homer Spit has been drastically altered or reduced in the past few years as industrial uses there accelerate. Areas where people used to hike, ride horseback, beachcomb and watch shorebirds have been dredged and filled and no-trespassing signs have sprouted. Much of the remaining intertidal areas and low lying vegetated habitats are privately owned and could potentially be filled or altered to the point of destroying the habitat values forever. Many of the private landowners have indicated a willingness to sell their property at fair market value.

We encourage the Trustees Council to consider the purchase of intertidal lands identified by the Kachemak Heritage Land Trust on the Homer Spit and Beluga Slough in order to protect and enhance the intertidal resources that were harmed by the oil spill. In addition to helping to restore injured species, the acquisition of these properties would open up lands currently closed to public use and provide new recreational opportunities for birdwatchers and other public uses.

Sincerely,

cc:

Dorle Scholz, Coordinator, for the Shorebird Festival Committee

Governor Tony Knowles Commisioner Frank Rue, AK Department of Fish and Game Deborah Williams, US Department of Interior

February 28, 1997

Mr. Frank Rue Commissioner Ak. Dept. of Fish and Game 1255 W. 8th Street Juneau, AK 99802

Randall Z. Davis P.O. Box 772 Soldotna, AK 99669

Commissioner Rue:

As an avid outdoorsman, birdwatcher, and professional biologist, I am urging you to use your influence to stop the degradation of wildlife habitat by industrial activities on the Homer spit. Each time I visit Homer, I am appalled at the takeover of the spit by logging interest and consequent habitat destruction. Wetlands important to migrating and nesting shorebirds are being lost at an alarming rate.

Placing property into ownership by the state may be the only way to provide the type of responsible stewardship required for these lands. The area was injured by the Exxon Valdez oil spill and that being the case, properties there are candidate for acquisition with Exxon Valdez Oil Spill (EVOS) funds. Few opportunities exist to protect these lands and the wildlife and human activities associated with them other than purchasing them. So I encourage you to do all that is possible to support the protection of these irreplaceable resources.

Sincerely,

Randall Z. Davis



EXXON VALDEZ OIL SPILL TRUSTEE COUNCIL



Dr. George C. West P. O. Box 841 Homer, AK 99603

February 26, 1997

Exxon Valdez Oil Spill Trustee Council 645 G Street, Suite 401 Anchorage, Alaska 99501-3451

Re: Small Parcel Purchase in Homer

MAG 1997

EXXON VALDEZ OIL SPILL TRUSTEE COUNCIL

Dear Trustee Council Members,

This letter urges your support for the acquisition of several small parcels of wetlands on the Homer Spit and in Beluga Slough in Homer that have been nominated by the Trust for Public Lands with full support of the City of Homer and the Kachemak Heritage Land Trust.

As a resident of Homer since 1984 (and Alaska since 1963) and as a biologist, I recognize the great importance that these lands have for both the future of wildlife and the future of recreational tourism in Homer. The parcels are all in intertidal areas now in private hands, heavily used by migratory birds, and sometimes used for local recreation. Intertidal beaches, mud flats, and rocky shores were hardest hit by the 1989 oil spill and these parcels represent some of the few opportunities for the Council to protect sensitive intertidal habitats.

The parcels proposed are adjacent to other lands now being set aside for wildlife and recreational use. The City of Homer and the U. S. Fish and Wildlife Service are both active in planning and initiating educational and recreational programs for the use of their lands; the proposed parcels would increase this opportunity and serve to protect larger contiguous blocks of intertidal habitat, which is critical if migratory birds, including some of the injured resources, make continued use of these lands. Nearby development has seriously threatened the intertidal areas along the Homer Spit. A large block of Spit land was recently dredged and filled for a barge basin and log transfer site. This area was prime upland shorebird habitat until it was destroyed. Action to protect the remaining lands along the Spit must be swift to prevent the loss of intertidal habitat there.

You are aware that the parcels under consideration are within an area recognized for their importance for wildlife as they are within the Kachemak Bay Critical Habitat Management Area and Kachemak Bay International Site of the Western Hemisphere Shorebird Reserve Network. The annual Kachemak Bay Shorebird Festival depends on the migration of some 30 species of shorebirds that utilize the intertidal areas in these parcels each spring. If these and adjacent lands are lost to development, the great educational opportunity created by the Festival will also be lost. The future of our wildlife - and the future of recreational opportunities for our citizens - depends on the protection of habitat in areas such as Homer.

Once again, 1 urge you to acquire these parcels for the protection and enhancement of injured wildlife and recreational resources.

Sincerely.

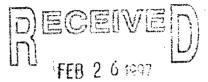
George C. West



United States Department of the Interior

OFFICE OF THE SECRETARY 1689 C Street, Suite 100 Anchorage, Alaska 99501-5151

February 20, 1997



Ms. Victoria A. Schirado, Director Pratt Museum 3779 Bartlett Street Homer, Alaska 99603

EXXON VALDEZ OIL SPILL TRUSTEE COUNCIL

Dear Ms. Schirado:

Thank you for your letter, dated February 11, 1997, regarding Homer's efforts to protect land on the Homer Spit and the Beluga Slough as permanent conservation areas for the protection of wildlife and public enjoyment.

As Secretary Bruce Babbitt's designee on the Exxon Valdez Oil Spill Trustee Council, I look forward to reviewing these properties as part of the EVOS restoration process and under the process and procedures established by the EVOS Small Parcel Habitat Protection Program.

For your information, I have previously met with Chris Rogers from Trust for Public Lands on this matter. Thank you again for your letter.

Sincerely,

Deborah L. Williams Special Assistant to the Secretary for Alaska

cc: √ Molly McCammon, Executive Director EVOS Trustee Council

TONY KNOWLES, GOVERNOR

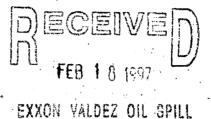
STATE OF ALASKA

DEPARTMENT OF FISHAND GAME

OFFICE OF THE COMMISSIONER

P.O. BOX 25526 JUNEAU, ALASKA 99802-5526 PHONE: (907) 465-4100 FACSIMILE: (907) 465-2332

February 12, 1997



TRUSTEE COUNCIL

The Honorable Jack Cushing Mayor, City of Homer Homer City Hall 491 East Pioneer Avenue Homer, AK 99811

Dear Mayor Cushing:

Thank you for your recent letter in regard to efforts to protect lands on the Homer Spit and in the Beluga Slough.

The City of Homer's commitment to safeguarding the habitat values on lands owned by the city provides a good example of responsible stewardship for these valuable habitat areas. It is my understanding that the City of Homer, the Kachemak Heritage Land Trust, and the Trust for Public Lands have been making some progress in the effort to identify parcels and secure options for acquisition and that some parcel nominations will be submitted for consideration through the *Exxon Valdez* Oil Spill Trustee Council's small parcel program.

Thank you for your update on this effort. I look forward to learning more as the parcel nominations are brought forward and evaluated through the Trustee Council's small parcel program.

Sincerely,

for Frank Rue Commissioner



11-K2LH

an printed on recycled paper 5 y C.D.

ratt useum

Homer Society of Natural History, Inc.

3779 Bartlett Street, Homer, Alaska

FEB | 3 1997

February 11, 1997

Deborah Williams Special Assistant to the Secretary for AK Office of the Secretary Department of Interior 1689 C Street, #100 Anchorage, AK 99501

Dear Ms. Williams,

The Pratt Museum in Homer is dedicated to the process of education by exploring the natural environment and human experience relative to the Kachemak Bay region of Alaska and its place in the world. Our mission is very closely aligned with that of the Kachemak Heritage Land Trust (KHLT). As Director of the Pratt Museum I would like to encourage your support of the efforts of KHLT and the City of Homer to protect undeveloped property on the Homer Spit and Beluga Slough.

Permanent protection of these sensitive habitat properties are an important concern of the Pratt Museum in that we are charged with the interpretation of our natural environment. Adverse development of these properties would impact not only our abilities to teach our audiences the value of these habitats but also put these areas at risk as mainstays of our local growing tourism industry.

It is my hope that you will support the KHLT and the City of Homer in preserving these two dynamic properties for the long-term economic benefit of the entire community.

Thank you for your interest and consideration.

Sincerely,

Victoria A. Schirado Director



E-Mail: pratt@alaska.net



We the undersigned support purchase of key parcels of private property from willing sellers on the Homer Spit and in Beluga Slough by the Exxon Valdez Oil Spill Trustee Council in order to preserve important wildlife habitat for spill-injured species that is used and viewed by thousands of Alaskan residents and visitors each year.

Name (Print) Address Phone Number Name (Signature) 406 Hone Soit HANDICRAFT 235-0712 Box 15025 Z35-5541 om 704-769-0569 CB 98VIRIAIA St \$72 ITZ, Mark 16310 Kirssury Announce 807-3451340 KI-The (regent Orive A 561-6841 110HUI105 1065 lark EU-189 Nomor At (on have mon Cino ELERIC 1814 0 HCO4 9314 A Falmer AK 1745 4471 David Ecker -9050 RITODES HEIDI BOX 175 HOMER 235 Reberra S.Hutchinson 262-5256 BX2585 SALOtha i Julie . A POBR114 235-4382 Viennet 202.521 WICHINSON 103064 Skyline Honer Frazer 235.388 R.v HONER 235 2107 FULI 572 Animan A Till ALDA ZIEUUCIUS Bx1573 235-369 . AK 2101 Mt Arian Honer 10647 està Kan 99603 TUL 407 Mary Schroer 57610 Clover 99603 Homer 7 Creek 235-4065 G Goulette Box 15297 the 2624 GLACIER ST Anch 99508P.O. Box 731951 Arch AK 94172 Ima-AK99654 P.O. BOY 2235 PUBAX 980 Jon M Pelerson 347-A4 Dailey Anchorage 99515 Mollie Bunum P Stherlork POBOK ZOZ 1 in 99677 KLARROLL BGX1252 Hon=KAK9150 return petitions to Kachemak Heritage Land Trust, PO Box 2400, Homer, Alaska 99603

We the undersigned support purchase of key parcels of private property from willing sellers on the Homer Spit and in Beluga Slough by the Exxon Valdez Oil Spill Trustee Council in order to preserve important wildlife habitat for spill-injured species that is used and viewed by thousands of Alaskan residents and visitors each year.

Name (Signature) Phone Number Name (Print) Address Boy 267 Van 235 POROX 2994 235-6262 Stone 6841 DAISY LEE BITTE Kathy Steben 29603 Homes, AK 3665A Bon Walter K.W. 80 ulor DEX 128 tomer. 12 99603 Puring 521 99603 Homer Ak P.U. Bax 1868 Michel 199669 Val 124 81-Jh Hp KUNIN 412-36 AVE SEATTLE WA 98122-6411 C.)R Box 2816 Soldotra 99669 262-4965 DIANA IS RHOADES Box 2397 Homer SILWS MARAN .I. WEBBRB 106 W BUNNELL Home A. AK 99653 Kutt ARG Hobo 40015 Waterman Rd. HowerAK 32603 EI POBOX2296 Homer AK 99603 Jenniter Edwards BOR 305 HomenAll 99603 15344 9943-636 16CN MAG Koy 1498 have CAN ober. 99603 Patricia (Valone Box 1498 Home PO BOX 1124 Hanex Newby AGOA 9963 An 996023 BxI MATZLANN ROWL AK 99669 Soldetra DAVID 2707 1100 E Newton Sr Seattle WA 9810% MARTHA WYCKOPF-BYRNE ma MICHAR YOJRKOWSKI 3059 KACHEMAN DR. HOMOR AR. 91 Karla, Freeman 53135 MKNeil (Yn Rd Hone AKG Please return petitions to Kachemak Heritage Land Trust, PO Box 2400, Homer, Alaska 99603

We the undersigned support purchase of key parcels of private property from willing sellers on the Homer Spit and in Beluga Slough by the Exxon Valdez Oil Spill Trustee Council in order to preserve important wildlife habitat for spill-injured species that is used and viewed by thousands of Alaskan residents and visitors each year.

Name (Signature)	Name (Print)	Address	Phone Number	• • .
Naudi la fin	Down las A. LI	a 7665 Ba	Walters Hour 36 18	
At 10 - Co	Stew Zimmer	may BER1241	235-5593	-
A CALLAND	FRAD PACCAMPB	IL Pax 3		. <i>•</i>
Hand Hand	LAURA Brook			
Att Matthew	PAT MATTICUS			
Mark Schelluberg				-
Thomasia, Busliely	Thomas W. Buslar	12 18734 M/m/	Your Cit HAC 345-0005	
1116 Dum	William Dunn	2 Dox 15043	FC PIWS 235-7578	
Rail tufue	Kan Stoffers		2, Human 235-8131	
"Melex Rather	· · · · · · · · · · · · · · · · · · ·		Benwellers#1235-5379	
tinn Olmi	Sames Odm		4.1112ct 235.6517	
Jihrinrould (Thalie Stick	K. Uhnis Follout		<u>55 Sterling 260-4958</u> 3713 Howen 235-4349	
Ina F. Tuch	Una F. Tuck	1833 6	iel, Loo La. 563-2532	
Sui 14 -127			IFON LET LA AMER 95 507 52.	5-9532
JUNE MARIELIM		ENADED BOX 17		
· ·	······································			
			a a series and a second sec	
		·		
·*************************************			1	
				
•			**************************************	*
	-			

We the undersigned support purchase of key parcels of private property from willing sellers on the Homer Spit and in Beluga Slough by the Exxon Valdez Oil Spill Trustee Council in order to preserve important wildlife habitat for spill-injured species that is used and viewed by thousands of Alaskan residents and visitors each year.

Phone Number 2487353 Name (Signature) Name (Print) Address Helenetciner PO Boy 240584 Anch 4k 99524 ر مە Marai Blanding PO BOX 3355 K 99603 : Haner TN R MARKEDS PO BOX 671002 CHUGAK AK 672.05: (-8 177 060 Knuther JKIDT MAM MC CARI nc.445.2115 Sorbus Wa 509 Sterling Huy 2315-6452 Lorrene Stoby Lousie Benson land View (+ 235-849 POB Michael Car Эr. rodiak At 235 SUSAJ CUSTING 142 HOMER 674. 2 ヤシ R.DO HOMER 97603-2356672 RIEK HODNESS P.O. 29 EN: 11.28

۰.

÷

We the undersigned support purchase of key parcels of private property from willing sellers on the Homer Spit and in Beluga Slough by the Exxon Valdez Oil Spill Trustee Council in order to preserve important wildlife habitat for spill-injured species that is used and viewed by thousands of Alaskan residents and visitors each year.

Name (Print) Address Name (Signature) Phone Number arve HARtcher Box 575 235-2561 PORox 2608 Soldohu ora フィンージロンら 1 acerna -2800 135-8485 4D Kin Scooline -722 ann 724 22205 Ky way D-Andi 99515 3498677 Cuzisele 2501 150x 91603 PPSTG BOLLEW BACH 99603 P.D.R 2029 ~P. stie Mich 10203 TOLLY \$ 224-5372 Ghicadus Surava HIZADO OMER VU1 ٧O MUKE SIRC CIOS mo Frice Box uh à 134 NUCALINAT + 99556 Hernener Ancrew 7/1 a TOWLOW 13030 BW MIDIA 94515 B-1282 Ar 9.2500 Livin HONKER TK Jesta And1 41516 13120 FOSTERKA JUBO WAYLIAMA JARED chumai HCJHBOX 135-1997 ЬX B042899 Jackson Dama

We the undersigned support purchase of key parcels of private property from willing sellers on the Homer Spit and in Beluga Slough by the Exxon Valdez Oil Spill Trustee Council in order to preserve important wildlife habitat for spill-injured species that is used and viewed by thousands of Alaskan residents and visitors each year.

Phone Number Name (Signature) Name (Print) Address Mok: Cheen -0595 5xx25. Deity Lu 2846 Marelli 593 lovels Wa CHMIDT B7185W. THOMAS RO 6910 no phone P.O. Lox 1842 Homer AK. slow Hotfman. PAROXADER HOMER AK 8937 teran Schumachor PUBOY2282 Homer, AK 8937 14555 POBOX 1233 Homer AK 99603 beran GLENN F. CALOWELL BOX 2308 235 UH Homan 99603 Pa Box 2132 Bradlen Klooch! Homes 99603 No phone ÷ ... Please return petitions to Kachemak Heritage Land Trust, PO Box 2400, Homer, Alaska 99603

Homer Spit / Beluga Slough Protection Project We the undersigned support purchase of key parcels of private property from willing sellers on the Homer Spit and in Beluga Slough by the Exxon Valdez Oil Spill Trustee Council in order to preserve important wildlife habitat for spill-injured species that is used and viewed by thousands of Alaskan residents and visitors each year.

Name (Signature) Name (Print) Address-Phone Number John W. Schoen 12640 Lupine Rd Anceasil 345-7894 VIKGINIH WELLE IGSE B ATTIELS INCHLICK 1960 Leithra wille 1159 E. Bally Out MAUNE BIESSEL Avie Fich 54795 1-DMC2 99603 BIESEL 54795 Flurey Ave Homes 991.02 SUSAN 7209 BOX 1075 Itemer CAT 335-7496 TONIB LONDAN HC 85 Box 9297 Each River 694-54: 111223 Sallis Down Jathy PSHERLOCK PO POX ZUZ STERLIN AK 99672 262,455 Nathan Senner PO BOX 102264 Anchorace, AK, 995 10 2138 Box 511 Sewain 99664 224 5312 UARK LUTTION Box 81743 Ferlente AK 479-454 Kenneth R. Whitten 1627 W 14th Love Cuck Ak 9:501 278 34. CHIP DENNERLEIN) Brice Ballen HCRT Box 9247 Eryl Kin 99577 614-143 104E Annade Hom 235 830 BeN GMIte 4011 8750 N Douglas Huy Junear 586 3424 Dianne Anderson 99603 Box 2661 Homes DANIEL ZATZ 235-4202 John L Martin Bix 3283 House 97403 235-6546 ASOK Karen Milande Bex 1622, Monur 235-2 MARI JAMIESUN TO BX 147283 ANCH AK 99524 277-6270 SHIRLEY FOR A 60796 Horison (4. Homes-Colle idente POPER3713 46 MerAK 99603235-13 UINE Laurie Danel

We the undersigned support purchase of key parcels of private property from willing sellers on the Homer Spit and in Beluga Slough by the Exxon Valdez Oil Spill Trustee Council in order to preserve important wildlife habitat for spill-injured species that is used and viewed by thousands of Alaskan residents and visitors each year.

Name (Signature)	Name (Print)	Address	Phone Number		
Main Glad Angs Garol Harcin Dan A Chartier	DAVID CIZASKI THAN HIREP CAROL HARDIN CEU BUTCHE WALTER SONEN ALIX CHARTIER	ANCIPOR 6 PO BOX25	2 <u>AB5 AK277</u> -8 563 <u>235-1025</u> 2512 <u>235-12</u> 3	14 3189 7 3	
	······································	· · · · · · · · · · · · · · · · · · ·			
				, , ,	
			·····		
				3-	
				.*	
				• •	

We the undersigned support purchase of key parcels of private property from willing sellers on the Homer Spit and in Beluga Slough by the Exxon Valdez Oil Spill Trustee Council in order to preserve important wildlife habitat for spill-injured species that is used and viewed by thousands of Alaskan residents and visitors each year.

Phone Number Name (Signature) Name (Print) Address T. I Mark (907)696-216 AK 99603 Gerard 10B901 TIMNIT YOB ISTH 9910-AIC 99669 15042721 Seld nward ADROK 2221 Soldotra 99669 CAROLA, ADERHOLD 350 Grubstake Ave. HOMER AK 99603 14530 Echo St. Anchorgo 975 Ted Moore AFORGE P.D. Box 15132 CHARLES L HOMED AL 29603 iner's uch 9956 17520 SHOWCUSTLA nach. Ron 501 Lucas Mac 49654 POB 3584 Hones 99603 3898 108584 atrick ndie l P01223 prs 891 Beik 1 mi دىم 21 incton 2.4645 P. T2man AUE 235-7868 3479 LANDINGS \$1 \$8 Home 199603 335 4229 Pione Heises Jenni fer Sonneborn Mile 5 Olwell Rd. Trappyr Creek, AK 49683 N/t MULE 13 EAST RD ETTH FREDERICIC comer NK 99603 Dot 2111 8357 Kesingen Marshall SIC30F-WAIFMDAd Home - 17,80 MASS 4490 8 H 11 Pel Homer 8788 Arnil 454 Service Terrace Watsonville, (A (408) 732-24/2 CHRISTINA HYDE 1.0. AX 2094 HOMER AK 19603 235-2308 SALLY OBERSTAIN 12821 Md Place Air 99516 AUTO Jim Strattan And Anchorage 99515 5400 D. Dimenal Blud#14 Serveral AK 19/0/ Philippinger Box 2304 Roady MACAMPARI 019603 mer At 7×321 Please return petitions to Kachemak Heritage Land Trust, PO Box 2400, Homer, Alaska 99603

We the undersigned support purchase of key parcels of private property from willing sellers on the Homer Spit and in Beluga Slough by the Exxon Valdez Oil Spill Trustee Council in order to preserve important wildlife habitat for spill-injured species that is used and viewed by thousands of Alaskan residents and visitors each year.

Address Name (Signature) Name (Print) -Phone Number DACA 0 1031 235 6576 Heim bur D() $\lambda h 3 h$ 1224 VU. IFe chi 2 W. 76th Anch AK 81 2421 BUNTING , O Bux 771 Stones SUSIAN -2381 235 SEAFGIA 4067 Mullelin lones Komi 3441 Lisa McGrew P.O. Box 2016 Homer 0617 6942477 10818 Stauple Dr. Each BRUCE H MATTON 10818 Streple De KAREN A. 224-7078 PORNY 1827 Sechard Anchor Koit 235-1277 HC67 BOX 912 Sox, 10.44 may AK 99603 Slaven -7150 159 amobell PO, 10 y 2208 995228487 258 Duginal 3942 Uhmer. 99603 8421 AF Pioner Do Ancholase 99504 11600 Paldode La Anchivage 9956 ben JWilson Andrane gesth 3310 Spannudar 8421 Pioneer 99504 Dude x/0/3 achen 235-0168 ane 4013 Homen 235010 20324 Ru Jan Easte Rime All 6949002 Box 3189 Malmer AK. 746-6000 Pa Tur AK 99603 235-6755 Sor Bux 411 imer Harrow njon 1065 Carliquer Cf 1 tomes 235-8922 592-3753 MPP Bux SZSI Holak 4K 2589 Honer 235-0712 NAPA DEAL NDA Please return petitions to Kachemak Heritage Land Trust, PO Box 2400, Homer, Alaska 99603

We the undersigned support purchase of key parcels of private property from willing sellers on the Homer Spit and in Beluga Slough by the Exxon Valdez Oil Spill Trüstee Council in order to preserve important wildlife habitat for spill-injured species that is used and viewed by thousands of Alaskan residents and visitors each year.

Name (Signature) Name (Print) Address Phone Number
Jean Boten JEAN BORENI MARINETTE, WITIST32048
Sameka faken: Tametik Baker Avenue Point AK, 907235-6331 Sally Man Sally May 2150 Stranford 907-276-2469
Traft For Jaret Fink PU-BU 1644 Homer 235-5260
Kindad & Chies Rappace H. Witst 4103 Blackerb & Junean Ap 130-4048
Ame C Bacinski po Bx 101972 Arch AK 99510 272-188
Flame Challed Elaine Challer POB 4010 Homer, AK 235-6112
Butura Schniederhamp Barbara Schniedestonp 2111 Capton Dr. Archorece 95516 345-357
Jodee Dice Jodee Force, 550 Lochramon Wasilla 313-1472
Silda Stolly fues, Boy 1205, Homes, ak, 99603
John Munell/ Jodie Murrell 7331E. 215+ Apt A Anchorage 333-2773 Dohelts your Dolietta Davis P.D. Brolly Homen Ad 9603 235 4382
I you Ohrman GAIL THOMPON Box 2189 Homer
Atty Smith Kathy Smith Box 3099 Homes 935-5523
1 Torman Waitmon Morman Waitmary P.D. Box 897 Home 235-0624
Margaret Ral queue Hackart LAVIGUEU P.D. Cov 1925 Homer 235-2206 Sollie Dodd Butters Sallie Dad - Butters Po 1223 16ome -5994
Jale & Glaust GAYLE E. G. FORREST POB 15261 FRITZ CESSK 5-747
Tourel Atarper Louise Harper 1341 Blackberry St. Anchorage 99502 Ingrid hM hunstry INGRID 1746 INSTRY POBOXISTE Homon 236-6608
Leesa With Carnes 1753 Burnister Ra Anchorage Al 9500 2791195-
Tothe Robergen JOHN WENGER 3217 DOILDR. ANCH. AK 562-5838
Please return petitions to Kachemak Heritage Land Trust, PO Box 2400, Homer, Alaska 99603

We the undersigned support purchase of key parcels of private property from willing sellers on the Homer Spit and in Beiuga Slough by the Exxon Valdez Oil Spill Trustee Council in order to preserve important wildlife habitat for spill-injured species that is used and viewed by thousands of Alaskan residents and visitors each year.

Name (Signature) Name (Print) Address Phone Number CARINER HELD POROX 2551 HOMER 235-60516 EDWARD SALAZAR RUBUX 77061 & BAGLERIVER 696-1780 2200 Stopple An ANCH AK 345-2328 man Shirlie Cubble 235-829 Box 84 3 Homer NANCY NELSON HC-1BOXIIGA SOLDOTALZO W Freenen 200 Steeple 345-2328 1960 7, 235 6 BARBARA HILL P.D. BOXB26 HONER S. Umont/4365 Parking Soldytry W.E. PEL BBOX 3176 99669(2(2-5750) AK USAN KATHYNNE DEFL HEMPER. 235-1017 ELEANOR KLINGER P.O. But 135-5927 937 HOMER -10asille AK 99687 Po Box 870075 ALFRENA ALLARD BUXBTOOTS Wesilo AK 9965, Hnilley Box 148 ANCHOK PT. 99556 235-845 NDA FEILER 56602 Pre POBOX 72B 99603 Homer, Ak iamF. Graine Homor AK. 99603 Craine P.O. Bor 728 arbara loraction 721 Pour Aucher 995/5 aware Benk. 3816 Kmil AU. 99517 renny Loos Gladva hor Pt 99556 1. Dandone M.D. Box terdina Valene Ellott In Ellige 8318 Temde (ir. Ancheman 9955 Homer AK 99603 Joy steward PO BOX 3576 Sharon Bayer PD B012832 Ark 99602 PO BOX 3394 ARD LWHITAKE Home AL 99425 40.Box 2468 HOMERAK 99603 KAdl G. Tchased 1307 W. 13 44 Anch. Ale 99501 Linda Groun WN SHILLIGAR 440 W. ISTUTER ANCH 277-7679 Jok P.O. Bac 1445 Howen AK * AZPH BROSHES 235-5460 rolles MARK ALLAN 20.B 1981 3358407 HOMER AK Please return petitions to Kachemak Heritage Land Trust. PO Box 2400, Homer, Alaska 99603

Homer Spit / Beluga Slough Protection Project

We the undersigned support purchase of key parcels of private property from willing sellers on the Homer Spit and in Beluga Slough by the Exxon Valdez Oil Spill Trustee Council in order to preserve important wildlife habitat for spill-injured species that is used and viewed by thousands of Alaskan residents and visitors each year.

Name (Signature) Address Phone Number Name (Print) 5. #-L; 40560 Hansel Daire Homan 235-6594 ETTERVALLEBLY JOSOHANECEKACHMEY 2356594 lea Mylicely Solt fus Chaley PoBox 2436 Homer 235-2376 235-8610 POBre 4086 - Homes 5+#301 551 Jean iters 10Box 3821 2166 2-5-7475 5035 lixubuch St. HIMON SANGER BUDD - List AVE. No. MOK. MN. 55 HOMER P.O. BK 798 ALC FESIS SYDI Carlove #204 Andiance Burbara ENGLISH-Blunger COOD 100 - N. P. N. BOOKLIN PK Bellender M Moore 14530 Echo & Anchrais 99'516 348-1355 ARMSTRONG P.O.B. 38 HOMER AK. 99603 MICHAEL A 510 ARTHUR B. KETTLE. P. O. Box 3355 lomer 105 KAChemak way2 99 Homer 775 アノフ tu che 67 A11047 1ch 11041 M 9951 Box 2617 Nomer 235-5945 JACK W LENTRER 330-2/63 99.507 5101 Whyspering Sour And AM 345-4205 608-774 235-8788 09123 Hower 5-7344 2163 Belieu 23 C.ev. C. FUR Himen A'C Huch HC 245-445 19Xa.M Hamosa Dr. 3000 Homer AK 9960 3 RA BOY 737 inin D. Box PO BOX 15244 HOMER AK 99603 1 Min N mrdinord Please return petitions to Kachemak Heritage Land Trust, PO Box 2400, Homer, Alaska 99603

Homer Spit / Beluga Slough Protection Project We the undersigned support purchase of key parcels of private property from willing sellers on the Homer Spit and in Beluga Slough by the Exxon Valdez Oil Spill Trustee Council in order to preserve important wildlife habitat for spill-injured species that is used and viewed by thousands of Alaskan residents and visitors each year.

Name (Signature) Name (Print) Address Phone Number Crm P.O. Box 286 907-442 -256 _estie Ken Kotzebue 9975 MALORIA POSTAN 504 SAUHCI VARION Ba 90 9415712 09676 alleetna H 233-3057 3005-99517 610 ANC PRMAN Wan Anch 14070 901 ANGH CUNNINCI Box (827 Soldown All '19669

Please return petitions to Kachemak Heritage Land Trust, PO Box 2400, Homer, Alaska 99603



Dear Trustees,

We wish to congratulate and thank you on your recent purchase of 30,200 acres of land from the English Bay corporation. The Kenai Fjords tracts offer extraordinary portunities for the restoration of pink salmon, marbled murrelets, sea otters and other ecies, in addition to cultural and archeological resources damaged in the *Exxon Valdez* oil spill. We ask, however, that you pursue land acquisition agreements with other Native corporations such as Port Graham as well. These inholdings within national parks in the spill zone provide more of an opportunity to study, restore and protect the local ecosystems. Thank you for your time and consideration.

State Name Street. Zip Code City 3803 Taylor St. Chevy Chase 1) Jeremy Arlin 20815 MD 2) Christof 4938 Quelei Jonth MD . 20905 With Maria State Cilier Janie foist 2005 2938 Bellevhe Ter NW Washington D1. 2016 Bale 11504 Big Aney Way Cutomic 0854 MD - LOVEN 3544 Brandy wine st. NW Washington, DC Z0008. NW Wash DC 20015 Han 3502 Krinnyinede PI 7 Warrenton Dr. SilverSonner Ma 20004 Utzer. Erica Walker 8715 1Stale #232C Silver Soriva MD 209117 2855 NW PEYSTER 2846 Washington AMES 20008 It. NW Wowh DC 2005 Queiada avolun D'Alesier 3519 Wash 2000 8 Fox 4719 302 St N.W. NC 2400 4kt Stel ashind 20015 202 15) Detta auturin Mabley 4030 Sligo NE Wash DC 20011 Rd. Mill Suzanne Kard 1916 Billmore St. NU Washington DC 20009 16) 17) Andrew T. Dickorg 2209 Hall ALNW Warnington DC 20007 18) NANA FRIEDMAN 6807 BRADLEY BLVD. AETHESDA MD 20817 3307 Northumptin st. N.W. Ward. D.C 20045 01 19) Baumgartner 3057 Albemarler WDC 20008 INDOMAR ST NUL 111V (4)(0) n non o 4720 MARA Kheman 47 BSt. NW Wash D 50010 n.C Macarthur Blud. N.W. Wesh 2000\$ 4913 Hemslein

City State Name Street Zip Code 24) Myron Macauley 18 17th st. Nash. DC 20009 1.1 25) Joneh Homilton 753013th St NW Wash DC 20017 26)<u>San</u> JOJZ Candeda H Wary DC Borth 20007 Massacher, 18 WE #1219 Washighen, DC 2000C 27) //chin White 4000 Uneterd & Boll: My lone Bettes 28) Saral MD 29) Pache 4400 Riage St. Cherry 208,5 ase Maitura Jewlands At. Chevy Chase MD 20815 30) Kathleen III A 2230 California St. NUL Wash DC 20008 31) Tim Carey 5778 Central Aven S.K. Which D.C. 20019 ustria 32)___ Cathedral. N.W Wash. D. Caine 3009 the 34) Illia (reidenson 110 2rd St NE Whish D 20002 KNUL MOULISKEN 2775 UNKOWN (M, NW) P.C. 2001 367 Jutin Schwar 2444 32nd St. NW Washington 1). (. 2000) 37) Sean Wohndop / 10718 Castleton Way Hittering MD 20774 3847 Macoul St. NW, Washyten, DC, 75016 38) Reterson 525 Kings Park Drive Springfield, Va 22151 St. NW 20016 List Davis Ol 4484 Leton Hagh Prod 41) hevy ChaseMD, 2005 7729 Brookville RI Border \$ 5305 DUVAIL Dr. Bethesda 44) Isabelle Liberman 1339 30+1 St. N.W. Washington DC 20007 2900 A5th Street NW Washington DC 20016 45) Faith-Inn Journ 46) Emily Plumb 1300 Providence Ter McLean, VA 22101 7004 Bradley Blud, Bethenda, MD 20817 Lara Tkatch Takong Fark MD 20912 Brank 7629 carroll Are 48) JU 9619 Flower Ave Silver Spring, MD 20401 Lacob Freedingen 50) eveland Ave . Nw woolington D.C. 324 51) 3904 In gomar St NW DC 20015 son 52)

][



EXXON VALDEZ OIL SPILL

TRUSTEE COUNCIL

Suzanne Konopka 75 Reed Road Asheville, NC 28805 May 10, 1997

Exxon Valdez Oil Spill Trustee Council 645 G Street, Suite 401 Anchorage, AK 99501-3451

Dear Sirs/Ms.,

I applaud your actions in approving the transferral of seven tracts of land to the Kenai Fjords National Park. This is a magnificent decision! I encourage you to continue your efforts and pursue similar land agreements with Port Graham as well. Good work!

And the second second

A State .

Sincerely, *Juzame Konople* Suzanne Konopka

Exam Voldez Oi spill Trustees 645 G Street Scrith 401 Anchonoge, Alashar 99501-3451 Dear Sins/ madams: I wonk you for you wonk to the point is protecting over 421,000 acres of land affected by the Exces I oldes ai spil. I am very happy to su the transfer of 30,200 are to Konni Fjords National Park from English Bay I would also like to see you pursure land acquisition agreements with Port Groham, another Alasha native corporation, and any ether natrice corporations holding and interests in the onen. All the will be a great benefit to the part and the specie and hie the Thank gong for your work. Incenty d)eceive| Orson H. Lefler 8701 Bear Creek De MAY 1 6 1997 Actin, Tr 78737 EXXON VALDEZ OIL SPILL TRUSTEE COUNCIL

56. Jt. Junte. 761 mchorage AX 99501-3451 To, Exxon Valding oil spile Trustees ____ would like to unge you to support and piercue land acquisition agreements with Port Grakam and other native Coporations that own property within national parks in the Spill yore i've must protect our wide life and Coaster boarders I save on TU. how the oil spill killed wildlife, we led to prevent this from Thankyou, ever happening again : Kelly Paffer DECEIVED 217 lu Main myerstown PA 17067 MAY 1 4 1997 EXXON VALDEZ OIL SPILL TRUSTEE COUNCIL

5/8/97

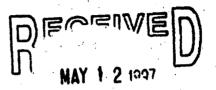
Dear Trustees:

Please pursue land acquisition agreements with Port Graham and other Native corporations that own property within national parks in the spill zone.

Sincerely,

Gladys A. Baldwin

Broker/Owner

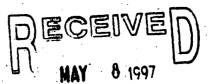


EXXON VALUEZ OIL SPILL TRUSTEE COUNCIL

Baldwin Realty P 0 Box 122 Mitchell, SD 57301 -



Exxon Valdez Oil Spill Trustees 645 G Street, Suite 401 Anchorage, AK 99501-3451



EXXON VALDEZ OIL SPILL TRUSTEE COUNCIL

To: Exxan Valdez Truster Council, Congratulators to the trustees! Acquiring ablitical land for Kanni Fjords will make the park & its residents wildlife much nove secure = the caring years. I may your to regoliate similar agreend with Part Graham and other corporations that own critical parcels within the spill damage zone. Thek you j

Rive Frederick



EXXON VALDEZ OIL SPILL TRUSTEE COUNCIL

Richard Davis P.O. Box 23 Oliver Springs, TN 37840

Exxon Valdez Oil Spill Trustee Council 645 Street, Suite 401 Anchorage, AK 99501-3451

Dear Sirs.

I congratulate the council on the purchase of 30,000 acres on the Kenai Fjord National Park Coast. Acquiring these lands will make the park and its wildlife much more secure in the coming years.

I urge the council to negotiate similar agreements with Port Graham and other Corporations that own critical parcels within the spill damage zone.

Sincerely,

Ruhard Dovis

NITA H HENICK 2110 33RD RD APT 14D LONG IS CITY NY 11108 5/1/97 Dean Trustees Congratulation on the transfer of land to the Mate Park Service Please negotiate sinular agreements with Port Gralian and other inpractions that own intical parcels within the own curun, spill damage zone's Sinculy Thank 40 Sinculy Thank 40 Sinculy

eceive MAY 5 1997 april 27, 1997 EXXON VALDEZ OIL SPILL TRUSTEE COUNCIL Dear Exxon Valley Juste Council We will writing to congratiliate the trustees on concluding The purchase of land within Kenai Fjords National Park Acquiring these parcels will make the park and its resident wildlife much more secure in the coming years We unix you to negotiate similar agreements with Port thanam and other corporations that own critical parcels within the spill damage some Sincerely eliniter Menges Jennifer Menges 20157 Nine Mile Rd. Huson, MT 59846 ENNIFER MENGES EFFSMITH 0 Box 440090 59846 HUSON, MT

Elan II 60120 l'an writing in concorris. drait the chiefien presource on motional parts, she information i hous nod 2 hours came to understand Host you are involved in party the which we are the time hours of all realing you doe a powerful and company. Nowen is with to ask your to prise and hode it this situation in a different with this land is sourced and that there people have men pushed to have have your this land your are with this. I will bere your hundring if the nord. I realize Shark yen

Hyun Sturm


ちょうち しんがけい

DECEIVEN MAY 1 1997

EXXON VALDEZ OIL SPILL TRUSTEE COUNCIL Dear Exxon Valdez Trustee Council Congratulations on concluding the deal with the Kenai Fjords. Acquiring these parcels for Kenai Fjords will make the park and it's resident wildlife much more secure in the coming years.

I would like to urge the council to negotiate similar agreements with Port Graham and other corporations that own critical parcels within spill damage zone. This information was taken from the Park Watcher Flash March 1997. Thank you for your time and concern.

Thank you, Bebecca & Sherman

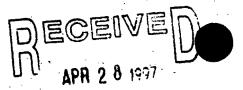


Keter NH 03833

EXXON VALDEZ OIL SPILL TRUSTEE COUNCIL



Dear trustees, Congraid lations on acquiring the Kenai Ford lands P please negotiate similar agreements with Brt Graham and other corporations that own critical parcels of land In the spill damage Zone. -thank you again , SDAVID RAHBARI Nond MAY 1 1997 MAY 1 1997 EXXON VALDEZ OIL SPILL TRUSTEE COUNCIL \$



EXXON VALDEZ OIL SPILL TRUSTEE COUNCIL

Exxon Valdez Oil Spill Trustee Council 645 G Street, Suite 401 Anchorage, AK 99501-3451

Dear Council Members,

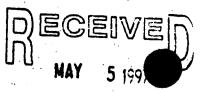
I am writing to you concerning the Kenai Fjords National Park and adjacent lands. I congratulate you on the recent acquiring of 30,000 acres of coastline previously held by EBC. Surely the acquiring of these parcels of the Kenai Fjords will make the park and its wildlife much more protected in the coming years.

As a former Alaska resident I am very concerned with the preservation of Alaska's wildlife and pristine beauty. I encourage you to negotiate similar agreements with Port Graham and other native corporations that own other crucial parcels within the spill damage zone. By acquiring other parcels critical habitat will be permanently protected for all to enjoy. Let us keep Alaska a beautiful safe haven for its resident wildlife. Please write to me and keep me informed about this issue.

Thank you for your time and concideration,

Lucas R. Beatty 2424 I Street Apt#6 Sacramento, CA 95816

Congratulations on concluding the deal to transfer land with the Kenai Fjords National Park to the National Park Service. This transfer will secure the park and its resident wildlife. Please continue to negotiate similar. agreements with Port Graham and other corporations that own critical parcels within. the spill damage zone. Thanks for being a friend of the consist ment. Sincerely, Jim Ciha Jim Ciha 1829 Volk Ave Long Beach, CA 20815 HILD E XXON Valdez Oil Spill Trustee Conncil Baite 401 Anchorage, AK 99501-USA20 APR 2 8 1997 Anchorage, AK 99501-3451 Ավուժուժոնվերուսին Առիսիսինուժոնություն



BETTY R. SEACREST 348 S. Jefferson Avenue Louisville, CO 80027-2619 Ph. 303-604-9827 April 30, 1997

EXXON VALDEZ OIL SPILL TRUSTEE COUNCIL

Exxon Valdez Oil Spill Trustee Council 645 O Street, Suite 401 Anchorage, AK 99501-3451

To Whom It May Concern:

It has come to my attention that some of the monies coming from the Valdez settlement is being used to add some lands to the Kenai Fjords National Park. Hooray! On my most recent trip to Alaska I cruised that Park and was thrilled to see the diversity of wildlife and scenic beauty.

I hope that some more of the money will be used to purchase the EBC coastal lands. Its great to see that the National Park and some unique wildlife are being protected and that the native people are the beneficiaries also.

Thank you for your consideration.

Sincerely, Betty R. Leavest

4/28/97 Dear Trietees Thank you for acquiring the Kenai Fords acre for the National Park Service. Please regotiate similar agreements with Port Graham and other corporations that own critical parcels within the spill damage 2000 Thark your Eve ababa Eve abrahan 8930 Blade Green Lare Colen, np 21045 Valdez 0.15 pill^{USA}20 Trutee Council USA 20 Sty 5 6 St, Suite 40] 2 1997 MAY Anchorage, AK 99501-3451 uses 🗴 neutre

DECEIVEID 767 Springfield Give APR 2 8 1997 Summit N'J 07901 EXXON VALDEZ OIL SPILL apr 25, 1997 TRUSTEE COUNCIL Exton Valdez Oil Spill Truster Conneif 645G. Street, Suite 401 anchorage, AK 9 9501-3451 To the Trustere: Congratulatione en concluding the transfe of ownership of coast line in Kenzi F Jorde National Park. acquing these parcels for Kenig F forthe will make the park and its resident wildlife much more secure in the coming I wige the council to regoliate similar agreements with Port Chan and the other corporations that an critical parcels within the spill damage 3000 Sincerely Jane W. Robertson

Dear Tenstoos!

H-23-97 It is with growt prousure that I heared The Council hus purchased 30,000 acrossin The Kenai Fjords and transformed ownership to the Natil Park Scenice. At Last, all Americans can visit The Only Ejord System in the United States! If The Wildlife be the Rainebersts could Speak, They would thank you as well.

I still hope the council with be able to regotiate similar agreements with PORT Graham + other coeperations that own critical parcels within the spill damage zone.

Wien Support, Fraktude, and Hope, parolell forpore

Mardell **D**. Moore 839 NE 96th St Seattle WA 98115-**213** ATLEN PM ES AFR 1991 Exxen Valdez Cil Spill TRUSTEC CounciL **USA20** 645 G Street, Soute 401 4 nc ho 2 age, AK 99501-345 EC APR 2 8 1997 EXXON VALDEZ OIL SPILL TRUSTEE COUNCIL

Exxon Valdez Oil Spill Trustee Council 645 G Street, Suite 401 Anchorage, AK 99501-3451

Dear Exxon Valdez Oil Spill Trustee Council,

I am writing you about that fact that critical coastal lands were added to Kenai Fjords National Park. Here are some things I would like to say to you:

- I would first like to congratulate the trustees on concluding this deal. Acquiring these parcels for Kenai Fjords will make the park and its resident wildlife much more secure in the coming years.
- 2. I would also like to urge you to negotiate similar agreements with Port Graham and other corporations that own critical parcels within the spill damage zone.

Thank you for your time, and I hope my letter will prove to be very valuable to you. Good luck.

Sincerely,

stur a

4/22/97

Stuart Lipp 9273 Sperry Rd. Kirtland Hills, OH 44060





April 22, 1997

EXXON VALDEZ OIL SPILL TRUSTEE COUNCIL

Exxon Valdez Oil Spill Trustee Council 645G Street, Suite 401 Anchorage, AK 99501-3451

To Whom it may concern:

I wanted to write you today to congratulate you on concluding the deal to transfer crucial land within Kenai Fjords National Park, previously held by EBC corporation, to the National Park Service. This acquisition will make the park and its resident wildlife much more secure in the coming years.

I also wanted to urge the council to negotiate similar agreements with Port Graham and other corporations that own critical parcels within the oil spill damage zone. Restoration of the resources so horribly damaged by the *Valdez* spill has always been one of the goals of the settlement fund. Extending the park to its desired boundary, so that it remains free from development, would be an ideal way to meet this goal.


Sincerely,

weeter

Ann Sweeten 20 Oliver St. Salem, MA 01970



Sherri Bercier 702 Nevk Road Rochester MA 02770-1705



EXXON VALDEZ OIL SPILL TRUSTEE COUNCIL

April 22, 1997

Exxon Valdez Oil Spill Trustee Council 645 G Street, Suite 401 Anchorage AK 99501-3451

Dear Trustees:

I am writing to congratulate you on concluding the deal with Kenai Fjords National Park. Acquiring these parcels for Kenai Fjords will make the park and its resident wildlife much more secure in the up coming years. I would like to see the same thing done for Part Graham and others that own critical parcels within the spill damage zone.

Thank you. Service

18 April 1997.

To the Truslees !

This is to eapren my pleasure and to congormlate you do have realed an agreement to purchase 30000 acres on the Remai Fjords constitute from the Native Alaskan Village corpor whin EBC, an absolutely critical constal habitat. Transferring ownership true and for all to the Nath. Park Service helps to Complete theory fjord System in the US, a most aucusul yeroil in the whole Park Service.

Similar agreements should be negotiated with Port Graham on the sponte side of the park and other parcels owned by Native Alaskin coopositions critical within the spill damage zone.

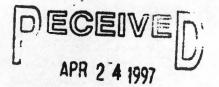
Restoration of the fresonnes, so horn bly lamaget by the Valler spill would be greatly furthered by lafending the nach to its "desired" borndary - to remain permanently fore from development. Sincerely Mend Sthmes.

Dr. Almut E. Dettmers **P**], 13488 Longwood Ave hariotte, FL 3398 4 3/ APS /991 SPI USA20 APR 2 0 1997 ESTER Valdez Vil Spill Trustee Conniel ESTER Gebreet Suite 401, Nu 99501-3451 Endrorage, AK 99501-3451.

Ավուհերկերինումիսիներիներություն

April 17, 1997

Exxon Valdez oil Spill Trustee Council 645 G Street, Suite 401 Anchorage, AK 99501-3451



EXXON ALDEZ OIL SPILL TRUSTEE COUNCIL

Dear Sir or Madam,

I am writing on behalf of the National Parks and Conservation Association in regards to the lands within the Kenai Fjords National Park.

First of all I want to commend the Council for completing the arduous task of acquiring these crucial lands in Alaska. It is very significant that this area will now belong to the National Park Service. The park and all of its resources will be much better off from now on.

Also, I want to encourage the trustees of this council to negotiate agreements such as this for other areas of the spill zone, such as Port Graham. Environmental restoration of these areas is critical and would best be expedited by the Council successfully acquiring these lands.

Please work hard and swiftly at these negotiations. We all appreciate it. Thank-you for your time.

Sincerely,

ricerele Cel

Michelle Cochran 1201 Harvey Rd. #37 College Station, Tx. 77840-3799

SAVE THE GRAY WHALE NURSERY A newborn gray whale "spy hopping" in the San Ignacio Lagoon – the last untouched whale nursery on Mexico's " Baja California coast. NRDC is fighting to stop Mitsubishi and the Mexican government from building the world's largest salt factory at the Lagoon.iQ Dear Guys, xon Under Spill 1991 Acquiring the lands on the Kenai Pords for the TRETER COVICI Natt Part Price was G treet a great more!" On behatt off our grandkids I thank you! See if you can Deals in the future!!! Sol AK Mara 99501 NATURAL RESOURCES DEFENSE COUNCIL Recycled paper 40 W. 20th Street, New York, NY 10011

internet and a second secon Second Please negotiate similar agreements as you did for Kena: Fjords with Port Graham and other corporations that own critical parcels within the spill damage zone. Jangemalk

> Lanny Don Zmolik 506 W. Baylor Ennis, TX 75119


Near Eyxen Valdiz Fruster Council,

you an the conclusion of the Kerae I jurds deak. By transferring 30,000 acres of land to the Mational Park Service, you have helped same a valued treasure for the people the well as secured a home for the wildlife in the caming years. I feel that this caunce should negotiate similar agree ments with Part Graham and other corporations that seen critical purcels within the spill damage zone.

Brutefully,

Ciana C. Sanchez

Diana (Sanchez PO BCX 271 Elsa, TX 78543



Exxon Valdez Oil Spill Trustee Council 645 G. Street, Suite 401 Anchorage, AK 99501-3451

EXXON VALDEZ OIL SPILL TRUSTEE COUNCIL

Dear Council,

As an informed and appreciative citizen, I would like to congratulate you on concluding the purchase of 30,000 acres on the Kenai Fjords coastline. Acquiring these parcels for Kenai Fjords will make the park and its resident wildlife much more secure in the coming years.

Please continue these invaluable efforts of adding land within the spill zone to the National Parks. I believe that this will the most effective way of returning the land to its most productive use. Please negotiate similar type agreements with Port Graham and other corporations.

Sincerely,

Bryon Fischer

Bryan Fischer United States Citizen

Friends K you for conclusing the land deal by acquiring the land parcels for Kenai Fjords and protecting its resident wildlife forever. Pliere negotiate similar agreements with Port braham and other corporations thatoun cr. t. cal parcels within the spill zone. Please winte me Your plans Sincerely Donald W Fortent Donald Fontenat 2230 SE Ock St neceive APR 1 0 1997 บรุง20 EXXON VALDEZ OIL SPILL TRUSTEE & OUNCIL Valdes Oil Spill Trustee (ncl. 645 G ST Suite 401 Anchorage AK Heldenhellen Hellen M.M. S. Mar 345/



APR 2 2 1997

April 16,1997

EXXON VALDEZ OIL SPILL TRUSTEE COUNCIL

Dear Sirs;

Thank you for transferring the land in Kenai Fjords National Park to the National Parks Service. With this action you have saved a part of precious Mother Earth from the ravages of modern-urban use, helped to protect some of her endangered wildlife, saved the land from being robbed or plundered of her resources, and preserved the beauty for generations of enjoyment to come. Your humanitarian actions should be applauded and known, so our Mother Earth can enjoy the rights of salvation, as mankind has always been freely allowed to partake of! Once again, thank you for caring!

> Sincerely, Lori Nichols

SUBJECT: Kenai Fjords National Park

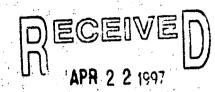
FROM: Jim Johnson 482 Forest Dr Brighton, MI 48116

TO:

1.

Exxon Valdez Oil Spill Trustee Council 645 G Street, Suite 401 Anchorage, AK 99501-3451

通行公共改造 化合金



4/16/97

EXXON VALDEZ OIL SPILL TRUSTEE COUNCIL

Dear Trustee Council Members,

This letter is sent for the following two reasons:

To congratulate trustees on concluding the purchase of the EBC properties and transferring these lands to the National Park Service. This land will undoubtedly add to the quality and security of Kenai Fjords park.

 To encourage the Trustee Council to negotiate similar deals with Port Graham and other corporations that own critical parcels within the spill damage zone. This is obviously an important and great opportunity to add to the National Park lands, thereby protecting wilderness, wildlife and ecosystems far into the future.

Thank you for consideration of this input. Sincerely,

Jim Johnson

SUBJECT:	Kenai Fjords National Park	4/16/97
FROM:	Patricia Nowosad 3351 Burbank Dr Ann Arbor, MI 48105	DECEIVED
TO:	Exxon Valdez Oil Spill Trustee Council 645 G Street, Suite 401 Anchorage, AK 99501-3451	APR 2 2 1997
÷.		EXXON VALDEZ OU SPILL

TRUSTEE COUNCIL

Dear Trustee Council Members,

This letter is sent for the following two reasons:

- 1. To congratulate trustees on concluding the purchase of the EBC properties and transferring these lands to the National Park Service. This land will undoubtedly add to the quality and security of Kenai Fjords park.
- 2. To encourage the Trustee Council to negotiate similar deals with Port Graham and other corporations that own critical parcels within the spill damage zone. This is obviously an important and great opportunity to add to the National Park lands, thereby protecting wilderness, wildlife and ecosystems far into the future.

Thank you for consideration of this input. Sincerely,

Patricia (Monosad

Patricia Nowosad

Wednesday april 16, 1999 To Whom it may Concern, Exxon Valder Trustees Commil You deserve a big Congrafulation on the parcels for Kenai Fjords. We use you to negotiate with Port Graham and other corp. that own critical parcels Sincerely Man Jo^{and} Celbert Miller 2744 Floraway Dr. norton, ohis \$4203 DECEIVED EXXON VALDEZ OIL SPILL TRUSTEE COUNCIL



EXXON VALDEZ OIL SPILL TRUSTEE COUNCIL

Imogene Huffine 5632 1/2 South Maryland Chicago, IL 60637-1424

April 15, 1997

Exxon Valdez Oil Spill Trustee Council 645 G Street, Suite 401 Anchorage, AK 99501-3451

Dear Sirs:

I congratulate you on the agreement to use money from the Exxon Valdez settlement to purchase 30,000 acres on the Kenai Fjords coastline held by EBC corporation. The transfer of this land to the National Park Service will make the park, and its resident wildlife much more secure in the coming years.

I wish now to direct your attention to the other portion of Kenai Fjords near the town of Port Graham on the opposite side of the park. This portion is currently owned by a Native Alaskan corporation and also within the spill damage zone and therefore is eligible to be bought with funds from the settlement. I urge the council to negotiate similar agreements with Port Graham and other corporations that own critical parcels within the spill damage.

Restoration of the resources so horribly damaged by the Valdez spill has always been one of the goals of the settlement fund. Extending the park to its "desired" boundary, so that it remains free from development, would be an ideal way to meet this goal.

Sincerely,

Imogene Huffine

Kimberly A. West 1342 W. Emerald, Unit 361 Mesa, Arizona 85202

April 15, 1997

Exxon Valdez Oil Spill Trustee Council 645 G Street, Suite 401 Anchorage, AK 99501-3451

eceive APR 2 2 1997

EXXON VALDEZ OIL SPILL TRUSTEE COUNCIL

To whom it may concern:

I would like to congratulate the trustees on concluding the deal of adding coastal lands to Kenai Fjords National Park. Acquiring these parcels of land will make the park and its resident wildlife much more secure in the coming years.

I urge you to negotiate similar agreements with Port Graham and other corporations that own critical parcels within the spill damage zone.

Thank you for your consideration in this matter and again, congratulations on a job well done.

Sincerely,

mberbyWe





EXXON VALDEZ OIL SPILL TRUSTEE COUNCIL

1811 Briar Ridge Drive Ann Arbor, MI 48108 April 14, 1997

Exxon Valdez Oil Spill Trustee Council 645 G Street, Suite 401 Anchorage AK 99501-3451

Dear Council Members,

It was with great interest that I read about your February agreement to purchase 30,000 acres on the Kenai Fjords coastline from one of the Native Alaskan village corporations with funds from the Exxon Valdez settlement.

I heartily applaud your efforts to acquire these parcels for the Kenai Fjords national park. This coastal habitat is critical to the successful protection of the wildlife in this area of Alaska. My husband and I have made 4 trips to Alaska in the last 8 years and have visited the Kenai Fjords national park on three of those trips. We took the full-day Kenai Fjords boat tour and enjoyed seeing the wildlife in the bay and along the fjords, especially the sea otters and bald eagles!

The article indicated that there is some coastal land on the opposite side of the park that would be advantageous to permanently protect critical wildlife habitat. That land is near the town of Port Graham and is within the spill damage zone. I urge you to negotiate similar land acquisition agreements for this parcel and other critical parcels owned by Native Alaskan village corporations within the spill damage zone.

Best regards,

Cynthia Radcliffe

216 S thather Ridge Kd Fayetter ille north baroling 28311 14 april 1997 Exson Valdez Trustee Committee 645 6 street, Suite 401 an chorage d) eceine AE APR 2 2 1997 99501 - 3451 EXXON VALDEZ OIL SPILL TRUSTEE COUNCIL Re aquisition of land within Keman Fjords I recently heard about the 30,000 acres of land on the Kenar Fjords coastline which will soon be transferred to the National Park Service after several years of negotiations the agreement has finally keen approved using money from the Exan Valdey settlement. 2 hat is fantastic - congratulations. I appreciate your persistence, perseverance and hard work. This success will secure precious wildlife and make a life long difference to our Parko Shank you.

Please don't stop there. I appeal to you to please regionate similar agreements with Port Graham and other corporations that an critical parcelo within the spill damage zone. Please cartinue your hard work as previously. yours sincerchy batherine Jameo.





Deann Lee 4020 Morningside Dr. Paris, TX 75462-8618 April 12, 1997

EXXON VALDEZ OIL SPILL TRUSTEE COUNCIL

Exxon Valdez Oil Spill Trustee Council 645 G Street, Suite 401 Anchorage, AK 99501-3451

Dear Council,

I am a history teacher and mother from Texas. I endeavor to teach my students and my son to learn from and appreciate our country's rich heritage, wildlife, and environment. However, this is becoming increasingly difficult as much of its existing wildlife and environment are affected by man. Some of this can, though, be prevented.

I am writing to congratulate you on using money from the Valdez settlement to purchase acreage on the Kenai Fjords coastline. I do, though, urge you to negotiate similar agreements with Port Graham and other corporations that own critical parcels within the spill damage zone. Not only is it important to preserve such national treasures as exist in Alaska, but it is equally important to take a stand in proving to the nation's children that we believe our heritage is important enough to seek ways to protect it even if it causes our enterprises to be more difficult.

Thank you for your consideration in this issue.

Sincerely, Alenn Lu Deann Lee Michelle Penuel 624 SE 36th Ave Ocala FL 34471-3012

= 🌢 ----- 🌜

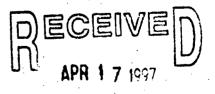
4/10/97

Dear Sirs:

I am writing to congratulate you on concluding the Exxon Valdez settlement by purchasing 30,000 acres on the Kenai Fjords coastline held by EBC. Kenai Fjords includes the <u>only</u> fjord system in the U.S., plus coastal ecosystems, icefields, and rainforests, and all the wildlife they contain. Acquiring these parcels for Kenai Fjords will make the park and its resident wildlife much more secure in the coming years.

From the tragedy of the Exxon Valdez, an opportunity has arisen to permanently protect critical habitat for the public and provide Native Corporation shareholders with financial resources for their future. I urge you to negotiate similar agreements with Port Graham and other corporations that own critical parcels within the spill damage zone. I am referring to the other portion of Kenai Fjords currently owned by a Native Alaskan corporation, near the town of Port Graham on the opposite side of the park. It is within the spill damage zone, and therefore, is also eligible to be bought with funds from the settlement. Restoration of the resources so horribly damaged by the Valdez spill has always been one of the goals of the settlement fund. Extending the park to its "desired" boundary, so that it remains free from development, would be an ideal way to meet this goal. I appreciate the time and effort you have put into this process. Great job!

Thank you, erneld Miche Michelle Penuel NPCA Member





April 9, 1997

ECEIVE D APR 1 4 1997 EXXON VALDEZ OIL SPILL

TRUSTEE COUNCIL

Exxon Valdez Trustee Council 645 G Street, Suite 401 Anchorage, AK 99501-3451

To Whom It May Concern:

Congratulations on the successful transference to the National Park Service the coastal lands of Kenai Fjords! I have been happily informed that it will greatly secure its resident wildlife for the coming years.

I implore you to negotiate agreements similar to Kenai Fjords' for Port Graham and other corporations that own critical parcels of land in the spill damage zones so that the park may be restored completely.

Sincerely,

Mary Dempsey P.O. Box 538 Cheney, WA 99004



918-197 d)eceive Exprain Valdez all APR 1 4 1997 Lismo struct alige anchorage AK EXXON VALDEZ OIL SPILI TRUSTEE COUNCIL Congratulationson \sim 6 There On charach acquiring love for 5 Kenoi Sperder. Nour P Rinobo the jow & Y magatiate with Paul Suchan votter Corpor ation for the other Ilege att mittiche Break Sono all a congras Land Lo con guorg Land Lo con land Conditionelly, creitarogras R 9950 fri a 245 usa20

d) eceive APR 1 6 1997 Epron Valdez Oil Spiel Trate Crinel EXXON VALDEZ OIL S TRUSTEE COUNCIL 645 / Street, Sente 401 andorry. ak 99501-3457 bentlener Frendener : many thanks for acquiring the parcele that have kere put f the Kenni Fint Rotand Park. Bleaventine To reptite similes agreement with Patlandan and other Corportion the own control percele sortey, too, can be gat or country plus contal ecosystem, infield and raiforest plunael the wildlep that they calaer. Ymae to k ennedel for yniswinden ad forsight, soplare contenie the great work your done. Survey, Into O. C. Fralanti 1 4610 Sume Och Boto Roya, La 20810 Cepil 7, 1987



Eric A. Wessman PHOTOGRAPHER

eceive APR 1 4 1997

April 7, 1997

EXXON VALDEZ OIL SPILL TRUSTEE COUNCIL

Exxon Valdez Oil Spill Trustee Council 645 G Street, Suite 401 Anchorage, AK 99501-3451

Dear Trustees:

I would like to thank you for your efforts on the recent acquisition of coastline for inclusion into Kenai Fjords National Park. This move will make the park and its resident wildlife much more secure in the coming years.

I would urge you to negotiate similar agreements with Port Graham and other corporations that own critical parcels within the spill damage zone.

Thank you for your consideration.

Yours truly, Eric A. Wessman

DECEIVE APR 1 4 1997 EXXON VALDEZ OIL SPILL EXON VOLDEZ OIL SPICE TRUSTEE COUNCIL TRUSTER COUNCIL To whom it may concread, THANK you, AND CONGRATULATIONS ON CONCLUDING THE AGREEMENT FOR THE TEPNSFERING OF LAND PARCELS TO THE KENAIFORDS NATIONAL PARK. THIS WILL HELP TO SECURE THE IAND AND WILDLIFE FOR GENERATIONS TO COME PULASE CONTINUE TO TRY TO NEGOTIATE SMILAR ALRILEMENTS WITH PART GRAHM AND OTHER CORPORATIONS THAT OWN CRITICAL PARCELS WITHIN THE SPILL PAMAGE ZONE THANK COU Don GRIGDS 11405 5 Toumon CHIERGO II 60655

Expon Valdege Truster Cuncil : Dear Sirs : I must congratulate you on the conclusion of the deal, Our wildlife will be safer now. It would be great if you could do the same with Brt Graham and others. Thank you again, Mrs. B. a. mates 121 We Summons St. Galesburg Ill. God Bless your efforts.



Cynthia Poett 380 Kleinschmidt Flat Road !' APR 7 1997 Ovando, Montana 59854 EXXON VALDEZ OIL SPILL TRUSTEE COUNCIL Jean Trusstees, I'm pleased with the news that you have made possible additional lands i Kenai Fjords National Bark. I hope that you will continue This important work and regotrate similar agreements with Part Graham and the other constrains within the spill damage zone you have a wonderfue oppartunity to alo something wathwhile for the whole gland Success, Cynthie S. Port

April 5, 1997

Exxon Valdez Oil Spill Trustee Council 645 G Street, Suite 401 Anchorage, Alaska 99501-3451

Daar Sirs:

Last summer I vacationed in Alaska for the first time and found it to be a wonderfully wild, serene and grandiose place. It is wonderful that you have been able to acquire some 30,000 acres on the Kenai Fjords coastline with funds from the Exxon *Valdez* settlement. If other such opportunities arise, I hope you can negotiate to acquire additional lands which will help to ensure that the land and sea in and around the fjords can be protected and allowed to florish.

Sincerely,

(Mrś.) Judith Krayk 556 Scenic Drive Santa Barbara, California 93103





April 5, 1997

Exxon Valdez Oil Spill Trustee Council 645 G Street,Suite 401 Anchorage,Alaska 99501-3451



EXXON VALDEZ OIL SPILL TRUSTEE COUNCIL

Dear Council Members;

Congratulations on acquiring the parcels of land previously owned by Native Alaskans for Kenai Fjords National Park. This acquisition will make the park and its resident wildlife much more secure in the coming years. I urge you to negotiate similar agreements with Port Graham and other corporations that own critical parcels within the spill damage zone.

Cordially, Sayle M. Apelto

Gayle M.Spelts 6697 West Hinsdale Avenue Littleton,Colorado 80123 303-933-8624 303-933-8629 FAX

april 5, 1997 Dear Council Members, congratulations on concluding the deal to purchase 30,000 acres on the Kena Fjords coastline! This coastal habitat is absolutely critical to wildlife. Transferring ownership once and for all to the National Park Service and the american people - helps complete one of the most unusual jewels in our part system. But the jot is far from finished. We now need to direct our attention to the other portion of Kenas Fjords currently ound by a Native alaskan corporation. That portion, near the town of Port Graham, on the opposite side of the park, is also within the spill damage zone, and, therefore is also eligible to be bought with funde from the settlement. Restoration of the resource so horribly damaged by the Valdey spill has always been one of the goals of the settlement find. Extending the part to its "desired" boundary, so that it remains free from development, would be an ideal way to meet this goal. David Burtis Thankyou, 103 Jasmine Lane David Burtis Calistoga, CA. 94515

8617 N. Woolsey Ave. Portland, Oregon 97204-3654

Exxon Valdez Oil Spill Trustee Council 645 G Street, Suite 401 Anchorage, Alaska 99501-3451

Dear Trustees,

April 4, 1997



EXXON VALDEZ OIL SPILL TRUSTEE COUNCIL

Thank you very much for concluding the deal to transfer land within Kenai Fjords National Park. Acquiring these parcels for Kenai Fjords will make the park and its resident wildlife much more secure in the coming years.

I urge you to negotiate similar agreements with Port Graham and other corporations that own critical parcels within the spill damage zone.

Thank you for taking time to read my concerns and kudos.

Truly, Tathen (ans Arthur Alan Smith

Descendent of the American Revolution

IRENE ROSE PENKO

ECEIVE APR 7 1997

EXXON VALDEZ OIL SPILL TRUSTEE COUNCIL

April 3, 1997

Exxon Valdez Oil Spill Trustee Council 645 G Street, Suite 401 Anchorage, AK 99501-3451

Dear Council:

Congratulations on the purchase of 30,000 acres of Kenai Fjords coastland from EBC. That was an excellent move, a very great thing you did that will continue to be important through the next century.

Now we need to purchase the other portion of Kenai Fjords on the opposite side of the park near Port Graham currently owned by another Native Alaskan corporation, in order to complete the park and preserve it from development. That portion is also within the spill zone and is eligible to be purchased with settlement funds.

Thank you.

Sincerely,

osepenteo

Irene Rose Penko



2140 Fell Street, #201 • San Francisco, California 94117 • (415) 666-0108

MARY SASS

847-674-7118

5302 W. Harvard Terrace Skokie, Illinois 60077

April 3, 1997

Exxon Valdez Oil Spill Trustee Council 645 G Street, Suite 401 Anchorage, AK 99501-3451 APR 8 1997

EXXON VALDEZ OIL SPILL

TRUSTEE COUNCIL

Dear Council Members:

As a member of the National Park Activist's Network and a concerned citizen, I want to congratulate you on your recent agreement to purchase 30,000 acres on the Kenai Fjords coastline for the National Park Service. Acquiring these parcels of land will make the Kenai Fjords National Park and its resident wildlife much more secure in the coming years.

This coastal habitat is the only fjord system in the United States, plus coastal ecosystems, icefields, and rainforests, and all the wildlife they contain.

From the tragedy of the Exxon Valdez, we have a great opportunity to permanently protect this critical habitat for the public and provide Native corporation shareholders with financial resources for their future.

We urge you now to continue this great work by negotiating similar agreements with Port Graham and other corporations that own critical parcels within the spill damage zone. The job is far from finished. Act now!

Sincerely yours,

Mary Sass



Clark & Paula Walker SAAN PLEASE RESPOND BY 115 Laramie NO REPLY NECESSARY Victoria. Texas 77904 (512) 578-3171 GLOBAL SUSTAINABILITY EXAM VOLDEZ ON GPILL TAUSTER COUNCIL DATE: 4/3/97. 645 "6" GTNEET, GTE, 401 SUBJECT: KENAL FJORDS NOTIONOL ANCHONAGES, AK 99501-3451 - ALAGKA Ponie CONFRATULATIONIS FOR SETTLING ON THE PORCHASE OF 30,000 MESSAGE ACRUSS OF COBSTOL LANOS IN THIS PARK AS PART OF THUT IS XXON FOLD VALDEZ DIL 'PILL SETTLEMENT, 1 UNDESYOU TO NEGOTIONS GIMILAN Abristom on TS WITH RONT GRAHAM AND DIHONS THAT DWN CNITICAL PAR CELS W/IN THE GPIN DAMANE ZONE, SIGNED: Chull EPLY ECEIVE APR 7 1097 EXXON VALDEZ ONTEPILL SIGNED: TRUSTEE COUNCIL

Congrats on the land within Kenai Fjoids hering Transferred to N. Park Serv. I unge you to contenie the good wash by negatesting similes agreements with Past Gralam and other casps that own cartical parcels with the spill damage zone. Congratulations again

Barbara C. Fischer HCR 62 Box 337 Calico Rock, AR 72519

DEM Council MEMBER FIRST JUILH TO CONFERENTIAT THE COUNCILFHIGH THE JOB DA TO SWOWNE THE PUNCHASE OF EBC. ACKEAGE FOR THE KENAL FOUNDS NAT 6- 02 PARK. IAM ALSO ENCOURAGING THE COUNCIL TO NEGOTIATER Exxon Valdez SIMILAN AGREEMENT WITH THE Oil Spill Trustee POIT GRAHAM ANEN OWNERS Council BY NATIVE ALASHA CORPURATION. THESE LANDS 645 G street ANE ALSO CRITICAL TO TITE Suite 401 KENM FJUIND PANK. THANK YOU FOR YOUR AME. Anchorage, AK 99501-3451 Sincenery RoleAberghan

Dear Courcil Menters, Congratulations On the Trustees Concluding the Keigi Fronds Neal As I Belive It Will Make the Park And The Resident Wildlicke Much Marc Secure To the Comping Years Try to Negotiate Similar Agreements with Aut Gahan And Other Corporations that Com Critical Parcels Walthin the Spill Rungge Bilone

that las



John P. Barker 6801 Nieman Rd. # 112 Shawnee Msn, KS 66203-3803

			^I D
	TAPR	2 1997	U

Congratulate the trustees on Concluding this deal. Acquiring these parcels for Kenai Fjords Will make the park and its resident wildlife much more secure in the coming years. Urge the council to negotiate Similar agreements with Port Graham and other Corporations that own critical parels Within the spill damage zone.

Please Keep helping the animals of the wild. you will be blessed with many wonderful things,

APR # 1997

EXXON VALDEZ OIL SPILL TRUSTEE COUNCIL

Sincerely, Wanda Girardin 485 Ramey RD RECEIVER GA 30753

Thank-you (, 0)

Dear Trustees Congratulations on the concluding the deal to buy some of the Kenai tjords. Its such a beautiful area, I wish it was all safe from development Please try + make similiar arangments to buy the area by Port Graham, to keep that area safe for all future alaskans & the rest of us in the Lower 48 + rest of the world! I was born + raised in AK, + having traveled extensivly around the world-I see pew places as beautiful & still virgin. Let's keep it that way !!! (Just wish we could get rid of young Stevens f Murkouskill)

Thanks Deudre Holzweiler



Congratulate the trustees on Concluding this deal. Acquiring these parcels for Kenai Fords Will make the park and its resident wildlife much more secure in the coming years, Urbe the council to negotiate Similar agreements with Port Graham and other Corporations that own critical parcels Within the spill damage Zone.

Thank-you (, 0)

Please Keep helping the animals of the wild. you will be blessed with many wonderful things,

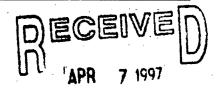
Sincerely, Wanda Girardin 485 Ramey RD RECEIVER GA 30753

EXXON VALDEZ OIL SPILL TRUSTEE COUNCIL

APR # 1997

JONATHAN GOODNOUGH

107 Willow Terrace Hoboken NJ 07030



EXXON VALDEZ OIL SPILL TRUSTEE COUNCIL

April 1, 1997

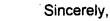
Exxon Valdez Oil Spill Trustee Council 645 G St, Ste. 401 Anchorage AK 99501-3451

Dear Trustees:

I am writing both to congratulate you for concluding the deal to purchase the 30,000 acres on the Kenai Fjords coastline and to urge you to negotiate similar agreements with the Native Alaskan corporation that owns the land near the town of Port Graham. The February agreement is crucial in making the park and its wildlife secure, and I hope that you will continue to work towards securing agreements with Port Graham and any other corporations that own parcels within the spill damage zone that can be bought with funds from the settlement.

「「「」」

121



onathe South

Jonathan Goodnough

JONATHAN GOODNOUGH

107 Willow Terrace Hoboken NJ 07030

April 1, 1997

Exxon Valdez Oil Spill Trustee Council 645 G St, Ste. 401 Anchorage AK 99501-3451

Dear Trustees:

I am writing both to congratulate you for concluding the deal to purchase the 30,000 acres on the Kenai Fjords coastline and to urge you to negotiate similar agreements with the Native Alaskan corporation that owns the land near the town of Port Graham. The February agreement is crucial in making the park and its wildlife secure, and I hope that you will continue to work towards securing agreements with Port Graham and any other corporations that own parcels within the spill damage zone that can be bought with funds from the settlement.

eceive

EXXON VALDEZ OIL SPILL

TRUSTEE COUNCIL

7 1997

Sincerely,

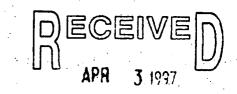
on the Jourth

Jonathan Goodnough

5350 West Bar S Street Tucson, AZ 85713-4401

April 1, 1996

Exxon Valdez Oil Spill Trustee Council 645 G Street, Suite 401 Anchorage, AK 99501-3451



Dear Trustees,

EXXON VALDEZ OIL SPILL TRUSTEE COUNCIL

Please accept my congratulations on your recently completed agreement with EBC to purchase 30,000 acres for addition to the Kenai Fjords National Park! As an enjoyer and supporter of parks everywhere, I thank you from the bottom of my heart.

I encourage you - ever urge you - to continue to negotiate similar agreements with such other corporations which have land parcels within the *Valdez* spill damage zone critical to the health of Kenai National Park including Port Graham.


Sincerely,

Charles R. DeLand

5350 West Bar S Street Tucson, AZ 85713-4401

April 1, 1996

Exxon Valdez Oil Spill Trustee Council 645 G Street, Suite 401 Anchorage, AK 99501-3451



Dear Trustees,

EXXON VALDEZ OIL SPILL TRUSTEE COUNCIL

Please accept my congratulations on your recently completed agreement with EBC to purchase 30,000 acres for addition to the Kenai Fjords National Park! As an enjoyer and supporter of parks everywhere, I thank you from the bottom of my heart.

I encourage you - ever urge you - to continue to negotiate similar agreements with such other corporations which have land parcels within the *Valdez* spill damage zone critical to the health of Kenai National Park including Port Graham.

Sincerely,

Charles R. DeLand



1918 BARRINGTON CIRCLE ROCKIEDGE, FL, 32955 31 MARCH 1997

EXXON VALDEZ OIL SPILL EXXOTRUSTEE COUNCHIL SPILL TRUSTEE COUNCIL 645 G STREET, SWITE 401 ANCHORAGE, ALASKA 99501-3451

DEAR SIRS:

SINCERE THANKS ON YOUR CON-CLUSION OF THE KENAI FJORDS LANDS ACQUESTTION! THES WELLENSARE WELDNIFE IN THE AREA ARE MUCHMORE SECURE IN YEARS TO COME!

AS VISIORSTO, AND ADMIRERSOF, VITE WOUDERFUL STATE OF ALASKA, WE

NOW URGE YOU TO CONTENNE YOUR EFFORTS. PLEASE NEGOTENTE STHILAR AGREEMENTS WITH PORT GRAHAM AND OTHER CORPORATIONS OWNING CRITTCAL PARCELS WITHEN THE SPILL WAMAGE 20NE!

ONCE AGAIN, THANKS & HEARTFELT CONORATUNATIONS!

STUCERCLY. Terria and Rits

3/31/97 To the EXXON VALDE Z TRUSTEE COUNCIL, I have visited & was awed by the Kenae Forde and congratulate you on concluding the land deal which will make this park and its resident wild life more secure in the fature.

I urge you to negotiate similar deals with Port Graham and other corporations that control other critical parcels within the spill damage gone, Neep up this difficult work and you will be blessed by coming generations. Incerely, Quine & Rafferty



Ms: Anne L. Rafferty 42 East St. Topsfield, MA 01983

5/31/97 To the Eyyon Valdey alspill Trustee Council: Thank you so much for working to transfer lands within the Renae Fjords National Park to the National Dark Service. I salute your vision in protecting what can never be replaced. I hope now that you will continue to work for the future of the Park by concluding deals with the Native Alaskan group that still owns a portion of the Kenai Fjords near Port Sicham, Extending the parts to it's desired boundary would be an ideal way to effect restoration of all the damaged lands. I did not 'realize there are rain forests in alasha Intil I watched a program on TV 'last night. I feel it is of primary importance to add to, and protect all our National Parks. They are truly sewels that can never be N replaced. It is also wonderful to provide I Care! Native Corporation shareholders with financial resources for their future. Please peep up the good work. Patrice Newhall J 35 Wood Rd 3peep up the good work. Sincerely DECEIVED 35 Wood Rd APR 7 1997 Barrington NH 03825 XON VALDEZ OIL SPILL TRUSTEE COUNCIL 6005

3-31-97 Dear Sirs: Thank you for helping to conclude The agreement to franker 30,000 acres on the Keni, Fjords coastine to the Natl. Parke Service. Please negotiate similar agreements with Port Graham & other corporations That own Critical parcels within the spill damage gone. We need to protest ous weldlife habitats I provide Native Corporation Scareholdera with dinancial resources for Their future. Marian & Ming Sine Marian & Ming Sine Mr. Y. M. Siu Angeles, CA 90026-2007 4 1997 ALDEZ OIL SPILL APR EXXON TRUSTEE COUNCIL 645 G Street, Ste 401 ANCHORAGE AK 99501-3451 Ավովվորիկվերուովիսկելերիկվորիկ

March 31, 1997

Exxon Valdez Oil Spill Trustee Council 645 G Street, Suite 401 Anchorage, AK 99501-3451

Congratulation on concluding the deal to purchase 30,000 acres on the Kenai Fjords coastline. Acquiring these parcels for Kenai Fjords will make the National Park Service and its resident wildlife much more secure in the coming years.

ð 2 17 ja - 1

I also urge you to negotiate similar agreements with Port Graham and other corporations that own critical parcels within the spill damage zone. Port Graham is within the spill damage zone and is eligible to be bought with funds from the settlement.

Sincerely,

ristinganson

Christine Simpson 883 ½ Fulton Street San Francisco, CA 94117



ECEIVE 7 1997 APR

EXXON VALDEZ OIL SPILL TRUSTEE COUNCIL

March 31, 1997

Exxon Valdez Oil Spill Trustee Council 645 G Street, Suite 401 Anchorage, AK 99501-3451

Dear Council Members:

Congratulations on your successful purchase of 30,000 acres from the EBC village corporation for transfer into the Kenai Fjords National Park.

I greatly appreciate this purchase because it will add critically important lands to this magnificent park.

Please pursue one or more similar purchases on the opposite side of the park in the Port Graham area. There are critical lands in the spill damage zone that also should be added to the park.

Thank you very much for your consideration.

Sincerely,

Richard Spotts

Route 1, Box 66BB Ashland, WI 54806

DECEIVE APR 7 1997

March 31, 1997

Exxon Valdez Oil Spill Trustee Council 645 G Street Suite 401 Anchorage, AK 99501-3451

RE: Kenai Fjords National Park



The decision to purchase the 30,000 acres on the Kenai Fjords coastline and turn it over to the National Park Service will help the entire nation. I do recommend that the same steps be taken toward Port Graham. We need to protect the land while we can.

Sincerely.

Melessa Statlegs

Melissa Stallings 735 Maury St. Memphis, TN 38107



March 31, 1997



EXXON VALDEZ OIL SPILL TRUSTEE COUNCIL

Exxon Valdez Oil Spill Trustee Council 645 G Street, Suite 401 Anchorage, AK 99501-3451

Dear Council Members:

Congratulations on your success in purchasing 30,000 acres within Kenai Fjords National Park from the Native Alaskan EBC Village Corporation for transfer to the National Park Service. This necessary transfer will substantially improve the protection of park wildlife and other resources for the future.

Please work for the successful negotiation of similar agreements with Port Graham and other native corporations elsewhere in Kenai Fjords within the spill-damaged zone.

Extending the park to its desired boundary would be an ideal way to compensate for the horrible resource damage caused by the Exxon Valdez spill.

Thank you very much for considering my input.

Sincerely, here Vinger June Ringer

129 East Fairview Ave., Apt. 2 Glendale, CA 91207

BOENVE APR 7 1007 F & Mrs. James L. Denison 6931 E. 11th St. Long Beach CAC90815 Teachon VALUEZ OUL SPI ESDA TRUSTEE COUNCIL USA20 Exxon Valdez QilSpill Trustee Couvert 645 Gistreet Suite 401 or the Earth RH LIVING pon! Anchoroge Ak 915 01-3451 d.g.h.h.fl.m.nlligthededalahandhalhd March 30, 1997 Dear Council Members: Congratulations on concluding the deal on transfer of crucial land within Kenai Froids Natil Part to the National Part Service Acquiring Natil Part to the National Part Service Acquiring These parcels for tenai Fronds will make the These parcels for tenai Fronds will make the Park and its resident wild life neuch more seeme The future is similar agreements with post Graham and other corporations that our critical parcels within the spill damage zone, Sincèrely, M+MASJ. LDer ison thank you .

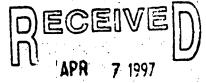
Cog Railway 1870s You will find something more in woods than in books. Trees and stones will teach you that which you can never learn from masters. PM 3 29 97 Saint Bernard of Clairvaux (from "Epistle 106") French Theologian (1091-1153) 29. MAR Thank you for acquiring 30,0633 Exxon Valdez Oil Spill Trustee Council acres on the Kenai Fjords coastline to protect wildlife habitat from development 645 G Sheet, Suite 401 pressures and concommitant loss of valuable biodiversity. Anchorage, AK Please Continue this work with other parcels of land. 99501-3451 Ms. Deana M. Crumbling 930 Washington Pl Wayne PA 19087-5872

10 PANORAMICULAY Berkeley CA94704 March '29, 1997

Dear Exxon Veldez Thustres: Congristulations on acquiring Cruciallandparcels within Kenki Fjords National Park. bood won R Now negotistsoimilian agruments with Pont (nahom ind other componition) ounting critical parcels within the spill damage Zool E Constraint Economoli

Elonomou 10PANonamic WAY Berhalley CA94704 Exxool Weldezon Spill mustze Council EXXON VALDEZ OIL SPI TRUSTEE COUNCIL 6456 Street Suite 401 APR 4 1997 ECEIV Anchorage AK 99501-3451 ReddondalationallathatalationRedfiel 33501/2451





3/29/97

EXXON VALDEZ OIL SPILL TRUSTEE COUNCIL 645 G STREET, SUITE 401 ANCHORAGE, AK 99501-3451

GENTLEMEN:

EXXON VALDEZ OIL SPILL TRUSTEE COUNCIL

I WOULD LIKE TO PERSONALLY THANK YOU FOR YOUR EFFORTS IN OBTAINING THE 30,000 ACRES WITHIN THE KENAI FJORDS NATIONAL PARK FROM THE EBC. THE TRANSFER OF THIS LAND OWNERSHIP TO THE NATIONAL PARK SERVICE IS A GREAT STEP TOWARD THE PRESERVATION OF OUR WILDLIFE IN THIS AREA. THANK YOU ALL!

EVEN THOUGH I HAVE NEVER BEEN TO ALASKA, AND I KNOW LITTLE ABOUT ALASKAN AFFAIRS, I DO BELIEVE IN DOING ALL WE CAN--EVERYWHERE--TO PROTECT OUR NATURAL ENVIRONMENTS AND WILDLIFE

PLEASE CONTINUE EFFORTS IN NEGOTIATING SIMILAR AGREEMENTS (LIKE THE TRANSFER OF LAND OWNERSHIP DESCRIBED ABOVE) TO OBTAIN THE PORTION OF KENAI FJORDS NEAR THE TOWN OF PORT GRAHAM AND OTHER AREAS WHERE CORPORATIONS OWN PARCELS. WITHIN THE SPILL DAMAGE ZONE.

SINCERELY,

m. Zuns

M. QUINN DRYDEN, MI

P.S. I DO HOPE TO VISIT THIS GRAND AREA SOMEDAY! HAVE A NICE DAY.



Cara Kooiman 170-D University Village Ames, IA 50010 arrielle@iastate.edu

ECEIVE 3 1997

EXXON VALDEZ OIL SPILL TRUSTEE COUNCIL

March 29, 1997

Exxon Valdez Oil Spill Trustee Council 645 G Street, Suite 401 Anchorage, AK 99501-3451

Dear Mr. or Miss-

I am writing to voice my congratulations on concluding a deal that has brought 30,000 acres on the Kenai Fjords coastline to the National Park System! Acquiring this land will make the Park and its resident wildlife much more secure in the years to come.

I would also like to urge you to make similar agreements with Port Graham and other Native Alaskan Corporations that own critical parcels of land within the spill damage zone.

Thank you very much.

Sincerely, voima ana

Cara Kooiman



3449 Bluffview Drive St. Charles, MO 63303 29 March 1997

Exxon Valdez Oil Spill Trustee Council 645 G Street, Suite 401 Anchorage, AK 99501-3451

Dear Council Members:

Kenai Fjords National Park is unquestionably a jewel in the American landscape. We know of its uniqueness and beauty first hand. We visited the Fjords for the first time five years ago and we are returning for more in a few months.

The recent agreement with the Native Alaska village corporation, EBC, to purchase coastal lands within the Park boundaries was an important undertaking. We commend the Council for pursuing this course of action. This brings Kenai Fjords National Park one step closer to being free of in-holdings.

We urge the Council to continue this process by actively pursuing negotiations with the Native Alaska corporation near Port Graham as well as other corporations to acquire additional inholdings within the Exxon Valdez oil spill damage zone. The Alaska coastline may never fully recover from the oil spill, but actions like this will help insure the security of Kenai Fjords National Park.

Sincerely,

1. Alleman

Robert C. Thomson

Durker Themen

Diana J. Thomson

Sarah M. Stahelin 3040 Middle Road Highland, MI 48357

ECE

March 28, 1997

EXXON VALDEZ OIL SPILL TRUSTEE COUNCIL

Exxon Valdez Oil Spill Trustee Council 645 G Street, Suite 401 Anchorage, AK 99501-3451

Dear Trustees:

I am writing to congratulate you on your purchase of the Kenai Fjords coastline from the EBC. The future security this purchase gives the park and its wildlife is priceless. Now, to further secure the protection of these valuable lands in the future I urge you to negotiate similar agreements with Port Graham and other corporations that own critical lands within the spill damage zone.

Sincerely,

Sarah M. Stahelin





ECEIVE 1 1007

3/27/97 Congrats on the Kenai Fynds 3127/97 agreement concluded in Fobrinary / Thank you to seeming wildland & life ter postenty Allase continue your carnest May + try to negotiate similar agreements w/ port Graham + other corporations which own vital parcels whin the spill damage zone Jesses Greenman 586 62nd St. Oakland, CA 94609

March 27,1997 Dear Bersons; A nich to congratulate you for acquiing parcels of land within Zenai I jards national Dark . This is great news for the environment. My only hope now is that you continue to reputiate similar agreements with other corporations such as Bort Greham - efpanding the park so it remains free from developement. Again A say thank you, and good lask in your future ventures. Fegeetfully, Teobut D. Giacomo D)ECEIVE APR 2 1997 EXXON VALDEZ OIL SPILL TRUSTEE COUNCIL



EXXON VALUEZ OIL SPILL TRUSTEE COUNCIL

March 27, 1997

ECEIV

Dear Exxon Valdez Trustee Council :

I am writing to thank you for concluding the deal for acquiring additional lands for Kenai Fjords National Park. This is a significant step for the preservation of our natural treasures for generations to come. It is wonderful to know that Kenai Fjords, which includes the only fjord system in the United States, is expanding its borders as a National Park. I hope to someday visit the park that has such a pristine reputation of coastal ecosystems, icefields, and rainforests.

I would like to encourage you in negotiating a similar agreement for acquiring the other portion of the fjords, near Port Graham. Since it is within the spill damage zone, making these parcels an addition to Kenai Fjords National Park would be an ideal way to use more of the settlement fund. It is of concern to me that resource and wildlife restoration, from the Exxon spill, is the only priority for these settlement funds. Again thank you and keep up the great work!

Sincerely,

Heather Hohenstein

Heather Hohenstein NPCA member

H. Hohenstein 917 16th St. S. Moorhead, MN 56560


THUSIES GUUNCIL 011 3712 March 27, 1997 idd'i Effon Valdey Oil Spiell Trustee Council 645 G Street Suite 401 averlage, AK 99501-3451 Dear Council: I want you to know what a great got you have done in purchasing the parcels of land for Kenai Fjords. This is a great first step things we ferally Hope you will endeavor to regiliale lookeng u similar a freements with Port Gradian and any the corporation is person that are critical parcels inithin the damage zone. ajain a great gaing i post iten, am boking forward to their. Serverely, Denity E. O Connell Ms: Dorothy E O. Connell PO Box 217 Fairplay, CO 80440 d) eceivei APR 1 1997 EXXON VALDEZ OIL SPILL TRUSTEE COUNCIL

3/27/97 1.170 Hentlemen : I congratulate you on the concluding of the transfer of land within Kenai I joid back to the Mational Park Service. I unge you now to negotiate similar agreements with Port Grahom and other carporations that own critical parale withen the spill damage zone. Very Truly yours 12 C. Xirution 13-24-8 Th an No. St. Cloud, Then 56303) nich 347 J

The second s

3/27/97 Dear Sins: I want to thank you for working to acquire 30,000 acres on the keiner Fords coastline. This ensures the protection of this area. This is certainly The best use of the Exxon Valdez settlement money, I strongly unge you to negotiate similar deals with other tribal corporations in the spill zoue. Thanks again for your to sight. A. Jones Station Stephen A Jones 9405 Highlander Blyd Walkersville, MD 21793 DECEIVE APR 1 1007 EXXON VALDEZ OIL SPILL TRUSTEE COUNCIL-

March 27, 1997



Exxon Valdez Oil Spill Trustee Council 645 G Street, Suite 401 Anchorage, AK 99501-3451 EXXON VALDEZ OIL SPILL TRUSTEE COUNCIL

Dear Trustees,

I am writing to you to thank for your recent agreement with EBC which resulted in the purchase of land for the Kenai Fjords National Park. This is exactly the type of arrangement that you should be doing and I appreciate the effort you have made to get it completed.

While this was a great agreement, there is more that needs to be done. Other lands are vulnerable near the park. Agreements are needed with Port Graham and corporations nearby to secure these lands as well.

Please do what you can to protect Kenai Fjords National Park by purchasing additional lands near the park.

Thank you for your help with this matter.

Sincerely,

Dit P. Cl

Robert Cherry 301 Perkins St. Boone, NC 28607 (704) 265-2827 Exxon Valdez Oil Spill Trustee Council 645 G. Street, Suite 401 Anchorage, AK 99501-3451

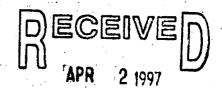
Mark J. Burwinkel 4686 Hamilton Ave. #1 Cincinnati, Oh 45223 March 27, 1997

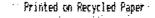
Dear Sirs,

I congratulate all of you on concluding this deal. Acquiring these parcels for Kenai Fjords will make the park and its resident wildlife much more secure in the coming years.

I urge you to negotiate similar agreements with Port Graham and other corporations that own critical parcels within the spill damaged zone.

Sincere





113 Pinecrest Rd. Durham, NC 27705

3/26/97

APR 1 1997 EXXON VALDEZ OIL SPILL TRUSTEE COUNCIL

Exxon Valdez Oil Spill Trustee Council 645 G St., Suite 401 Anchorage, AK 99501-3451

Dear Sir:

I recently read with interest that Exxon Valdez mitigation funds have been used to purchase some Native lands within Kenai Fjords Nat'l. Park to transfer to the Park. I think this is a fine accomplishment, and I urge you to continue in this vein, specifically by acquiring land from other corporations which own property within the spill zone.

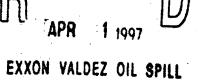
Thank you for your attention.

Sincerely yours,

Wed Denny O'Neal

March 26, 1997

Exxon Valdez Oil Spill Trustee Council 645 G Street, Suite 401 Anchorage, AK 99501-3451



TRUSTEE COUNCIL

ECEIVE

10 Aspen Creek Lane

714.855.0416

SID LINDMARK, AICP

Aliso Viejo, California 92653-7401

Dear Sir:

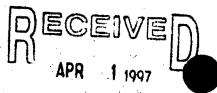
The use of Valdez settlement funds to purchase EBC coastal habitat for the Kenai Fjords National Park is wonderful news; and an appropriate and crucial step in assuring appropriate future protection for the park's resources.

Please continue your good work, and execute similar agreements for the available Port Graham lands on the western edges of the park.

Sincerely,

Sid Lindmark





2835 Larkin Street San Francisco, CA 94109-1128 26 March 1997

Exxon Valdez Oil Spill Trustee Council 645 G Street - Suite 401 Anchorage, AK 99501-3451

Dear Council Members;

We want to personally give you our heartfelt thanks for your efforts that recently concluded a deal with EBC Native Alaskan Village Corporation for the purchase of 30,000 acres on the Kenai Fjords coastline as a critical addition to the national park. We are sure that you will agree that Kenai Fjords National Park is one of the most unusual jewels in our national park system and you have made it even better.

We encourage you to continue your efforts to negotiate similar agreements with other Native corporations....and specifically the Alaska Native Corporation near the town of Port Graham that owns critical parcels within the spill damage zone. Your work will provide for the protection of vital habitat as well as provide Native corporation shareholders with financial resources for their future.

Sincerely,

Thomas L. Branch

a. Branch

Pamela A. Branch



0 4 Craig Labby Ling Land 111 Hedy Ln. A Davis, CA 95510-4816 26 MAR 2 1997 Valdez 791/1 1(45 645 G St. suite 401 Anchorage, AK 99501-3451 Save 0 y my breeding 3.25.87 Good work on aquiring more land for Kenai fords N.P. If you keep expand toward its desired boundry, we will be more likely to visit your wild, state on vacation. So use that Valdez \$ to buy off the Natives' Colporation near Port, Graham & grow across the water! 4

39 Madison live Hed Bernh, MJ 01101 March 25, 1997

Exon Valley Oil Spill Juste Since

6 45 6 Statet, Sunte 401. Auchorage, Alasha 99501-3451 then born Madam. It has come to my attention that with the sprementfits Matine albedea Munina, some crucial land within Kenai työrde Mational Pork will soon be transferred to the Mational back Service Assould like to take this opportunity to compostertate the trustees for concluding this deal acquire opportunity to compostertate the trustees for concluding this deal acquire these percess for the park will make the park and its visident wildly. much more secure for fature years. It this time Dash the council to pusse other lands within the Valdy" spill damage zone that are eligite to be bught with fund from the Exon settlement . Asigncilly, I'm referring to land near the Dan glort Graham, on the opposite side the pack. Irealize that the restantion of the resources so homeby damaged light "Valley" will bardlung feen one fitte goals of the settlement find lincbasing more available land to extend the part boundaries mould help altain Unce again congratulations on your land acquisition work their far and thank you for your considuation. Sincerely DECEIVED Mark S. Reamen

March 25, 1994 Exxon Valdez Oil Spill Trustee Council 645 G St., Suite 401 anchorage, Alaska 99501 Dear Sirs! Congratulations on acquising land for Kenai Fjords National Park. By transferring ownership to The National Park Service, you have protected a park that includes the only fjord system in The U.S. Kenai Fjords and its wildlife will benefit from your decisions, Thank you for thinking in terms of the public good I hope that you will make Similar agreements with Post Graham and other cosporations that own land within the spill damage zone DECEIVER Sincerely M. Ruth niswander APR 1997 622 Barbera EXXON VALDEZ OIL SPILL Javis, Ca. 95616 TRUSTEE COUNCIL

3/25/97 Eppon Valdy Trustee Crincil Congradulation on concluding the beat: acquining these parcels for Kenai Fjords will make the park and its resident wildlife much more secure in the coning years with ort Graham and other corporations that over critical parcel within the spill damage zone. Thank your V. E laine Mith NUTT DECEIVE 8379 Adams Road Dayton, OH 45424 EXXON VALDEZ OIL SPILL TRUSTEE COUNCIL

MICHAEL T. VINCIQUERRA

March 25th, 1997

Exxon Valdez Oil Spill Trustee Council 645 G Street, Suite 401 Anchorage, AK 99501-3451

To Whom It May Concern:

I am writing this letter to applaud your efforts in acquiring the Kenai Fjords coastline land for the National Park Service. That type of effort seems to be exactly what the funds from the Exxon settlement were meant for. It is wonderful that at least something positive can come from that not so distant tragedy.

I ask that you don't stop with that one acquisition. I have not had the resources to visit Alaska to this point in my life but deeply look forward to seeing what may be the only unspoiled wilderness left in the United States. Please allow that dream to come true for me and thousands, maybe millions of other individuals by acquiring other lands in the Kenai Fjords area. Speifically, I understand land in the Port Graham area is also eligible to be purchased with funds from the Valdez settlement. Please take the necessary action to protect the wonderful lands I have yet to see. Thank you for your consideration.

Sincerely,

inadum

Michael T. Vinciquerra Duke University Fuqua School of Business Class of 1998

ECEIV MAR 3 1 1997

Dear Exxon Vadez Trustee Council,

3/25/97

Laurels to you! Congratulations on your conclusion of the purchase of 30,000 acres on the Kenai Fjords coastline! It seems that this transfer of land to the National Park Service will make its future more certain.

I urge you to continue your efforts through negotiations with Port Graham and other Native Alaskan Corporations that own important habitat within the spill damage zone. Extending the park would be an excellent way to aid restoration of the resources mangled by the Exxon Valdez catastrophe.

Good luck with your negotiations! Sincerely,

Melissa Kuzbralo

Melissa Kurzhals 4820 Thunderbird Circle #115 Boulder, Colorado 80303



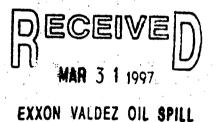


Scott McElhone 9 Macclesfield Dr. Medford NJ, 08055 March 25th, 1997

To the trustees of the Exxon Valdez Council :

I am writing to you in order to thank you for concluding the deal that will purchase land on the Kenai Fjords coastline held by the EBC. Obtaining these parcels will make the park and its resident wildlife much more secure in the coming years. I also urge you to negotiate similar agreements with Port Graham and other corporations that own critical parcels within the spill damage zone. Thank you for taking the time to read my letter.

A grateful citizen, Scott McElhone



TRUSTEE COUNCIL



JOYCE FRANCESCHINA 52-56 66TH STREET MASPETH, NY 11378

EXXON VALDEZ OIL SPILL TRUSTEE COUNCIL

March 25, 1997

Exxon Valdez Oil Spill Trustee Council 645 G Street, Suite 401 Anchorage, AK 99501-3451

Re: Kenzi Fjords National Park

To Whom It May Concern:

Congratulations on acquiring crucial land within Kenai Fjords National Park for the National Park Service.

My husband and I visit National Parks when on vacation and in the near future will take a trip to Alaska (1998) and hope to see much of the wildlife in this great habitat.

As a member of the National Parks and Conservation Association, I urge the council to negotiate similar agreements with Port Graham and other corporations that own critical parcels within the spill damage zone.

Thank you for what you have done and for all future endeavors to save this nature's paradise.

Sincerely,

Jayce Franceschim

cc: Mr. Andy Schultheiss National Parks and Conservation Association



NORTHWEST EYE PHYSICIANS, INC.

Appointments 942-5571 943-4413 EYE PHYSICIANS AND SURGEONS 5600 N. Portland Oklahoma City, Oklahoma 73112

Fax and Bookkeeping 942-0115

David B. Brinker, M.D. Johnny H. Jones, Jr., M.D. Stanton L. Witter, M.D.

Exxon Valdez Oil Spill Trustee Council 645 G Street, Suite 401 Anchorage, Ak 99501-3451


3/25/97


Dear Sirs,

Thankyou for your efforts on extending the Kenai Fjords National Park! I urge you to work for similar aquisitions from Port Graham and the other invloved corporations.

Sincerely yours,

rule





EXXON VALDEZ OIL SPILL

TRUSTEE COUNCIL

March 25, 1997

Charlene Blair 5233 N. Richmond Ave. Kansas City, MO 64119

Exxon Valdez Oil Spill Trustee Council 645 G Street, Suite 401 Anchorage, AK 99501-3451

Gentlemen:

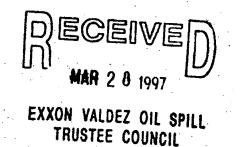
I want to congratulate you on concluding this deal. Acquiring these parcels for Kenai Fjords will make the park and its resident wildlife much more secure in the coming years.

I urge you to negotiate similar agreements with Port Graham and other corporations that own critical parcels within the spill damage zone.

Sincerely,

Charlene Bloin,

Charlene Blair





BILL & MAMIE WETHINGTON 2893 Patti Lane, High Ridge, MO 63049

As a nature lover and a Birder, I was real happy and proved of the Epson Valdez Trustee Council The purchase of 30,000 acres on the Kenai 7 jords Coastline was scally great 1 Hope you have started to negotiste similar agreements with Port Graham. Keep up the great work! Looking forward to seeing future up date on your work


Thanks Again,

Mamie Wettington

3-24-17

mar 24,97 Dean Some Valdy Frustice Council, Thanks you for acquiring the Kenai Zjords to be protected by the matimal Ports Service and the native alaska village corporation. Please extend the parts to include the town of Port Graham and all she lands in the oil spill domage zone. Please have sere national Ports protect the habitat for the public for years to come with see lutp of the native corporation. Ichaile you Dois 2. Bowensch 101 hedge forks Ed. Coread, mass 01742

Doris Bouwensch Ledge Rock Rd Concord, MA 01742



2380 Oakridge Drive St. Paul, MN 55119 March 24, 1997

EXXON VALDEZ OIL SPILL TRUSTEE COUNCIL

Exxon Valdez Oil Spill Trustee Council 645 G Street, Suite 401 Anchorage, AK 99501-3451

Dear Sirs:

We are writing to congratulate you and to ask for more additional action on behalf of the natural resources of Alaska.

We congratulate and thank you for your recent actions to use money from the Exxon Valdez settlement to purchase Native Alaskan lands on Kodiak Island and within the boundaries of Kenai Fjords National Park. These acquisitions are two of the finest actions on behalf of our national environment in recent years. They help to insure the continued security of the wildlife and spectacular landscapes of Kodiak Island and Kenai Fjords. In addition, your actions benefit the economic situation of Native Alaskans in a sustainable, "environmentally friendly" manner.

We ask you to build upon these successes by concluding similar arrangements to protect the Karluk River area on Kodiak Island and the "Port Graham Lands" along the coastline of Kenai Fjords. Completing the protection of the Kodiak National Wildlife Refuge and Kenai Fjords National Park are worthy goals that can be achieved through the actions of the Trustee Council. We urge you to act soon.

Please keep us informed as to further progress.

Sincerely,

Mark and Joan Strobel Mark and Joan Strobel





기티 APR 1 1997

March 24, 1997

Exxon Valdez Oil Spill Trustee Council 645 G Street, Suite 401 Anchorage, AK 99501-3451

Re: Kenai Fjords National Park agreement

Dear Sir/Madam:

Congratulations on concluding the deal to transfer ownership of 30,000 acres on the Kenai Fjords coastline to the National Park Service and the American people. This deal will make the park and its resident wildlife much more secure in the future.

Please negotiate similar agreements with Port Graham and other corporations that own critical parcels within the spill damage zone.

Sincerely,

Sentin (Scott M. Carmosino NPCA MemBer

Scott M. Carmosino 311 South Prospect Avenue Bergenfield, NJ 07621

2216 Mt. Vernon Street Philadelphia, PA 19130 March 24, 1997

Exxon Valdez Oil Spill Council 645 G Street, Suite 401 Anchorage, AK 99501-3451

Dear Trustees:

I applaud your successful negotiation of the purchase agreement giving the National Parks Service jurisdiction over crucial parcels of land within Kenai Fjords National Park. It is an important step in the restoration of coastal ecosystems of the region. I urge you now to take the next step by negotiating similar agreements with Port Graham and other corporations that own critical parcels within the spill damage zone. Without the protection of the NPS, these lands may not be able to restore their resources.

Sincerely,

DECEIVE APR 2 1997 EXXON VALDEZ OIL SPILL

TRUSTEE COUNCIL

Robert A. Matthews Cobert Matthe

2216 Mt. Vernon Street Philadelphia, PA 19130 March 24, 1997

Exxon Valdez Oil Spill Council 645 G Street, Suite 401 Anchorage, AK 99501-3451

Dear Trustees:

I applaud your successful negotiation of the purchase agreement giving the National Parks Service jurisdiction over crucial parcels of land within Kenai Fjords National Park. It is an important step in the restoration of coastal ecosystems of the region. I urge you now to take the next step by negotiating similar agreements with Port Graham and other corporations that own critical parcels within the spill damage zone. Without the protection of the NPS, these lands may not be able to restore their resources.

Sincerely,

Jennifer S. Seidman

JSS/mtf

eceive 2 1997

EXXON	VA	LD	EZ	OIL	SP	ILL
TRU	ST	EE	C	OUNC	IL	

Restoration Office

645 G Street, Suite 401, Anchorage, Alaska 99501-3451 Phone: (907) 278-8012 Fax: (907) 276-7178



AGENDA EXXON VALDEZ OIL SPILL TRUSTEE COUNCIL MEETING MAY 23, 1997 @ 10 A.M. 645 G STREET, ANCHORAGE

5/19/97 8:55 am

DRAFT

Trustee Council Members:

BRUCE BOTELHO/CRAIG TILLERY Attorney General/Trustee State of Alaska/Representative MICHELE BROWN Commissioner Alaska Department of Environmental Conservation

DEBORAH WILLIAMS Trustee Representative for Fish & Wildlife & Parks U.S. Department of the Interior



STEVE PENNOYER Director, Alaska Region National Marine Fisheries Service Forest Service FRANK RUE Commissioner

Regional Forester - Alaska Region

U.S. Department of Agriculture

Alaska Department of Fish & Game

Teleconferenced in Juneau, Forest Service Conference Room 541A Steve Pennoyer, Chair Continuation Meeting

PHIL JANIK

- 1. Call to Order 10 a.m.
 - Approval of Agenda
 - Approval of March 3, April 18, April 25, and May 9, 1997 meeting notes.
- 2. Public Comment
- 3. Executive Session on Habitat Negotiations
- 4. Eyak Large Parcel Negotiations*
- 5. Small Parcels
 - Salamatof KEN 1051/1052*
 - Homer Spit/Beluga Slough Parcels

* indicates possible action items

Adjourn - Noon

raw

Trustee Agencies

Restoration Office 645 G Street, Suite 401, Anchorage, Alaska 99501-3451 Phone: (907) 278-8012 Fax: (907) 276-7178



TRUSTEE COUNCIL MEETING ACTIONS

March 3, 1997 @ 10 a.m.

By Molly McCammon Executive Director

DRAFT

Trustee Council Members Present:

Phil Janik, USFS Deborah Williams, USDOI Steve Pennoyer, NMFS

Frank Rue, ADF&G Michele Brown, ADEC *•Craig Tillery, ADOL

* Chair

Alternates:

Craig Tillery served as an alternate for Bruce Botelho for the entire meeting.

1. Approval of the Agenda

APPROVED MOTION: Approved the Agenda. Motion by Pennoyer, second by Williams.

2. Approval of the Meeting Minutes

APPROVED MOTION: Approved February 14, 1997 Trustee Council meeting notes. Motion by Williams, second by Pennoyer.

3. Overlook Park/KEN 55

APPROVED MOTION: Authorize the Alaska Department of Natural Resources to acquire the Overlook parcel (KEN 55), consisting of 97 acres along the Sterling Highway, just outside of Homer for an approved appraisal price of \$279,000. Motion by Williams, second by Brown.

- 4. Executive Session
 - APPROVED MOTION: Adjourn into Executive Session to discuss Habitat Protection Acquisition negotiation strategy. Motion by Tillery, second by Pennoyer.

Off Record at 11:36 a.m. On Record at 3:24 p.m.

Meeting adjourned at 3:35.

raw

Trustee Agencies

Restoration Office 645 G Street, Suite 401, Anchorage, Alaska 99501-3451 Phone: (907) 278-8012 Fax: (907) 276-7178



raw

TRUSTEE COUNCIL MEETING ACTIONS

April 18, 1997 @ 10:30 a.m.

By Molly McCammon **Executive Director**

Trustee Council Members Present:

 Jim Wolfe, USFS Deborah Williams, USDOI *Steve Pennoyer, NMFS

Frank Rue, ADF&G Michele Brown, ADEC Craig Tillery, ADOL

* Chair

Alternates:

Craig Tillery served as an alternate for Bruce Botelho for the entire meeting.

1. Approval of the Agenda

APPROVED MOTION: Approved the Agenda.

2. Executive Session

APPROVED MOTION: Adjourn into Executive Session for the purpose of discussions on habitat negotiations and strategy and the Afognak Joint Venture land acquisition project. Motion by Williams, second by Wolfe.

Off Record at 10:40 a.m. On Record at 11:16 a.m.

3. Technical Budget Amendments

APPROVED MOTION: Transfer \$29,300.00 from Project 97163H to Project 97163M to increase the collection of pigeon guillemot data. Motion by Williams, second by Wolfe.

4. Chenega Shoreline Oiling Project

APPROVED MOTION: Agency staff to convene a mini workshop to discuss questions regarding the use of PES-51. Motion by Wolfe, second by Brown.

Meeting recessed at 11:58 a.m.

Trustee Agencies

Restoration Office 645 G Street, Suite 401, Anchorage, Alaska 99501-3451 Phone: (907) 278-8012 Fax: (907) 276-7178



TRUSTEE COUNCIL MEETING ACTIONS

April 25, 1997 @ 4:00 p.m.

By Molly McCammon Executive Director

DRAFT

Trustee Council Members Present:

Jim Wolfe, USFS Deborah Williams, USDOI *Steve Pennoyer, NMFS Frank Rue, ADF&G Michele Brown, ADEC •Craig Tillery, ADOL

* Chair

Alternates:

Craig Tillery served as an alternate for Bruce Botelho for the entire meeting.

1. Approval of the Agenda

APPROVED MOTION: Approved the Agenda.

2. Chenega Shoreline Oiling Project

APPROVED MOTION: Approve the Chenega Shoreline Oiling Project 97291, adopt as findings on the record the memoranda dated April 25, 1997 from Robert Spies, Chief Scientist to Molly McCammon, Executive Director and from Molly McCammon to the Trustee Council and approve additional funding in an amount not to exceed \$150,000 to NOAA for the monitoring component of the project and \$25,000 to ADEC to expand the use of protective boom. Also, add to the findings that protective booms will be left in place until no active sheening is observed for two days in the nearshore and that the treated beaches will be posted, advising that resources should not be harvested for consumption for one year or until laboratory analysis confirms that hydrocarbons have returned to background levels and there are no detectable residues of PES-51. Motion by Brown, second by Wolfe.

Meeting recessed at 5:06 p.m.

raw

Trustee Agencies

Restoration Office 645 G Street, Suite 401, Anchorage, Alaska 99501-3451 Phone: (907) 278-8012 Fax: (907) 276-7178



TRUSTEE COUNCIL MEETING ACTIONS

May 9, 1997 @ 8:30 a.m.

By Molly McCammon Executive Director

DRAFT

Trustee Council Members Present:

Jim Wolfe, USFS Deborah Williams, USDOI *Steve Pennoyer, NMFS Frank Rue, ADF&G Michele Brown, ADEC • Craig Tillery, ADOL

- * Chair
- Alternates:

Craig Tillery served as an alternate for Bruce Botelho for the entire meeting.

1. Approval of the Agenda

APPROVED MOTION: Approved the Agenda. Motion by Williams, second by Wolfe.

2. Executive Session

APPROVED MOTION: Adjourn into Executive Session for the purpose of discussing Habitat Negotiations and Strategy a personnel issue. Motion by Wolfe, second by Brown.

Off Record (8:46 a.m.) On Record (10:40 a.m.)

3. Afognak Joint Venture

APPROVED MOTION: Authorize Alaska Department of Law or the United States to offer Afognak Joint Venture (AJV) \$70,000,000 for the purchase in fee, of parcels AJV-3A, AJV-7, the eastern half of AJV-8, and AJV-1, with acquisition of AJV-1 following a limited harvest planned and approved in cooperation with the governments. Motion by Tillery, second by Rue.

Meeting recessed at 11:13 a.m.

raw

Trustee Agencies

Restoration Office 645 "G" Street, Anchorage, AK 99501 Phone: (907) 278-8012 Fax: (907) 276-7178



MEMORANDUM

TO: Trustee Council

THROUGH:

Executive Director June Camer FROM: Traci Cramer

DATE: May 15, 1997

RE: Financial Report as of April 30, 1997

Administrative Officer

Molly Malantinon

Attached is the Statement of Revenue, Disbursements and Fees, and accompanying notes for the *Exxon Valdez* Joint Trust Fund for the period ending April 30, 1997. The following is a summary of the information incorporated in the notes and contained on the statement.

10 .

Liquidi	ity Account Balance	\$47,042,203	
Less:	Current Year Commitments (Note 5)	\$17,795,600	
Plus:	Adjustments (Note 6)	<u>\$5,001,315</u>	
Ui	ncommitted Fund Balance		\$34,247,918
Plus:	Future Exxon Payments (Note 1)	\$350,000,000	
Less:	Remaining Reimbursements (Note 3)	20,000,000	
Less:	Remaining Commitments (Note 7)	<u>\$48,805,734</u>	
Тс	otal Estimated Funds Available		\$315,442,184

Restoration Reserve

\$35,996,170

If you have any questions regarding the information provided please give me a call at 586-7238.

attachments

cc: Agency Liaisons Bob Baldauf



Trustee Agencies

NOTES TO THE ATEMENT OF REVENUE, DISBURSE ATS AND FEES FOR THE EXXON VALDEZ JOINT TRUST FUND As of April 30, 1997

1. Contributions - Pursuant to the agreement Exxon is to pay a total of \$900,000,000.

Received to Date	\$550,000,000
Future Payments	\$350,000,000

- Interest Income In accordance with the MOA, the funds are deposited in the United States District Court, Court Registry Investment System (CRIS). All deposits with CRIS are maintained in United States government treasury securities with maturities of 100 days or less. Total earned since the last report is \$210,117.
- 3. Reimbursement of Past Costs Under the terms of the agreement, the United States and the State are reimbursed for expenses associated with the spill. The remaining reimbursements represents that amount due the State of Alaska.
- 4. Fees CRIS charges a fee of 7.5% for cash management services. Total paid since the last report is \$15,759.
- 5. Current Year Commitments Includes \$1,745,600 for the Chenega-Area Shoreline Residual Oiling Project, \$50,000 for KEN 1005 and the following land payments.

<u>Seller</u>	<u>Amount</u>	,	Due
Akhiok-Kaguyak	\$7,500,000		September 1997
Koniag, Incorporated	\$4,500,000		September 1997
Shuyak	\$4,000,000		October 1997
		· .	

6. Adjustments - Under terms of the Agreement, both interest earned on previous disbursements and prior years unobligated funding or lapse are deducted from future court requests. Unreported interest and lapse is summarized below.

	Interest	Lapse
United States	\$71,092	\$1,056,801
State of Alaska	\$567,736	\$3,305,686

7. Remaining Commitments - Includes the following land payments.

<u>Seller</u>	<u>Amount</u>	Due
Shuyak	\$16,000,000	October 1998 through 2001
Shuyak	\$11,805,734	October 2002
Koniag, Incorporated	\$4,500,000	September 1998
Koniag, Incorporated	\$16,500,000	September 2002

C:\WPWIN60\WPDOCS\MONTHLY\FR497.WPD

Trustee Agencies

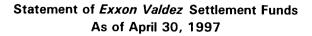
EXXON VALDEZ OIL SPILL JOINT TRUST FUND As of April 30, 1997

				To Date	Cumulative
	1994	1995	1996	1997	Total
REVENUE:					
Contributions: (Note 1)					
Contributions from Exxon Corporation Less: Credit to Exxon Corporation for	70,000,000	70,000,000	70,000,000	0	550,000,000 (39,913,688)
clean-up costs incurred					
Total Contributions	70,000,000	70,000,000	70,000,000	. 0	510,086,312
Interest Income: (Note 2)					
Exxon Corporation escrow account		e De la marte			831,233
Joint Trust Fund Account	3,736,000	5,706,667	3,963,073	2,048,353	17,428,092
Total Interest	3,736,000	5,706,667	3,963,073	2,048,353	18,259,325
Total Revenue	73,736,000	75,706,667	73,963,073	2,048,353	528,345,637
DISBURSEMENTS:					
Reimbursement of Past Costs: (Note 3)					
State of Alaska	25,000,000		3,291,446		86,559,288
United States	6,271,600	2,697,000	0		69,812,045
Total Reimbursements	31,271,600	2,697,000	3,291,446	0	156,371,333
Disbursements from Liquidity Account:		,			
State of Alaska	44,546,266	41,969,669	43,340,950	4,048,458	158,993,656
United States	6,008,387	48,019,928	31,047,824	27,729,859	128,232,379
Transfer to the Restoration Reserve			35,996,231		35,996,231
Total Disbursements	50,554,653	89,989,597	110,385,004	31,778,317	323,222,265
FEES:					
U.S. Court Fees (Note 4)	364,000	586,857	396,307	185,671	1,709,835
Total Disbursements and Fees	82,190,253	93,273,454	114,072,758	31,963,988	481,303,434
Increase (decrease) in Liquidity Account	(8,454,253)	(17,566,788)	(40,109,685)	(29,915,635)	47,042,203
Liquidity Account Balance,	143,088,564	134,634,311	117,067,523	76,957,839	
beginning balance Liquidity Account Balance,	134,634,311	117,067,523	76,957,839	47,042,203	
end of period					
Current Year Commitments: (Note 5)					(17,795,600
Adjustments: (Note 6)					5,001,315
Uncommitted Liquidity Account Balance					34,247,918
Remaining Reimbursements (Note 3)					(20,000,000
emaining Commitments: (Note 7)					(48,805,734
Total Estimated Funds Available					315,442,184
Restoration Reserve					35,996,170

FS.XLW RDF

5/15/97 1:26 AM

Statement 1



Beginning Balance of Settlement	900,000,000
Receipts:	
Interest Earned on Exxon Escrow Account	337,111
Net Interest Earned on Joint Trust Fund (Note 1)	15,718,257
Interest Earned on United States and State of Alaska Accounts	4,712,250
Total Interest	20,767,617
Disbursements:	
Reimbursements to United States and State of Alaska	156,371,333
Exxon clean up cost deduction	39,913,688
Joint Trust Fund deposits	354,546,212
· · ·	
Total Disbursements	550,831,233
Funds Available:	
Exxon future payments	350,000,000
Balance in Liquidity Account	47,042,203
Future acquisition payments (Note 2)	(64,805,734)
Alaska Sealife Center	0
Remaining Reimbursements	(20,000,000)
Other (Note 3)	5,001,315
Total Estimated Funds Available	317,237,784
Restoration Reserve	35,996,170

Note 1: Gross interest earned less District Court registry fees.

Note 2: Includes both current year and future year payments

Note 3: Adjustment for unreported interest earned and lapse

Footnote:

Included in the Total Estimated Funds Available is the sum of \$1,745,600 for the FY1997 Chenega-Area Shoreline Residual Oiling Project and \$50,000 for KEN 1005.

Statement 2



Cash Flow Statement *Exxon Valdez* Liquidity Account As of April 30, 1997

Receipts:

Exxon payments

ť.

December 1991	36,837,111	
December 1992	56,586,312	
September 1993	68,382,835	
September 1994	58,728,400	
September 1995	67,303,000	
September 1996	66,708,554	
Total Deposits	354,546,212	354,546,212
Interest Earned	17,428,092	
Total Interest	17,428,092	17,428,092
	·······	
Total Receipts		371,974,304
Disbursements:		
Disbuisements.		
Court Requests	· ·	
Fiscal Year 1992	12,879,700	
Fiscal Year 1993	27,634,994	
Fiscal Year 1994	50,554,653	
Fiscal Year 1995	89,989,597	
Fiscal Year 1996	74,388,774	
Fiscal Year 1997	31,778,317	
Total Requests	287,226,035	287,226,035
	······································	
District Court Fees	1,709,835	1,709,835
Transfer to the Restoration Reserve		35,996,231
Total Disbursements		324,932,101
Balance in Joint Trust Fund		47,042,203

Footnote:

The Restoration Reserve was established on February 15, 1996. A total of \$35,996,230.78 was disbursed from the Liquidity Account. Of the total, \$35,996,170.78 was used to purchase laddered securities. The remaining \$60 represented FRB expenses.

			Payments from Ex April 30, 1997	xon			
Disbursements:	December 91	December 92	September 93	September 94	September 95	September 96	Total
Reimbursements:							
United States							
FFY92	24,726,280	0	0				24,726,280
FFY93 FFY94	0 0	24,500,000 0	11,617,165	6 371 600			36,117,165
FFY95	0	0	0 0	6,271,600	2,697,000		6,271,600 2,697,000
Total United States	24,726,280	24,500,000	11,617,165	6,271,600	2,697,000	0	69,812,045
State of Alaska							
General Fund:							
FFY92	25,313,756	0	0				25,313,756
FFY93	0	16,685,133	0				16,685,133
FFY94	0	0	14,762,703				14,762,703
FFY95	0	0	·: 0	0			0
Mitigation Account:							
FFY92	3,954,086	0	. 0				3,954,086
FFY93	0	12,314,867	0				12,314,867
FFY94	· 0	0	5,237,297	5,000,000			10,237,297
FFY95 (Prevention Account)	0	0	0		0		0
FFY96 (Prevention Account)						3,291,446	3,291,446
Total State of Alaska	29,267,842	29,000,000	20,000,000	5,000,000	0	3,291,446	86,559,288
Total Reimbursements	53,994,122	53,500,000	31,617,165	11,271,600	2,697,000	3,291,446	156,371,333
Deposits to Joint Trust Fund							
FFY92	36,837,111	0	0				36,837,111
FFY93	0	56,586,312	68,382,835				124,969,147
FFY94	0	0	0				0
FFY95	0	0	0	58,728,400	67,303,000		126,031,400
FFY96						66,708,554	66,708,554
Total Deposits to Joint Trust Fund	36,837,111	56,586,312	68,382,835	58,728,400	67,303,000	66,708,554	354,546,212
Exxon clean up cost deduction	0	39,913,688	0	0	0	0	39,913,688
T . 10			100.000-000				
Total Payments	90,831,233	150,000,000	100,000,000	70,000,000	70,000,000	70,000,000	550,831,233
Remaining Exxon payments to be made:			<u></u>				
September 1994	0						
September 1995	0		·*. *				
September 1996	õ						
September 1997	70,000,000						
September 1998	70,000,000						
September 1999	70,000,000						
September 2000	70,000,000						
September 2001	70,000,000						
	350,000,000						

The December 1991 payment includes interest accrued on the escrow account. The actual disbursements without interest was \$24.5 million to the United States, \$29 million to the State of Alaska and \$36.5 million to the Joint Trust Fund. The total interest earned on the escrow account was \$831,233 which was disbursed proportionately. This included \$226,280 to the United States, \$267,842 to the State of Alaska and \$337,111 to the Joint Trust Fund.

The September 1994 reimbursement to the United States included an over-payment of \$80,700 to NOAA. This over-payment is a direct result of final costs for damage assessment activities being lower than what was previously estimated. The funds were returned to the Joint Account by reducing the amount transferred to the United States in Court Request number 15.

Schedule of Disbursements *Exxon Valdez* Liquidity Account As of April 30, 1997

			Court Request		Disbursements
	United States	State of Alaska	Total	Court Fees	Total
Court Request 1	6,320,500	6,559,200	12,879,700		
Total Fiscal Year 1992	6,320,500	6,559,200	12,879,700	23,000	12,902,700
Court Request 2	3,074,029	3,493,225	6,567,254		
Court Request 3	6,031,852	15,035,888	21,067,740		
Total Fiscal Year 1993	9,105,881	18,529,113	27,634,994	154,000	27,788,994
Court Request 4		29,950,000	29,950,000		
Court Request 5	2,516,069	2,227,856	4,743,925		
Court Request 6	1,407,818	12,211,164	13,618,982		
Court Request 7	2,084,500	157,246	2,241,746		
Total Fiscal Year 1994	6,008,387	44,546,266	50,554,653	364,000	50,918,653
Court Request 8	3,576,179	7,088,077	10,664,256		
Court Request 9	3,226,182	3,111,204	6,337,386		
Court Request 10		9,234,909	9,234,909		
Court Request 11	1,450,000		1,450,000		
Court Request 12	17,200,000		17,200,000		
Court Request 13	1,480,251	171,763	1,652,014		
Court Request 14	15,250,000		15,250,000		
Court Request 15	5,837,316	9,863,716	15,701,032		
Court Request 16		12,500,000	12,500,000		
Total Fiscal Year 1995	48,019,928	41,969,669	89,989,597	586,857	90,576,454
Court Request 17		3,294,667	3,294,667		
Court Request 18	8,000,000	• ·	8,000,000		
Court Request 19	3,222,224	1,968,898	5,191,122		
Restoration Reserve Transfer		N. (35,996,231		
Court Request 20		8,000,000	8,000,000		
Court Request 21 Court Request 22	1,007,000 18,818,600	5,520,500 24,556,885	6,527,500 43,375,485		
					110 701 010
Total Fiscal Year 1996	31,047,824	43,340,950	110,385,004	396,307	110,781,312
Court Request 23	2,613,500	O	2,613,500		
Court Request 24	176,500	3,075,625	3,252,125		
Court Request 25	785,859	442,833	1,228,692		
Court Request 26	24,154,000	530,000	24,684,000		
Court Request 27	Pending	Pending	0		
Total Fiscal Year 1997	27,729,859	4,048,458	31,778,317	185,671	31,963,988
		·			
Total	128,232,379	158,993,656	323,222,265	1,709,835	324,932,101

Exxon Valdez Liquidity Account								
Interest Earned/District Court Registry Fees As of April 30, 1997								
	r r	م ا	AS OF APRI 30	, 1997				
	FFY 1992	FFY 1993	FFY 1994	FFY 1995	FFY 1996	FFY 1997	Tot	
Earnings Deposits	17,683	31,124	33,476	55,809			138,09	
Earnings Allocated:								
1991	28,704		•.				28,70	
1992	526,613	553,697					1,080,30	
1993		639,180	1,461,736				2,100,91	
1994			1,876,788	1,402,938			3,279,72	
1995				3,661,063	1,202,209		4,863,27	
1996					2,364,556	810,894	3,175,45	
1997						1,051,788	1,051,78	
Fotal	555,317	1,192,876	3,338,524	5,064,001	3,566,766	1,862,682	15,580,16	
lotal Earnings	573,000	1,224,000	3,372,000	5,119,809	3,566,766	1,862,682	15,718,25	
Registry Fees: 91	3,189						3,18	
91	19,811	100,223					120,03	
1993	19,011	53,777	179,658	·			233,43	
1994		55,777	184,342	180,072			364,41	
1995			104,042	406,785	133,579		540,36	
1996				- 400,703	262,729	90,099	352,82	
1997			-	<u>.</u>	202,723	95,571	95,57	
Total	23,000	154,000	364,000	586,857	396,307	185,671	1,709,83	
			4					
Gross Earnings	596,000	1,378,000	3,736,000	5,706,667	3,963;073	2,048,353	17,428,09	

•

n , 1

 \bigcirc

As of April 30, 1997								
	State of Alaska EVOSS Account	United States	T-4-1					
	EVOSS Account	NRDA& R	Total					
June 1992	22,675		22,675					
June 1993	7,713		7,71:					
July 1993	38,502		38,50					
August 1993	31,719		31,71					
September 1993	21,069		21,06					
October 1993	19,030		19,03					
November 1993	28,561		28,56					
December 1993	16,817		16,81					
January 1994	22,398		22,39					
ebruary 1994	19,086	. 117,178	136,264					
March 1994	20,754		20,754					
April 1994	18,714		18,714					
Vay 1994	15,878		15,87					
June 1994	17,707	24,823	42,53					
July 1994	52,823		52,82					
August 1994	43,845		43,84					
September 1994	40,408	43,567	83,97					
October 1994	44,291	10,007	44,29					
November 1994	63,286		63,28					
December 1994	67,496	3,849	71,34					
January 1995	89,341	. 3,0+0	89,34					
February 1995	100,714		100,71					
March 1995	104,570	17,033	121,60					
April 1995	95,432	17,000	95,43					
May 1995	92,595		92,59					
June 1995	80,613	50,042	130,65					
July 1995	76,424	30,042	76,42					
August 1995	68,771		68,77					
September 1995	59,945	44,826	104,77					
October 1995	133,486	44,020	133,48					
			154,11					
November 1995	154,119	20 567						
December 1995	143,917	39,567	183,48					
January 1996	134,300		134,30					
February 1996	122,348	64,381	122,34					
March 1996	132,469	64,381	196,85					
April 1996	126,550		126,55					
May 1996	136,732	73,267	136,73					
June 1996	145,501	/3,20/	218,76					
July 1996 August 1996	128,195		128,19					
	106,079	29,042	106,07					
September 1996	110,890	23,042	139,93					
October 1996	181,598		181,59					
November 1996	162,806	71.002	162,80					
December 1996	153,991	71,093	225,08					
January 1997	147,934		147,93					
February 1997	125,137		125,13					
March 1997	131,457		131,45					
April 1997	122,111		122,11					
Total	4,133,581	578,668	4,712,25					

175

NOTE: The \$117,178 NRDA&R interest figure is cummulative.

Interest was earned for the period July 1992 through May 1993, but the specific amounts have been hidden to allow the spreadsheet to print on one page.

.





Schedule of Interest Adjustments to the Court Requests As of April 30, 1997

								As of April 30,	1557									
-	June 1992	December 1992	June 1993	December 1993	June 1994	October 1994	November 1994	December 1994	March 1995	August 1995	January 1996	May 1996	July 1996	August 1996	December 1996	March 1997	Total	Unallocated Interest
Disbursements:																		
Court Requests																		
United States FFY92 FFY93 FFY94 FFY95 FFY96) 39,871	3,648	51,231	22,427	34,621		37,618	3,849	63,226	48,676	37,100	26,600	109,666			2 43,519 73,658 139,314 222,042	Baldauf 12/6/96
FFY97 Total United States	(39,871	3,648	51,231	22,427	34,621	0	37,618	3,849	63,226	48,676	37,100	26,600	109,666	29,041 29,041		29,041 507,576	71,092
State of Alaska FFY92 FFY93 FFY94 FFY95 FFY96 FFY97 Total State of Alaska		80,775	35,012	64,944	239,090	52,823	117,838		320,837	449,634	262,202	300	289,400	934,433	<u>398,567</u> 398,567	275,700	0 115,787 304,034 985,423 1,486,335 0 674,267	567,736
-																2,3,700		
Total Adjustment	C) 120,646	38,660	116,175	261,517	87,444	117,838	81,909	324,686	512,860	310,878	37,400	316,000	1,044,099	427,608		4,073,422	638,828

:

÷.

.

.

Footnotes:

The unallocated interest is tied to the INT Acct, sheet,

:

\$

.

7

.



Schedule of Lapse Adjustments to the Court Requests As of April 30, 1997

	December 1993	June 1994	August 1995	August 1996	Total
Disbursements:					
Court Requests					
United States					
FFY92					0
FFY93					0
FFY94		3,106,555			3,106,555
FFY95					0
FFY96			220,858		220,858
FFY97				1,165,334	1,165,334
Total United States	0	3,106,555	220,858	1,165,334	4,492,747
State of Alaska					
FFY92			,		0
FFY93					0
FFY94	3,661,600				3,661,600
FFY95					0
FFY96			2,376,950		2,376,950
FFY97				2,500,448	2,500,448
Total State of Alaska	3,661,600	0	2,376,950	2,500,448	8,538,998
Total Adjustment	3,661,600	3,106,555	2,597,808	3,665,782	13,031,745

Schedule of Work Plan	Authorizations and Other Authorizations
-----------------------	---

	FFY 92	FFY 93	FFY 94	FFY 95	FFY 96	FFY 97	Tota
Work Plan Authorizations							
United States:							
June 15, 1992	6,320,500	0	0				
January 25, 1993	0	3,113,900	0				
January 25, 1993	0	6,035,500	0				
November 10, 1993	0	0	0				
November 30, 1993	0	0	2,567,300				
June 1994			4,536,800				
June 1994			84,500				
July 1994			1,500,000				
August 1994				2,110,800			
November 1994				2,514,200			
December 1994				749,600			
March 1995				1,484,100			
August 1995				(36,700)	6,238,800		
December 1995					3,270,900		
January 1996					150,000		
April 1996					478,000		
May 1996			·~		37,100		
June 1996					23,000		
August 1996						7,923,700	
December 1996						310,900	
February 1997						0	
Total	6,320,500	9,149,400	8,688,600	6,822,000	10,197,800	8,234,600	49,412,900

•

 $\left(\right)$

Schedule of Work Plan Authorizations and Other Authorizations	
---	--

	FFY 92	FFY 93	FFY 94	FFY 95	FFY 96	FFY 97	Total
Work Plan Authorizations							
State of Alaska							
June 15, 1992	6,559,200	· 0	0				
January 25, 1993	0	3,574,000	0				
January 25, 1993	0	7,570,900	0				
November 30, 1993	0	1,500,000	4,454,300				
June 1994			12,391,700				
June 1994			215,800				
July 1994			0				
August 1994				7,140,900			
lovember 1994				9,098,700			
ecember 1994				180,500			
/larch 1995				492,600			
August 1995				36,700	12,653,600		
December 1995					2,231,100		
April 1996					500,000		
Лау 1996					300		
lune 1996							
August 1996				·		12,151,900	
December 1996						310,400	
ebruary 1997						275,700	
Total	6,559,200	12,644,900	17,061,800	16,949,400	15,385,000	12,738,000	81,338,300

- `,

	Calcadada				41		
			thorizations and				-
	FFY 92	FFY 93	FFY 94	FFY 95	FFY 96	FFY 97	Total
Other Authorizations							
United States:							
Orca Narrows (6/94, Eyak)			2,000,000	1,650,000			3,650,000
Kodiak National Wildlife Refuge (3/9	5, 9/95 AKI)		_,,	21,000,000	7,500,000		28,500,000
Kodiak National Wildlife Refuge (3/9		bor)		11,250,000	, ,		11,250,000
Koniag					12,500,000		12,500,000
Small Parcels					534,200	3,448,000	3,982,200
Chenega Land Acquisition						24,000,000	24,000,000
Chenega-Area Oiling Reduction					3,600	339,400	343,000
Total			2,000,000	33,900,000	20,537,800	27,787,400	84,225,200
State of Alaska:							
Kachemak Bay State Park (1/95)		7,500,000					7,500,000
Seal Bay (11/93,11/94,11/95,11/96	5)		29,950,000	3,229,042	3,294,667	3,075,625	39,549,334
Shuyak (3/96, 10/96 - 10/02 -					8,000,000	2,194,266	10,194,266
Small Parcels					. 5,020,500	581,000	5,601,500
Alaska SeaLife Center				12,500,000	12,456,000		24,956,000
Chenega-Area Oiling Reduction		•		-	0	1,732,000	1,732,000
Alaska SeaLife Center Fish Pass				•		545,600	545,600
Sound Waste Management Plan	<u>`</u> `					1,167,900	1,167,900
Total _		7,500,000	29,950,000	15,729,042	28,771,167	9,296,391	91,246,600
Total Other Authorizations	0	7,500,000	31,950,000	49,629,042	49,308,967	37,083,791	175,471,800
Total Work Plan Authorizations	12,879,700	21,794,300	25,750,400	23,771,400	25,582,800	20,972,600	130,751,200
Restoration Reserve	•		12,000,000	12,000,000	12,000,000		36,000,000
Total Authorized	12,879,700	29,294,300	69,700,400	85,400,442	86,891,767	58,056,391	342,223,000

Footnotes:

Work Plan Authorization and Land/Capital Acquisitions only. Will not balance to the Schedule of Disbursements from the Joint Trust Fund or the court requests due to the reauthorization of projects (carry-forward) and deductions for interest and lapse.

This schedule does tie to the quarterly reports with the exception of 93' and 92'. In FY93 the Work Plan represented the transition to the Federal Fiscal Year from the Oil Year or a seven month period. This schedule presents authorization on the Federal Fiscal Year and as such FFY92 and FFY93 does not balance.

ų,

1

	05/23/97	08:40	3 907 276	7178	E	Restoration		•	001
	<u></u>					**************************************		n efter for former and a second s	
			· · ·		ACTIVITY **********	REPORT *** *********		· · ·	-
		TRA	NSMISSION	OK					
			RX NO,		4332	· .		,	
		1	NECTION TE	· ·		12022192849			
	· · · ·	,	ART TIME		05/23	08:38			
		•	GE TIME		. 02'26			· ·	
	· · · ·		SES SULT	•	4 OK			1 s	
	t				0K		· ·		
		*	-			· · , •	•		• • •
ι. Χι			- -			•	• * * •		1
		•		- 				* .	•
•	· · ·	•	, , _					- 	
		· · · ·			•		•	•••• • •	
		•							
•		н • 				· .	•	,	• •
			, * , *,	• ,					٠ ٠

645 G Street, Suite 401, Anchorage, AK 99501-3451 907/278-8012 fax: 907/276-7178



MEMORANDUM

TO:	Trustee Council members
FROM:	Eric F. Myers, Director of Operations
DATE:	May 6, 1997
SUBJ:	Comments on the Russian River Angler Trail Project

Dean and Nina Cornett have asked that a copy of their comments on the Russian River Angler Trail Project be provided to each of the Trustee Council members.

A copy of those comments, together with recent correspondence to Mr. Cornett is attached for your reference. Also enclosed is a copy of a letter of endorsement from the Alaska Center for the Environment, in support of the comments by Mr. and Mrs. Cornett.

attachments




 Federal Trustees
 State Trustees

 U.S. Department of Interior
 Alaska Department of Fish and Game

 U.S. Department of Agriculture
 Alaska Department of Environmental Conservation

 National Oceanic and Almospheric Administration
 Alaska Department of Law

Restoration Office 645 G Street, Suite 401, Anchorage, Alaska 99501-3451 Phone: (907) 278-8012 Fax: (907) 276-7178



mm/rav

May 2, 1997

Mr. and Mrs. Curtis D. Cornett 1113 W. Fireweed #702 Anchorage, Alaska 99503

Dear Mr. and Mrs. Cornett:

Thank you for your April 15 letter regarding the U.S. Forest Service's Russian River Angler Trail Project. You may not be aware that the *Exxon Valdez* Oil Spill Trustee Council is only providing a portion of the funds the Forest Service anticipates using for this project. Our authority is only over that portion of the project using Trustee money. Other portions of the project are being funded by the Forest Service using other sources of funds. If you have questions regarding those aspects of the project, you should direct them to Mr. Duane Harp, the Forest Service District Ranger in Seward. He can be reached at (907) 224-3374.

The Trustee Council proposed to fund three phases of the Russian River Angler Trail construction. Phase I which is scheduled to be completed this summer, includes the installation of 265 feet of elevated, light penetrating boardwalk, access stairs and a bank fishing platform. This is intended to assist in natural restoration of the trampled banks and promote bank stabilization. Phase I has been reviewed by the Alaska Department of Fish and Game and the Alaska Department of Natural Resources as part of the Trustee Council-funded Kenai River Habitat Restoration and Recreation Enhancement Project. It's my understanding that the final design has not yet been completed.

Phases II and III of the project will be constructed in 1998. Project features to be funded by the Trustee Council include additional boardwalking, trail rerouting and fencing.

If you have any additional questions, please don't hesitate to contact me.


Sincerely,

Tholy M

Molly McCammon

cc: Claudia Slater, ADF&G Carol Fries, ADNR Dave Gibbons, USFS

Trustee Agencies



EXXON VALDEZ OIL SPILL TRUSTEE COUNCIL

1113 W. Fireweed #702 Anchorage, Alaska 99503 907-272-2981 15 April 1997

Exxon Valdez Oil Spill Trustee Council 645 G Street, Suite 400 Anchorage, AK 99501

We understand from the U.S. Forest Service that you are providing funds for the Russian River Angler Trail Project.

We are extremely concerned about that project and the negative effects it will have on the Russian River ecosystem. We do not object to erosion control and to repairing effects of overuse where they are needed, but large parts of this project have nothing to do with that. The electric tram, toilet, trail widening and much of the boardwalk will do nothing to control erosion and will actually exacerbate the overuse problem.

We are inclosing a one-page summary of those and other problems with this project, backed up with a more detailed description for reference. We ask that you reconsider your funding of the project. If you proceed at all, we request any funds be limited to essential erosion control repairs.

Sincerely, Curtis & Cemt Mera Core H Mr. and Mrs Curtis D. Cornett

P.S. WE will be GONE FOR two weeks. We plan to return to Anchorase 28 Max. It you Have questions, you CAN rEACH us THEN.

1113 W. Fireweed #702Anchorage, Alaska 99503907-272-29816 April 1997

Comments on the Russian River Angler Trail Project

These comments are presented in two parts, a brief summary and a detailed explanation.

We object to the U.S. Forest Service Russian River Angler Trail Project and think its installation would cause irreversible deterioration to the whole Russian River ecosystem. The proposal is for 3935 feet of boardwalk, upgraded "tread" (changing the natural trail to a uniform, four-feet wide hardened road), an electric tramway from Grayling Parking to the river, a toilet on the river floodplain, and other obtrusive features.

The justification for the project is overstated (see the accompanying detail of concerns).

The following is a brief summary of dangers:

a. The obtrusive nature and size of this installation would destroy the wilderness quality of the river. It violates the Forest Services's own scenic objectives for the river.

b. The boardwalk would block game trails, drive animals away, and likely cause injuries to and drowning of moose calves.

c. Limited entry points and concentration of fishermen would jeopardize salmon and trout spawning.

d. Construction of a hardened road/"trail" from Red Salmon campground to the boardwalk/"trail" on the river would provide entry and an easy trail for snow machines and all-terrain vehicles.

e. Increased ease of access and travel would cause a tremendous increase in the fishing population and would funnel large numbers of fishermen upstream to undisturbed areas.

f. The installation would cost \$50,000 a year to maintain. This money is not funded or promised. The current state of funding at federal, state, and local levels is very tight and will probably get tighter, leading to the possibility of a huge, unmaintained eyesore.

g. The proposed toilet would have been underwater and a source of bacterial contamination had it been there during the 1995 flood

h. USFS says on page 1 of the Environmental Assessment that one of the reasons for the damage they perceive was the building of the road and river bluff parking in 1969. They propose to correct it with more of the same. More of the same remedy leads to more of the same result.

CONCERNS about the RUSSIAN RIVER ANGLER TRAIL PROJECT

The Russian River Angler Trail Project, initiated by the Seward District of the U.S. Eorest Service (USFS) and approved by the District Ranger on 5 September 1996, proposes major construction for more than a mile along the Russian River. It includes:

- an electric tram from the top of the bluff to the river
- a toilet on the river which will need emptying daily
- more than 3900 feet of five-foot-wide, railed boardwalk along the river
- widened, hardened "trails" along the river

- fencing of the river bank except at a limited number of river entry points

Taking these features one at a time:

a. Electric Tram: The inclusion of the electric tram is justified by the Americans With Disabilities Act, and will be used to haul toilet waste up the bluff and construction project materials down the bluff. However, the Americans With Disabilities Act specifically does not require a "Cadillac" solution (as the courts expressed it) for access for disabled. Disabled people have access currently via the ferry approximately half a mile downriver, and the project proposes another handicapped accessible trail about half a mile above the proposed tram, so handicapped access is well provided for without the tram.

b. Toilet on River: The toilet is justified by concern for levels of coliform bacteria in the river, but the USFS themselves state (USFS Environmental Assessment and 30 October 1996 letter) that the fecal coliform levels are admittedly low, and "are well within acceptable values for State Water Quality Standards for secondary water recreation and should not be considered a health risk." The toilet is intended to serve people who fish near the Kenai/Russian confluence, but the U.S. Fish and Wildlife Service already have pit toilets in the confluence area, and there are also toilets at the top of the bluff along the river. USFS says that they have found human waste in the woods in the area where they plan to install the toilet, but in light of the lack of coliform bacteria problems, some human waste is greatly preferable to construction of a river-flood-plain toilet and a tram to serve it. Toilets on the river flood plain would have been under water in the 1995 fall flood.

c. Railed boardwalk: The precise construction type for the boardwalk is something of a moving target, but the latest information we've elicited from USFS is that it will be five feet wide, will have a 32-inch railing on the river side, and will probably be floored with some sort of transparent grid material. The boardwalk will block several game trails along the river, may funnel moose and bears along the boardwalks in competition with humans, and will be very difficult for moose and moose calves to cross. We have been told that first-year moose calf mortality is 30 percent in normal conditions. Considerable danger exists that moose calves,

Comments, Russian River Angler Trail Project

Page 2

especially, may break necks or legs in attempting a boardwalk crossing. They may become sufficiently exhausted in trying to get across the boardwalks that when they give up and try to recross the river, they may be too tired to make it, especially early in the season when the river is higher and rougher. Furthermore, grids are used all over the west to pen cattle. Animals may not even attempt boardwalk crossings. They may simply leave the area.

d. Hardened "trails". These trails were first described to us by USFS as being surfaced with gravel, somewhat like the new trail to the Russian River Falls area. The new Falls "trail" is a six- or eight-foot wide road capable of accommodating motorized vehicles, which were used to haul construction material in its building. USFS now says they are not sure what surfacing material they will use for the riverside trails, but it seems clear that they will be using motorized vehicles in building them, which will mean they will be wide enough to accommodate all-terrain vehicles and snow machines. The handicapped trail they propose from the Red Salmon Campground down to the river trail will provide access from the top of the bluff for such vehicles. This trail/boardwalk combination is particularly worrying. Wherever motorized access exists, people will use it. Making the Russian valley accessible to snow machines and ATVs inevitably will lead to their use on the river, with attendant noise and pollution, and will be a further factor in driving away the wildlife. Roads, and "trails" that can serve as roads, are one of the most damaging additions to a wilderness area.

e. Fences and limited entry points: No one has studied the effects of funneling a large number of people into the river. Will human traffic on spawning gravels destroy the salmon and rainbow eggs? Or harm the fry and smolt? Certainly funneling fishermen and wildlife alike through a limited number of entry points into the river (or a limited number of escape routes from the river for fishermen when a bear appears on the far bank) will increase human/wildlife encounters, with immediate risk to the humans, and the inevitable longer term destruction of the moose and bears. The number of bears killed in defense of life and property is already growing alarmingly, and this can only worsen it.

Besides these specific concerns about individual features of the project, there are significant general concerns about the project and its justification. They include:

a. Impact on a wilderness area: The Forest Services' own Scenic Condition Objective for the Russian River area is "... Retention', meaning that changes in the characteristic landscape should not be noticed by the average visitor." (See April 1996 USFS Environmental Assessment, p. 43) The huge metal and wood stairways down the bluff which a few years ago replaced the log and dirt paths already violate this objective. The addition of a tram, toilet, boardwalks, trails, and fences will add to, and extend, intrusive construction along a large portion of the river's length.

b. Increase in human traffic: The kind of thoroughfares the USFS intends along the river will inevitably funnel more human traffic onto the river, because of increased ease of traversing the river. It will also likely spread the kind of congestion evident near the mouth on up the stream, intensifying and spreading the damage human traffic brings.

Comments, Russian River Angler Trail Project

c. The "more of the same" syndrome. The Forest Service recognizes on page one of their environmental assessment that their building a road into and campgrounds along the Russian Bluff (along with the building of the Sterling Highway) has greatly increased human traffic to the Russian. (Our observation, from having frequented the Russian since 1962, is that the bluff road, parking lots, and campgrounds have had a much heavier impact that the existence of the Sterling Highway.) They propose to fix the problems they perceive traffic has eaused by doing more construction and making access even easier. More of the same remedy usually leads to more of the same result, and is not an advisable way to solve a problem.

d. Overstatement/overkill danger: The environmental assessment overstates problems and proposes overkill solutions. The coliform bacteria "problem/toilet solution" is one. The erosion danger to the Russian banks from fishermen is another. Natural occurrences, like the 1995 fall flood, cause more change and erosion (a natural process) than decades of fishermen. Furthermore, unlike the Kenai, which has soft banks for most of its length, the Russian has bouldered banks and a boulder/gravel bottom for most of its length. The Forest Service itself says on page 36 of the environmental assessment that "The river bank is made up primarily of large rocks and boulders dropped by the receding glaciers. This material, combined with extensive vegetation root systems along the banks, and the current moderate flow levels on the Russian River make for a remarkably stable natural bank." Although in some areas Forest-Service-installed gabions have increased current flow and created problems, soft banks are a significant problem only on the lower part of the river, and fisherman damage only exists at very popular fishing spots. Yet the boardwalks and "hardened trails" will extend 6300 feet up the river. The tram and toilet are not related to the issue of human-caused erosion at all, so it is unclear why they should even be included in an erosion-reduction project.

e. Impetus for Project: This appears to be a project initiated wholly within the Forest Service, with no outside impetus. Insofar as we have been able to determine, no one has requested the project, and the District Ranger, Duane Harp, described present reactions by U.S. Fish and Wildlife that could only be characterized as lukewarm indifference. In fact, in appealing a previous project along the river, the appellant quoted a U.S. Fish and Wildlife Service letter of 22 May 1990 as saying "The problem of stream bank erosion is over stated and misleading to the public." The letter also said "Sanitary facilities should not be attempted if a service road is necessary," and "Localized foot wear should be treated by manipulating vegetation and controlling access rather than by constructing facilities."

f. Environmental Impact Statement. In light of the impact this project is likely to have on the character of the river, the amount of human traffic, fish spawning, game trails, and the longterm animal population, it appears that an environmental impact statement should have been done. Furthermore, the environmental assessment which was done is based more on supposition ("may have", "could") than on hard data, and inadequately supports the decision to proceed.

g. Speed of Process: The environmental assessment is dated April 1966, and the decision was made around the beginning of September. The comment period was closed before many people, including us, even knew of the proposal.

Comments, Russian River Angler Trail Project

h Progressive increase in boardwalk length: The environmental assessment on which the public had an opportunity to comment proposed 2560 feet of boardwalk, which included 525 feet of existing boardwalk. The decision notice announced that 3035 feet of *new* boardwalk would be built, an increase of 1000 feet. Current maps and documentation show that 3935 feet of boardwalk are now included in the project, an increase of more than 50 % from the alternative the public believed would be implemented. The Forest Service Project Manager states that part of the increase was driven by a request from Alaska Fish and Game that the proposed Forest Service trail be moved so that it would be 25 feet from the river bank. USFS elected to build more boardwalk rather than to move the trail as Fish and Game requested. The public had no opportunity to comment on the increase.

i. Maintenance: The project will cost \$50,000 to maintain. With the current funding crunch at federal, state, and local levels, it is extremely unlikely that the Forest Service will be able to obtain that money, which will result in a huge deteriorating eyesore along the Russian.

j. Cost: The project is expensive. The environmental assessment priced the original alternative 12 at \$848,177 (the most expensive alternative was \$866,081 and the least expensive was \$1000). Addition of another 1400 feet of boardwalk has increased the cost to \$996,000, making the adopted alternative the most expensive of the twelve proposed. The result, where not actually harmful, will not justify such an expense. Furthermore, CIRI, a private corporation, has filed a claim to the Russian River area. Undertaking a large tax-payer-funded project for land which may soon be turned over to a private corporation is unwise. Furthermore, it is unclear whether CIRI would want to commit to, or be able to fund, the annual operating cost mentioned above.

USFS has told us the first increment of financing for the project (\$85,000 in 1997) has been obtained from the Exxon Valdez Trustee Council, and will be used to install boardwalk, fencing and access points on the lower Russian. We would like, at a minimum, to see any further funding cut off and the project reopened to comment. Ideally, we would like to see the tramway, toilet, and widened, hardened trails deleted, the boardwalk substantially shortened, and erosion-control work limited to those areas where it is clearly needed. All repair should be done in such a way as to minimize river and ecosystem damage.

If the project proceeds as planned, the appearance of the Russian and the nature of the experience people have on the Russian will be very different in the future. A Fish and Game employee told us that their surveys indicate that 80% of the people who frequent the Russian want to share the river with bears. While we have no data, we surmise that a similar number would like to continue to see moose along the river. If this project is allowed to proceed, that will cease to be possible.

Apr-30-97 11:25A Corne



ALASKA CENTER for the ENVIRONMENT

907

2-2981

519 West 8th Avenue, Suite 201 • Anchorage, Alaska 99501 (907) 274-3621 • fax: 274-8733

April 21, 1997

Alaska Center for the Environment has read the comments and concerns cited by Dean and Nina Cornett about the Russian River Angler Trail Project proposed by the Seward District Ranger Office, Chugach National Forest. We are in support of their position and their well thought-out suggestions.

Although Alaska Center for the Environment supports boardwalks over bank degradation in general, the scope and size of this project seems to run counter to the Forest Service's own scenic objectives. ACE commends the Cornett's for their dedication to this issue as citizens from the area of concern. We request that no funding be provided except the areas specified by the Cornett's.

Thank You.

Kevin Harun

Kevin Harun Executive Director

645 G Street, Suite 401, Anchorage, AK 99501-3451 907/278-8012 fax: 907/276-7178



MEMORANDUM

TO: Trustee Council members

Molly Macaninon, Executive Director FROM:

DATE: May 15, 1997

SUBI: Trustee Council Meeting on May 23, 1997

Please find attached an agenda for the Trustee Council meeting at 10:00 am on Friday, May 23rd. As indicated, I anticipate an Executive Session on the large parcel habitat negotiations to update the Council on the latest developments as well as the possibility of action in the case of the Eyak Corporation negotiations.

Additionally, there are two small parcel items noted on the agenda. The appraisal work on the Salamatof KEN 1051/1052 parcels has been completed and the USFWS will be seeking Council authorization to make a formal offer. A copy of the benefits report and a location map for these parcels is enclosed. Also, the Trust for Public Lands, on behalf of the City of Homer, has requested the opportunity to make a brief informational presentation concerning the Homer Spit and Beluga Slough small parcel nominations (KEN 1060 A-D, KEN 1061, KEN 1062 A-C, and KEN 1070).

If you have any questions concerning the meeting, please let me know. A meeting binder, which will include recent meeting minutes as well as letters and other correspondence from the public, will be mailed to you under separate cover.

enclosures

cc: Restoration Work Force

Federal Trustees State Trustees U.S. Department of Interior U.S. Department of Apriculture National Oceanic and Atmospheric Administration

Alaska Department of Fish and Game Alaska Department of Environmental Conservation Alaska Department of Law

Restoration Office 645 G Street, Suite 401, Anchorage, Alaska 99501-3451 Phone: (907) 278-8012 Fax: (907) 276-7178



AGENDA EXXON VALDEZ OIL SPILL TRUSTEE COUNCIL MEETING MAY 23, 1997 @ 10 A.M. 645 G STREET, ANCHORAGE

5/15/97 12:38 pm

DRAFT

Trustee Council Members:

BRUCE BOTELHO/CRAIG TILLERY Attorney General/Trustee State of Alaska/Representative

MICHELE BROWN Commissioner Alaska Department of Environmental Conservation

DEBORAH WILLIAMS Trustee Representative for Fish & Wildlife & Parks U.S. Department of the Interior

STEVE PENNOYER Director, Alaska Region National Marine Fisheries Service PHIL JANIK Regional Forester - Alaska Region U.S. Department of Agriculture Forest Service

FRANK RUE Commissioner Alaska Department of Fish & Game

Teleconferenced in Juneau, Forest Service Conference Room 541A Steve Pennoyer, Chair Continuation Meeting

- 1. Call to Order 10 a.m.
 - Approval of Agenda
 - Approval of March 3, April 18, April 25, and May 9, 1997 meeting notes.
- 2. Public Comment
- 3. Executive Session on Habitat Negotiations
- 4. Eyak Large Parcel Negotiations*
- 5. Small Parcels
 - Salamatof KEN 1051/1052*
 - Homer Spit/Beluga Slough Parcels

* indicates possible action items

Adjourn - Noon

raw

Trustee Agencies

Parcel ID #: KEN 1051 & 1052

Rank: PMS	Acreage: 16.5 & 10.3 acres	Agency Sponsor: USFWS
Location:	Kenai River T4N R10W Sec. 1&2, Seward Meridi	an
Landowner	Agent: Salamatof Native Association,	Inc.
Address:	P.O. Box 2682 Kenai, Alaska 99611	Appraised Value: \$188,500

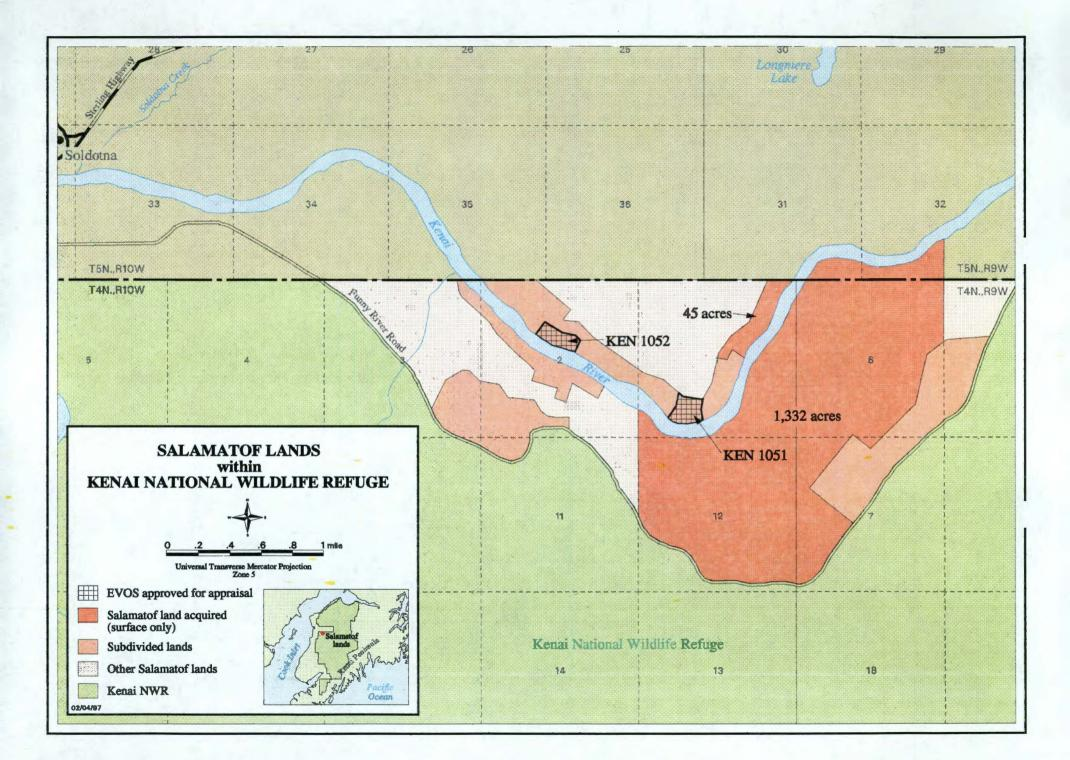
These two parcels are located within the Moose Range Meadows subdivision on the north bank of the Kenai River at approximately River Mile 26. The parcels consist of five subdivision lots and are directly across the river from the 1377 acre Salamatof parcel acquired last year. KEN 1051 is one of the largest undeveloped riverfront tracts in a subdivision that extends for nearly three river miles.

Pink salmon spawning and Dolly Varden spawning and rearing occur adjacent to the parcels. Sockeye salmon may also spawn and rear here although site-specific use has not been documented. Bald eagles roost in trees along the river and nest nearby.

Acquisition of these parcels will lead to the direct restoration of fishing opportunites on this popular stretch of the Kenai River. The number of bank anglers pursuing second run sockeye salmon has increased dramatically over the last 10 years. The construction of subdivision roads and more efficient fishing techniques contributed to this increase in use. The Service manages a 25 foot public access easement along both sides of the river. Serious river bank habitat damage and sloughing has occurred along this easement. The habitat damage prompted the Service to close the public easement during the 1995 and 1996 seasons.

The Kenai Refuge has received special funding for riverbank restoration and protection. If these parcels are acquired they will be developed as public fishing sites. Light-penetrating metal gratewalk would be installed along the bank and at wet spots on the access trail. The structures would be removed each fishing season. Adequate public parking and sanitation facilities would also be provided on site.

The acquisition of these parcels would protect sensitive banks of the Kenai River while providing for continued fishing opportunities. Concentrated public access sites would also alleviate trespass on adjacent private lands and other social conflicts. Without such facilities the annual public easement closure is likely to continue.



645 G Street, Suite 401, Anchorage, AK 99501-3451 907/278-8012 fax: 907/276-7178

FAX COVER SHEET



TO: TRUSTEE COUNCIL MEMBERS AND ALTERNATES:

Botelho, Bruce Brown, Michele Bosworth, Rob Collinsworth, Don / Janik, Phil

Pennoyer, Steve Rue, Frank Tillery, Craig Williams, Deborah Wolfe, Jim

FROM: Molly M^C Cammon DATE: 5/15/97 TOTAL PAGE TOTAL PAGES: 5

Please forward to those indicated above. Thanks

HARD COPY TO FOLLOW

Federal Trustees State Trustees National Oceanic and Atmospheric Administration Alaska Department of Law

U.S. Department of Interior Alaska Department of Fish and Game U.S. Department of Agriculture Alaska Department of Environmental Conservation

5/15/97 15:48	3 907 276 7178 EV Restoration	· ·
-	**************************************	***
TX/RX NO.	4175	
INCOMPLETE TX/R	X	
TRANSACTION OK	[09] 19075867589	JUNEAU OFFICE
	[25] 19075867840	P.JANIK
	[26] 19074652075	B.BOTELHO
	[28] 19075867249	S. PENNOYER
	[29] 19074652332	FRANK RUE
	[31] 19074655070	BROWN-FAY
	[36] 2787022	ALEX-CRAIG
	[37] 2714102	D.WILLIAMS
ERROR		
	· ·	
1		· · · · ·

•

•

645 G Street, Suite 401, Anchorage, AK 99501-34	151 907/278-8012 fax: 907/276-7178
FAX C	OVER SHEET
To: Restoration Work Force	- IF
From: Molly Mc Cammon	1_Date: 5/15/97
Comments:	Total Pages: _5
Please forward	
listed below.	

RESTORATION WORK FORCE MEMBERS INCLUDE:

Belt, Gina Berg, Catherine Fries, Carol Gibbons, Dave C. Slater/B. Hauser/J. Sullivan Bartels, Leslie/Lisa Thomas Miraglia, Rita

Morris, Byron Fay, Ginny Rice, Bud Spies, Bob Holbrook, Ken Wright, Bruce

HARD COPY TO FOLLOW $//\omega$

FAX SENT BY: Relecca

1/10/97

Federal Trustees State Trustees National Oceanic and Atmospheric Administration Alaska Department of Law

U.S. Department of Interior Alaska Department of Fish and Game U.S. Department of Agriculture Alaska Department of Environmental Conservation

05/1	5/97 16:53 🕿9	07 276 7178 EV Restora	tion	001
•		**************************************	RT ***	
	TX/RX NO.	4176		
	INCOMPLETE TX/RX			
	TRANSACTION OK	[09] 19075867589	JUNEAU OFFICE	
		[10] 19075867555	WOLFE-GIBBONS	
		[13] 19077896608	MORRIS-WRIGHT	
		[15] 2698918	CAROL FRIES	
		[16] 2672450	RITA MIRAGLIA	
,		[17] 2713992	KEN HOLBROOK	4
		[18] 2672464	SULLIVAN-SLATER	
		[19] 7863636	L. BARTELS	•
		[20] 7863350	C.BERG	
		[21] 2572517	B.RICE	
		[24] 2697652	DIANNE MUNSON	,
	· .	[31] 19074655070	BROWN-FAY	
,		[35] 15103737834	B.SPIES	
		[38] 2715827	G.BELT	,
	ERROR			

Exxon Valdez Oil Spill Trustee Council

645 G Street, Suite 401, Anchorage, AK 99501-3451 907/278-8012 fax: 907/276-7178

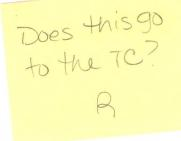


MEMORANDUM

TO: Trustee Council members

FROM: Molly McCapture Director

DATE: April 14, 1997



SUBJ: Public Comment on the Habitat Protection Program

Knowing of your interest in public comment on the Council's activities, I wanted to make you aware of several exceptional expressions of public support for certain proposed habitat acquisitions now in some phase of consideration.

Kenai Fjords: We have recently received, and continue to receive, a large number of cards and letters from all over the country expressing great appreciation for the Council's recent action on English Bay, together with an appeal for additional support for acquisition of Port Graham lands.

Afognak Island: The Restoration Office is also receiving a large number of post-cards (approximately 200 to date), the great majority of which are from Kodiak Island residents, expressing support for protection of lands on north Afognak Island.

Long Island (KAP 1058): For your information, please find enclosed a copy of a petition, received by the Restoration Office in support of the Long Island small parcel nomination.

Homer Spit/Beluga Slough (KEN 1060A-D, KEN 1061): Numerous letters and e-mail messages are being received in support of the proposed Homer Spit and Beluga Slough small parcel acquisitions.

As with other public comments, all the cards, letters and e-mail messages will be provided to the Trustee Council members at the next meeting. In the meantime, if you are interested in any of these materials, please let me know. David Kubiak, Mythos L____ editions Kodiak, F/V Mythos P.O. Box 2084 Kodiak, Alaska 99615 Tel: 1.907.486.5536 email: mythosdk@ptialaska.net

DECEIVED

Exxon Valdez Oil Spill Trustee Council 645 G Street Suite 401 Anchorage, Alaska 99501-3451 1.800.478.7745 email: ospic@muskox.alaska.edu

EXXON VALDEZ OIL SPILL TRUSTEE COUNCIL

March 23, 1997

Dear Trustees,

Here are the petitions I have passively (left in a coffee house, food store) gathered for you to encourage you to purchase Long Island (one of the harbor islands of Kodiak, Alaska) for preservation under your responsibility to compensate for damages that occurred to our coastline as a result of the Exxon Valdez Oil Spill of 1989.

I ran into the people from the Rain Forest Coalition here at ComFish in Kodiak yesterday, and I was struck by the difference in our approaches to this whole land acquisition matter. They are a big organization of various large groups involved in "green" ideologies, and those of us in favor of the purchase of Long Island are truly a "grass roots" collection of Kodiak residents who see Long Island as a local treasure to the Kodiak community for various recreational, archeological, historical, wildlife, and tourist uses. I know that the large parcel purchases are important for habitat. I am a commercial fisherman as well as a charter tour operator, and I know how very important those lands on northern Afognak are for fish and wildlife habitat. But let me remind you that most people will never see any real tangible benefit to those acquisitions...as important as they are...because it is cost prohibitive for them to afford a trip up there by boat or plane to visit these beautiful places. Long Island on the other hand is visited constantly by local residents for various recreational, archeological, historical, wildlife, and tourist uses and therefore gives the greatest political/popular value for the buck. The purchase of Long Island means that many people unable to ever visit northern Afognak or isolated Prince William Sound will regularly get to enjoy the wilderness value of Long Island. This as well as its high inherent value.

The archeological, historical, wildlife, recreational, and tourist resources related to Long Island make it a very worthy protection target. Please accept this as our strong united voice for inclusion of Long Island into purchases you make to preserve wild and valuable lands (damaged by the Exxon Valdez Spill) for the future of Alaska.

Sincerely

David Kubiak

Inclusions:

- Petitions for the Acquisition of Long Island, Kodiak, Alaska (434 signatures)
- Letter from Amy Steffian, Alutiiq Museum
- · Copy Kodiak Daily Mirror of Long Island story, Thursday, March 6, 1997 · Photo Stork at Christman 1997

215 Mission Road, Suite 101 Kodiak, Alaska 99615 (907)486-7004 (907)486-7048 Fax Email: alutiiq2@ptialaska.net

March 18, 1997

Mr. Dave Kubiak P.O. Box 2084 Kodiak, AK 99615

39074867048

Dear Dave,

13:29

03/18/97

Christine passed on your email message requesting a copy of my letter to Sue Jeffery regarding the prehistory of Long Island. Here's the information I shared with her. Let me know if you would like more details!

The AHRS- Alaska Heritage Resources Survey- which is a state maintained compendium of archaeological site information, lists six sites for Long Island. Three are from the historic period- (1) a Russian era brick kiln, (2) Ft. Tidball (WWII area), and (3) Benny Benson's grave! The other three are prehistoric sites with midden deposits characteristic of the past 2500 years of Alutiq History - from the Kachemak and Koniag cultural traditions. These are big deep deposits - up to 200 m long - that appear to represent permanent villages. At least two of these sites were badly damaged by earth moving activities during WWII, but archaeologist Donald Clark dug some test pits in the 1960s and found a variety objects which suggest that people were deep sea fishing and hunting sea mammals from these villages. To me, they appear to be bases of cold season activity. This fits with the types of resource that are available from Long Island.

As for the earliest date of occupation, we can probably assume that Long Island was habitable much earlier than 2500 years ago. There has never been a systematic archaeological survey of the harbor islands, but older materials (ca. 6500 years ago) do occur in the general vicinity. For example, I recently found a slate lance at the Blisky site on Near Island that appears to be from the earliest period of Kodiak prehistory - known as the Ocean Bay tradition.

I hope this information is helpful. Good luck with the EVOS Trustee Council.

Sincerely,

Amy Steffian Curator

The Alutiiq Museum is funded and governed by the members of the Alutiiq Heritage Foundation Afognak Native Corporation - Akhlok-Kaguyak, Incorporated – Kodiuk Area Native Association - Konlag, Incorporated Leisnoi, Incorporated – Old Harbor Native Corporation - Ouzinkie Native Corporation – Natives of Kodiak, Incorporated Ø001

consumption of Alaska

ara Belknap, program coor for the Alaska Seafood ng Institute, said tax breaks >e an inducement for proto test new markets.

ailers are looking for exew products that are quick y to fix," Belknap said: ed to become more maren as opposed to producven.''

lerry Mackie, D-Craig, has ed a similar bill to give tax oprocessors seeking to ditheir seafood products or e quality and production. te has provided incentives ind mining companies and do the same for the seadustry, the state's biggest er, he said.

tie's bill would make tax TAX BREAK, Page 3

k plans odiak

n mind.

se changes should be sublly complete in three said Gulley. ١Ŧ. er a separate contract, pricated units will be in for the credit union 'he added. "It should be y the end of May." addition of the Alaska 'ederal Credit Union is the third major change e has undergone during ear existence. derwent a remodel in nd a \$5.5 million, 20,000 oot expansion in 1993. a USA operated a branch ak back in 1989. Some sidents still have mortith the credit union.

have gotten a good reacm customers about the " said Gulley.

ka USA looks forward to a branch in Kodiak, and ially proud to be co-loth Safeway, which shares mitment to service, value venience," said William ardt, president. redit union is a not-fornancial cooperative with in 195,000 members and

\$1.7 billion.



Photo courtesy David Kubiak

Long Island, a pastoral setting of grassy slopes, wildflower meadows, Sitka Spruce forest and black rock cliffs, could become a public park if the Exxon Valdez Trustee Oil Spill Trustee Council buys it from Leisnoi.

Long Island-Group urges trustees to buy **Bv SUE JEFFREY**

Mirror Writer

Leisnoi wants to sell Long Island to the Exxon Valdez Oil Spill Trustee Council and at least 300 people in Kodiak applaud the idea.

David Kubiak launched a petition-signing campaign recently to encourage the council to purchase the island. So far, he has collected more than 300 signatures in two weeks at Harborside Coffee, Cactus Flats, Sutliff's and Withrow's clinic (the Kodiak Island Medical Associates.)

"I recently took a group of friends to Long Island. We contemplated that Long Island belongs to Leisnoi and what a shame it would be to see the island logged or developed," Kubiak says.

"The island is a high priority public recreation area, a favorite spot for people in Kodiak to get away, because most of the time the weather allows people to scoot over to the island. You have to go-around Spruce Cape and Cape Chiniak to get to other off-road areas."

Leisnoi asked the EVOS Council in November to consider purchasing Long Island, saying it is an area that has many of the damaged resources and services be-

ing sought for restoration. Kodiak resident Hank Eaton, who served on the Alaska Federation of Natives from 1970-75, opposes the sale, however.

They're supposed to be the protectors of the land for the children and their children's children," said-Eaton, a member of the Ouzinkie Native Corp.

"We worked hard during the and claims settlement to get land for us and for future generations, not for somebody to sit at a desk and put a price on it. Now they're undoing everything."

Indeed, Long Island is a treasure, home to a variety of land and marine animals, some of them on the threatened species list and others considered at risk due to the oil spill. The four-mile long island is covered with a forest of Sitka Spruce which provides habitat for deer, beaver, fox, rabbits, land otter, squirrel, weasel, a few cattle, numerous song bird species, bald eagles, northern goshawks and marbled murrelets.

Rainbow trout, land-locked silver salmon and Dolly Varden swim in its lakes. A dense population of harbor seals dwell in its coastal waters and 50 to 75 resident Steller sea lions inhabit the rocky outcroppings on its northeastern shore.

The Department of Natural Resources says islets in Cook Bay, served WWII site in Kodiak and northwestern shore of Long Island, provide seabird rookeries for more than 2,000 birds including the only Kodiak breeding site for the rhinoceros auklet.

But Long Island is much more than a wildlife sanctuary. When the DNR report describes the terrain, the island sounds more like a scene from a fairytale: 11-21

"The pastoral setting of Long Island is rich in scenic beauty. The grassy slopes, black rock cliffs, brilliant wildlife flowers and quiet secluded lakes...is contrasted by the open exposure of Long Island to the pounding surf."

Ironically, the park-like island has also served as a commercial hub and a military site throughout - ing public comments. its history. The island supported several Native village sites before contact with the Russians in the 1700s. During the 1800s the Rus-

sian American Company ran a brick-making operation at a site on Long Island, which is on the National Register of Historic Places.

A century later, the U.S. Army used Long Island as a coastal defense site called Fort Tidball during WWII.

"It was similar to Fort Abercrombie and the defense site at Chiniak, all three of which served as outposts for Fort Greeley at the Buskin River," said Claire Holland, district ranger for Alaska State Parks Kodiak.

"It had gun emplacements with two six-inch guns and a radar receiving station, the radar tower which is still intact. Troops lived in quonset huts located around a main mess hall with shower and laundry facilities. The quonset huts and bunks are still there. Long Island is the most well-prean all-weather harbor on the possibly the most intact coastaldefense site in Alaska."

The Army Corp of Engineers will clean up Long Island and other WWII sites in Kodiak this summer, Holland says.

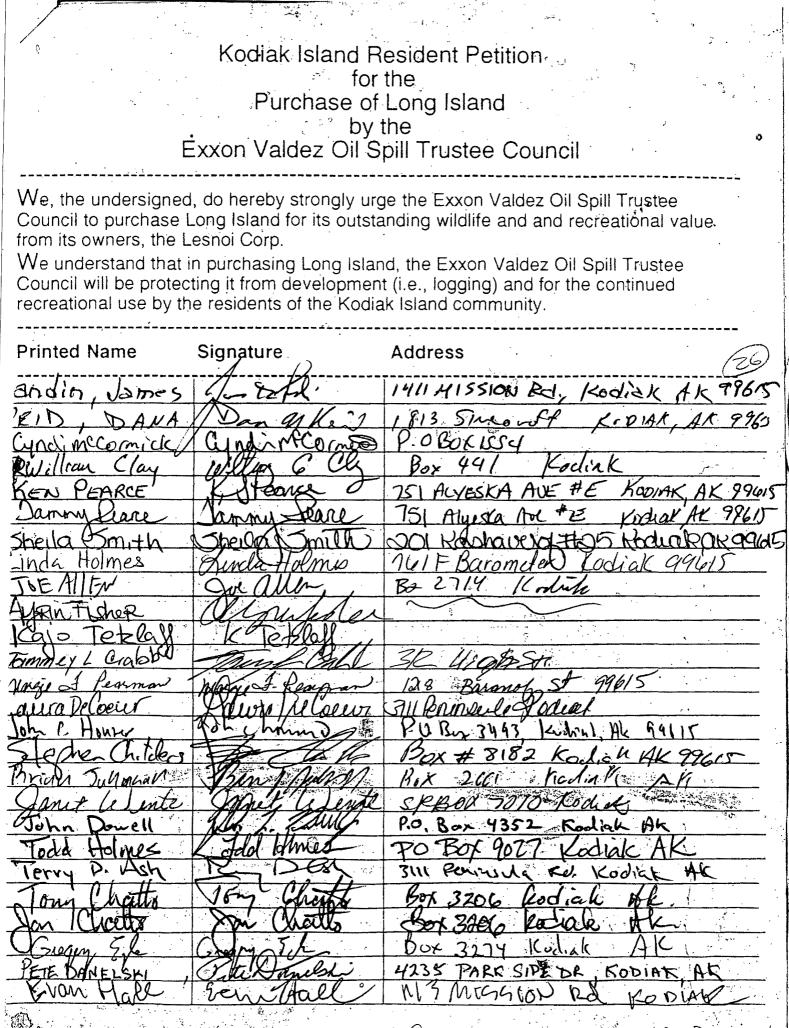
Using established evaluation criteria, the EVOS Trustee Council currently ranks Long Island "moderate" and is considering it for acquisition. Kubiak, who has been enjoying Long Island since 1966, hopes people who also consider Long Island a treasure, will contact the EVOS Trustee Council using one of the following methods:

 ospic@muskox.alaska.edu for email messages.

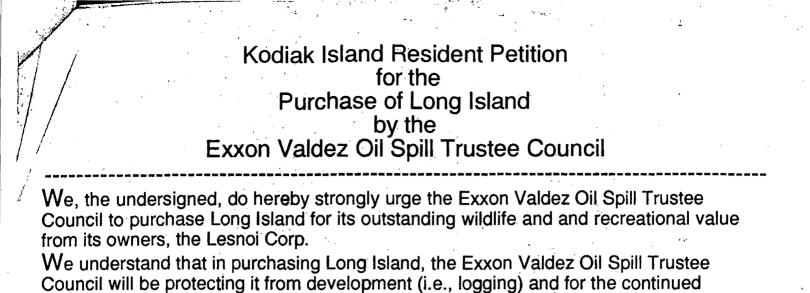
1-800-478-7745 for record-

• EVOS Trustee Council, 645 G St., Suite 401, Anchorage, AK 99501-3451 for writing and sending photos.

More info- on Counter Kculak Island Resident Petilin n for the Purchase of Long Island by the Exxon Valdez Oil Spill Trustee Council We, the undersigned, do hereby strongly urge the Exxon Valdez Oil Spill Trustee Council to purchase Long Island for its outstanding wildlife and and recreational value from its owners, the Lesnoi Corp. We understand that in purchasing Long Island, the Exxon Valdez Oil Spill Trustee Council will be protecting it from development (i.e., logging) and for the continued recreational use by the residents of the Kodiak Island community. **Printed Name** Signature Address B07316) Kodiak Ale 99615 NINMA 3 Cordey Tleam Vell'Wither 60x 1836 Kodian AK 99615 Till (. 4) Henbicrob Dawn. Kadiak, AK, 99615 Box 1912 DOY 690; KODIAK Leglee Zeloof 0000 Sidis LSEN Kx 45. P.U. Box 3373 Kodiak MAM +Flischeth Radiak AK 8/25 94615 revest M. Scheidlen chulle Shipley Allt 11371 S. AUSSIANCA OBENTC, PFUTZENREUYE 1711 MILL BAY RD NODIAN Talenus the Tanolar ?? Romal State Todas FOOL DX. - Kodiak, AK 1050 MOOXSN KOLAK. Jaun Munder JANNA MUKN RUSSIAN (R, RD, KODIAK AT SSIA 11106 DOUGLAS HOLEN Jebarsh kinde 11106 S. RUSSIAN (R.RD KODIAK AK 4961 DEARAH GODDELL Dan P.O. BAX 363Z Kodiak Aaron Davis Kodiak AK 99615 Box 5589 Chimak Elizabeth Ode Tania Silva ua N. N. T. 135V751 Kodiak , the Kodiuk 94410 BOX.3849 tinte AK cp Center St Suide 315 -360 Kodia Kpt 9 1.Ston n Box 648 Kodiak PONNA ERICKSON AV 9961 JACLYN MANZIONE Lodial 99615 arcine 526 asland Take Rd. -arni Dallis Kaclipk TN JAK 319 KODIAK, AK 99615 nise Oher E COHEN P.O. BOXI Arti 412 COPE Konjan 52 9961 Thullis Offic Smith PO Box 284 T. (An Smits KOWINK 99615 NICH Sand POBOX 1223 Kodiak A4 9461 Wodeel AM 2961 1422 Repanal S Otto How Kober TO PICKIP PLTI (3) 481-4.CZI PIFASE PALL DAJE KUBIAK

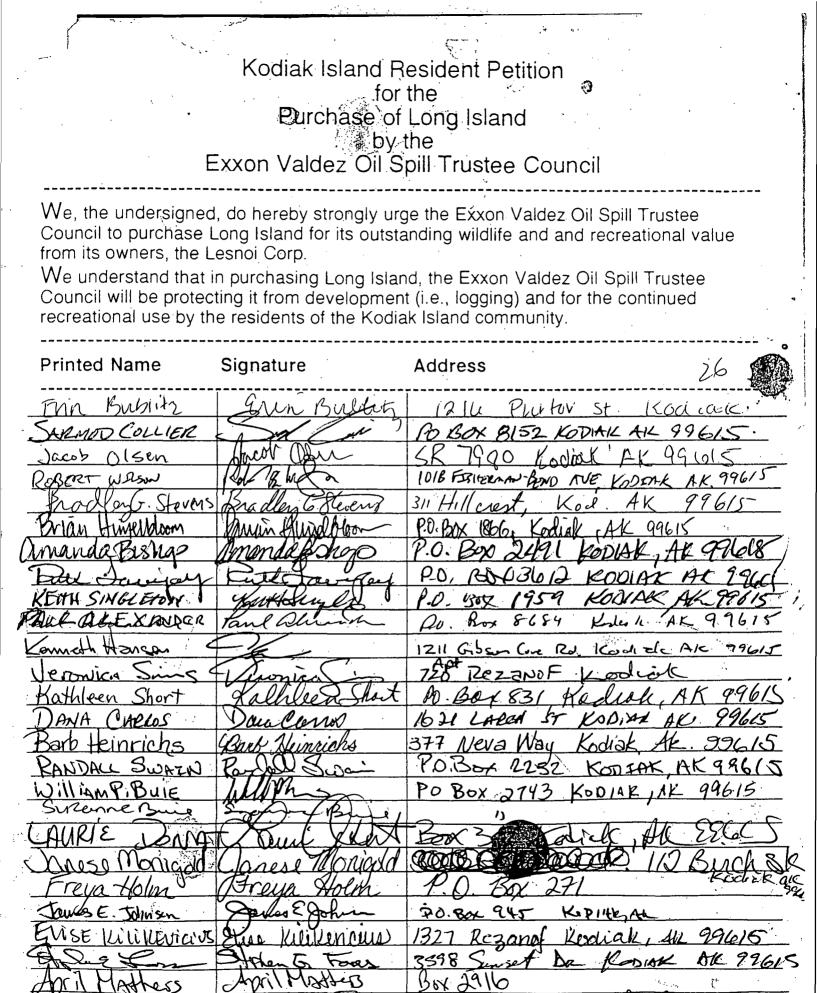


PIEASF MAIL DANF KOBIAK @ 491-5 CRIE TO PICKUP PLTITIONE



recreational use by the residents of the Kodiak Island community.

26 Address **Printed Name** Signature 218 Madsen VNA DSS (Pn 2.200 99615 PO Boy 1654 Kodi Ak AK Inlia Sil. OBN 386 ester SOX 373 UX 1852 P.O. Rodiot. Brodhour Alaska 9961 #40 KODIAK 99615 1222 SELIEF JOHN ATEMAN K99610 BOY 220Y Neucomer HAR P.O. BOX 8076 YODIAIC ł ·R ERNIG SALAS 3425 HARLEQUIN 79615 1. Box #123 Aic . 99615 \$09 mission Rd Kichard MarIntos Kadia Judith Phillips Chruia 10 35.5 MISSIN RU.BOX 3612 ROVOUDREUI TOM LUDTSOU POR 228 KIDIAK Guy C. 996 AS Uni Cof AK 99615 ANDA (II) S C. 500 A Decision St. ø 131 ELISSA ESKRIDU 11210 21 101 KN PRT ZIMMER Ber 1582. tall AO ANIAL 9961 1524 Ratanof



17 Smith Deggy Smith Box 1863 Korlinh 4h

PIEASE CALL DAILE KUBIAK (JUSE- CCRI TO PICKUP PLTITIONE)

Me Kodiak Island Resident Petition for the P Purchase of Long Island by the Exxon Valdez Oil Spill Trustee Council We, the undersigned, do hereby strongly urge the Exxon Valdez Oil Spill Trustee Council to purchase Long Island for its outstanding wildlife and and recreational value from its owners, the Lesnoi Corp. We understand that in purchasing Long Island, the Exxon Valdez Oil Spill Trustee Council will be protecting it from development (i.e., logging) and for the continued recreational use by the residents of the Kodiak Island community. Printed Name Signature Address Susan Baker Box 5575 Chiniak, AK 99/615 LOUM Rabia 12 991.15 Shawn Parker Kudiak POBON 191 AK. 761 alin Elles Graha 1122 Mission Rd Torrie Dass $\sim \sim$ 520 Coolun St nichael Mass 520 hodiak at Angie, Albin nAPI. 4063 Rezanof O 132× 368 - 3112 WA leanne MBennett Carine m AWN MURRAY 99615 BOX 571 T.O., BOX 2523 Mali Aloin 961S Rodiak. 418 Ar 99615 E Farbes Mill Ban DA athy Duprer Missim 1727 9965 DONNIe-Di <1INAH Call 620 ndiak AK 99615 Iarch THOMPSON Box 567 KADIAE 99619-0807 POBOX Calver 190.800 KODIATE AT Irainia E. Shank mils 415 Woodland Duie Kodeak at galo 15 Bry 7109 Kg 95619 Russ I Gredel Ta h AG ulito 12 3109 FAL ATKO Roclut BILL DATEN KCDUAR Ner 60 JULIE MAIER ap Marer 1814 Larch St AL KODIAR, AK 996 (5 mort larch ST Kodiak AL 99615 Hilmar Maier 1014 Susan Kathleen Short host 99615 3406 Putin 1 XANY 9615 enee NX 41AU 0000 KA cm011 LI901 2015 BOX 2974 agin 1.0. Pox 820 ALORIE. 1ELL

We, the undersigned, do hereby strongly urge the Exxon Valdez Oil Spill Trustee Council to purchase Long Island for its outstanding wildlife and and recreational value from its owners, the Lesnoi Corp.

Printed Name	Signature	Address (23)
Debbie Marlar	Achtic Martin	3587 Spruce Carle Rd Koliall
Kathy Drabek	Kather Jubek	319 Maple Avenue, Kodick AK 99615
LON A. White	Latter	Box 8845 Frodiate Att. 99615
Robert CASEY	Febret Com	BOX GXG KOTJAK AK 95615
KENRUCH	Sen Finen	BOX 233 KODIAK, AK STEIT
R.M. Ross	5 cms loss	IZIS MADSEN, KODIAKAK 99615
JANE BURRIS	Jamo Puepos	PO. Box 2202, Kodenk, AK 99615
CHRISTINE HOLLAND	Aristin Holland	P.D. BOX 60B KODIAK Ar FIGIS
BRHAAN WADDEll	Buchand Wouldell	1.0 Box 2808 Koninia AK 9961.5
RASMUS ANDERSON		P.O. Box 2793 - Kodia K. AK 99615
LUDGER DOCHTERMM		P.O. BOX 714 KODIMAN, 99615
Andre NAULT	andre Mault	P.O. BOX 922 Kodiak alk 99615
FHELEP J. BECKER	flip let	Box 2163 KODAL AL 99615
DEABERT BRODDWAY	Dellet Biggeny	Bax 447 KongKAK1 99615
A ARWIN KENNELIN	A comfluents	Poison 1852 Godin 99615
KRISTIAN JOHNSON	Westing Juser	GEN. REL. KUPHIK 99615
Jeff Rasker	aff Jack-	BOX 436 Kodiak, AK 99615
Emilia Anderson	0	1515-B. MISSION, Kodiak, AK 99615
James E. Johnson	James E Johnson	1213 Lanh St. 22 Kodide al 99615
CHAZ GLAGOLICH	A Allaylul	1370 MOUNTAIN VIEW, KODIAK, AK. 9960
CHRIS WOIFSTURM	Um Ulaffahrens	P.O BUY 0555 KODIAK AK 99(05
Ken Adams	Sen alamo	PO Box B688 Kodiak AK 99615
RAYMONDE. SLAGLE	Kaymon Vale	BOX 2424 KODJAK, AK 99615
· · · · · · · · · · · · · · · · · · ·	~	
·		

We, the undersigned, do hereby strongly urge the Exxon Valdez Oil Spill Trustee Council to purchase Long Island for its outstanding wildlife and and recreational value from its owners, the Lesnoi Corp.

Printed Name	Signature	Address
Manetta, Auers	Majurth Man	1522 Missim Road # 4 Kodiak AK "
Emily StatER	mlyXilter	ROBCA 2423 Kodiak AK 99615-
HRISTOPHER F. AG	A Clike Dolunt'shy	Box 3750 KOBIAR AK
MARTIN F EATON	Marth Flato	Box 2609 Kopiah Ahr
Glen I. EATON	My lift	Box 2609 Kadiak AK 99615
KENNETHE. NEWMAN	Level peor	1424 MISSIAN RO. KOULAK, AK49615
Endy Eaton	aught Fatin	Box 2609 Kodlink AK 99615
Bill Swepringen	Bill Sinenjo	Bat 2/49. North All 74615
Mitch Hull -	4.5 Hull	Pox 1068 KODIAK, AK S96)S
John MODON	John ludd	1116 BRENOL, KUDISK AR 99615
Deginna Leitheisen	W. Seitherry	752 ALYESKA Apt. C. KODIAK, AK 99 615
mlody fehl	moutine	2692 Jonce Cape Kd. Apt. 1 Box 2
Candy Falstko	Gandy Falatto	Bx 3109 Kodiak ak 99415
Joseph P. Metzler	brigh (mit	745 A. N. Alfreska Kaliak AK 99615
Monis Marine	Maris Marini	MO. BOX Z46, RODIAK, AK 99615,
	Kim Conglin	Box 1948 Kotink AK 99615
Meghan Simpler	Meghan Dimple	Box 465 Kaliak, 9k 99615
SAKI ELLIS	Megver Acrip	Boy 2841 Kodiok, AK 99615
Dona 12mm & mas	A China Cons	Box 115 ? Kochak. ak 99615
Mekaela Mahoney	Meknela Mahorey	1717 Mission Rd. Kodiak, AK 99615
hush / hush / eg	a warren 7 we cively	
**** ***********		
• • • • • • • • • • • • • • • • • • •		
······	- The second	a., ya za

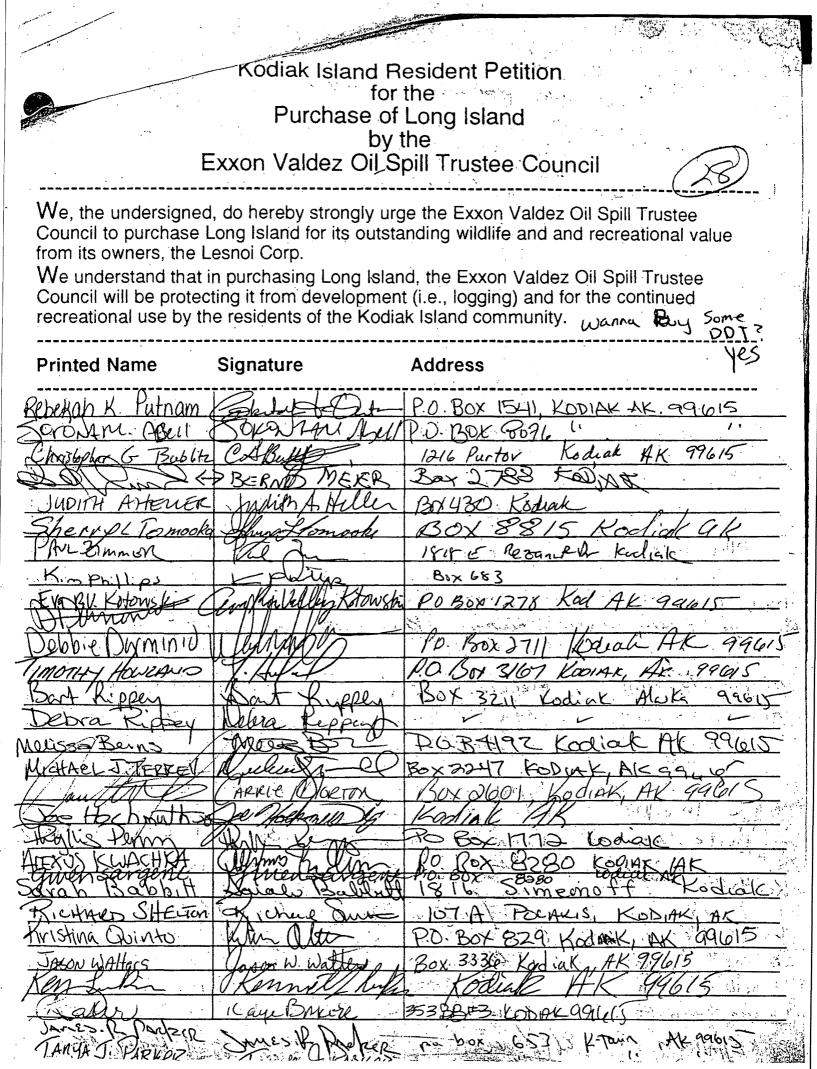
Cont.) 1215 Madsen, Rodiale 9945 Jennifer L. Gadd Jennife, Lordel Amentitore Pox 8746 Kodiak AK April G. Zaktoren John F. Bennett Com F Sent Box 368 KodakAK Mand Kupich Mary Jane Krajnak Box 606, KodicKAR favet afell Janet Arell Box 3895 Kodizt Andrew Devries A Deves Kedrek 1200 3513 Margaret C. O'Leary margaret Obgy Box 3614 Kodrak Ron Squibb Conald Spuilt Box 3904 Kodiak John W.Pruitt Bun W. Puitt Box 2272 Kodrak Lawrence E. Ellsubrith Baunence C. Ellsuk 1418 E. Regaraf Dr. Kadiak Allan R. Thiefen allan K Thuchin Box 329 Kiduje Patrick BHolnes Parish 5 Hohn Box 2651 Kodich Patricia D. Holmer Parent Holmer Box 3816 Jody Sti DEC Kodina

1 30

We, the undersigned, do hereby strongly urge the Exxon Valdez Oil Spill Trustee Council to purchase Long Island for its outstanding wildlife and and recreational value from its owners, the Lesnoi Corp.

Printed Name	Signature	Address
William C. Hucken	All the	3224 Wood 4. WHYLD RODING AIC
ARUN LRENNELMI	1 com Remain	POBOR 1852 KODIAK 99615
CHRIS-PMAGNUSEN	Chris PMogumen	- Box 516 Koorik AK. 99615-
SEN BALLENGER	Jan Jollarge	Box 126 POQUALLAL FEGIS
Tugh R Wisner	High Mean	Box 2783 Lodiak At 99615
Steven W. Russell	Stand WRussell	3152 Woody My Loop Kodak AK 99415
a fack & Hubsey	The for Dyelang	1910 Reganot Kodiak 99615
Jenny T. Bussell	G-JKissur"	RO, Box 3105 Kodist 99615
JAYNE JOY	Jourse Jenny	P.O.Box 495 Kodiak 49415
John H. KEFI	John H. Keff	P.D. BOX 1564 KODIAK AK. 99615
Louis P Folson	Values Jolson	667 Parterson way Rodiak FR
BUREN A PIERCE	All	Po Box 2408 Vodinal
Mancypherre	Ast gon	PURAX 3232 CONJAK AL
PAULA IK, HAIJSIEN	John Mann	Pio. Box 463 Kod, Alc, 99615
10M EMERSON	long you	P.U. Box 3907 Rip DK 99115 821-B Late LAWise CT. Kaddak Ak-
C.J. Ballard Lower worthers	() Ballary	
RAND FEISENHAUER	Jomie Wulter	P.O. BOX 1755 KODIAL AKGALIS P.O. BOX 1705 KODIAK AK. 99615
JAMES K. DAVIS	Accel And	PO BOX 4001 Kodick, AK 99615
Jake Castong hay	Rate Casterian	PO BOX 2966 Kodigt AK 99615
Tim Geer	Anna	724D AUYESKA KONIAK "
Nick Troxell	Mr. R Morell	Box 3510 Kodiak AK 99615
Sally Troxell	Sally hould	
Bill Spincer	BILL SPENCER	Box 3510 Kodiak HK 99615 Box 1672 Kooliak HK 99615
We= Mcdrow	Mes Reduste	Box 8983 Kodiak, AK 92615
Michael S Ensley	Will & Rul	Box 3114 Kodiak, At 996151
, , , , , , , , , , , , , , , , , , , ,		

MARLY'S MAGNUSERY M. Mugnucen Box 516 KODIAK. AK. 99615 Box 1928 Kodeal, AL 29615 Sharol ALEBECHUK A. Debechul Susan Russell Susan K Russell 3152 Woody Way 10, Kodeax AK Box 2065 Kodiak AK. José Londenos Box 2,14 KodiAK AK 9815 Somes Mothicor . I Multu 736-13 ALYESKA AR RODIK M NA HORNE 450 Teal Way; Kediak tim Kunsmille prastone JANA HORNE Jessie Campbell Jessie campbell Box/09/ Kodjak Lachlethonda'l Box 784 Kaleak 99615 achel Hrondak box 8346 Kodiale VETT C. RILBY KELOTNAULE. 7530 W ALJOSKA ILODATI Cardyn M Kelly Corolyn M Kelly Box 8518 Kodiak Box 2532 Kaclisch James E Johnes Million Mauron 100 000 315 LADER MUL HAYEL Megan Mallou P-0. Bax 3232 KellyCitler 66 Box 8155 Nontaña Let-THOMAS WISCHER BOX 202 Umas Wilder Robert J. Walton POBOX 9057 Kodiak, AK, Myran Maki · 2766 Thurston Lin Kodiala FRANCES KEISON Trances Kelso Buy 4, Ouzinkie 196 RESORRE140 72 HillSIDE. R. D. PORK8/03 ori Colemon Lain Cleman Box 3563 Kodisk and The BAROMETER F KODIAK 990,5 EASNERTH Howies Tomath. racy course P.D. Box 578 lodial Mary Raia 80x 4226 Kopian KURT KRAMPR. UL 7610 Borongter, Kodiak Jane Hassileu ana 653 K-Tann xod any AK 9961



- : A . Add POBox 1872 Kodiale AK Pro rent L Watterns All Schneider P.U. Dox 311 Kodik AK, 9965 Eric S. Schwader P.O. SapSSTO CHINIAK AK 89615 Dork little Depread Walter Chiniak 99615 P.O.Box 5590 Vincent a. Walas Kodiak A/K 94615 VINCENT A. WALSER Box 9040 Angelu Smello Angle Smoldon Judyn4. Joice Box 3736 BAyesta "Kodrak, Ak Jelig Box 2721 Spottimed FMANS BOX 319 Lincie Kator Judy Mullican Unaselig enohunta & Than POBy 4443 (Muly An O Christign Hoer 1210 Mission Rd, 717E Regard Rd Kedust Sharon R. Horn Evely N WISZINCKAS Sharon Ritton F.O. BOX411 Kodney HICKOH Vour 11/200 P. O. Box 0/96 Natasha M. Berestor Vatasha M. Berestoff PO Box 1379 KODVAK Sally XAT Sally Smith BOYZZSY KODINK Sure Schoelle 2674 TURINER LIN #264 1500. BRUCE SCHACTLER Gernie & Harmell POB190886 Kedich 99619 JAMES J HAMMERLE Don Lendardo DANI LANDANDO 1820 Larch St. 02 Kodiak Megaera Opheim Megaera TOphim P.D. Box 355 Kok MK Ha c Kh Alan C. Kyden P.O. Box 44 Old Harbor, AF Cynother Bens Cynthia Berns Motor M. PO Box 4055, Kodich Matt Malpull Box ICI Carsen Bay Vermin Carlon DENNIS CARLSEN 1320 malse Are Kat K. fr Keith R' Sensen Box 323 Kodiak HK Aller Jel Bulber Ung Broclama 1217 Reyard Kodiak, AK Jessica Le Srive Jessica LeGrue 914 Morsheim 482 Teal Way Kodiak; Muchule Unnot Michelle Unroh Furna Havo Laura Hanson 482 Tree Wy Kodrall AK 18 Jaur Provision Crik F. LLANSON

We, the undersigned, do hereby strongly urge the Exxon Valdez Oil Spill Trustee Council to purchase Long Island for its outstanding wildlife and and recreational value from its owners, the Lesnoi Corp.

Printed Name Address Signature endykeplinge POBOX 137° odisk 99615 99615 $\mathbf{I}_{1/\Delta,n()}$ 7.394 (m) McCarth 99615 1819 TEL:5 ZNIT CONIAK 991015 GANO Pr. Pex 2411x KIOLOI 1720 AK 996 wich o dias 99615 8514 RAIG BAKER Kox. KODIAK, AK Best MANEREDI 8817 11 11 2772 hodiak AK 99615 Box 8932 noghe 2726 da Wet Stairo Prz 117 COX NILMA 509 805 B Pt Shonman KOdiat 605 vnNBills KOD SHEAMAN R.U. Box 2695 LIKK. Fields P.O. Box 3632 Pennipatoh 3598 Harvorth meth inset PO BOX 1323 - 99.61 MYRICK Kodiak ediat AR. KARNOC Box 4035 KUBIAK B Ud- 100 PLEASE CALL DAJE

Exa Ve, the undersigned, de jouncil to purchase Lon om its owners, the Lesr Ve understand that in p jouncil will be protecting ecreational use by the re Printed Name Signature $\frac{484}{2000} = \frac{827}{2000} = \frac{100}{2000} = \frac{100}$	fo Purchase o by con Valdez Oil S o hereby strongly u g Island for its outs noi Corp. urchasing Long Isla g it from developme esidents of the Kod	Resident Petition or the of Long Island y the Spill Trustee Counciland, the Exxon Valdez Oil Spill Trustee standing wildlife and and recreational valueand, the Exxon Valdez Oil Spill Trustee ent (i.e., logging) and for the continued liak Island community.Address $Box izzi I Ko DIMK MK 97615$ $Ko Z iz i Ko DIMK MK 97615$ $I897 C sf apt 18 Kodiak$ $Box 1287 C m$ $Both tholeship MBox 8532 Faliak3314 Woode Way Loop$
Ve, the undersigned, de ouncil to purchase Lon om its owners, the Lesr Ve understand that in p ouncil will be protecting ecreational use by the re rinted Name Signature in the Name Signature in the Reterious of the Reterious of phelorenson of phe	Purchase o by con Valdez Oil S o hereby strongly u g Island for its outs noi Corp. urchasing Long Isla it from developme esidents of the Kod gnature	of Long Island γ the Spill Trustee Council arge the Exxon Valdez Oil Spill Trustee standing wildlife and and recreational value and, the Exxon Valdez Oil Spill Trustee ent (i.e., logging) and for the continued liak Island community. Address Fox izzi Ko DiA(K, Af(K, P961S)) I897 L sf apt 18 Kodiwk Box 2610 Kodia K Box 2165 Cim BOLH thopShtum Box 853 Kadiak
Ve, the undersigned, de jouncil to purchase Long om its owners, the Lesr Ve understand that in p jouncil will be protecting ecreational use by the re inted Name Signature inted Name Signature inter Reterson of his Burllos philip Mort Java Belling inter Signature Java Belling Signature Java Belling Signature S	by con Valdez Oil S o hereby strongly u g Island for its outs noi Corp. urchasing Long Isla it from developme esidents of the Kod gnature	y the Spill Trustee Council arge the Exxon Valdez Oil Spill Trustee standing wildlife and and recreational value and, the Exxon Valdez Oil Spill Trustee ent (i.e., logging) and for the continued liak Island community. Address $B_{0} \times 1221$ Ko DIAK AK 99615 $I_{0} \times 1221$ Ko DIAK AK 99615 $I_{0} \times 1251$ Ko DIAK AK 99615 $I_{0} \times 1251$ C M $B_{0} \times 1251$ C M
Ve, the undersigned, de jouncil to purchase Long om its owners, the Lesn Ve understand that in p jouncil will be protecting ecreational use by the re Printed Name Signature Inter Reterson of the Thomas of photophose of ph	con Valdez Oil S o hereby strongly u g Island for its outs noi Corp. urchasing Long Isla it from developme esidents of the Kod gnature	Spill Trustee Council arge the Exxon Valdez Oil Spill Trustee standing wildlife and and recreational value and, the Exxon Valdez Oil Spill Trustee ent (i.e., logging) and for the continued liak Island community. Address $B_0 \times 1221$ Ko DIAK AfC 99615 I897 C st gpt 18 Kodiuk $B_0 \times 2610$ Kodia K Ext 2167 C M EDI4 tHOP54tcM $B_0 \times 853$ Kodiak
iouncil to purchase Lon om its owners, the Lesr Ne understand that in p iouncil will be protecting ecreational use by the re inted Name Signature inter Reterson in the fricters in philos Buillos philos Buillos philos Boucher inter Boucher i	g Island for its outs noi Corp. urchasing Long Isla it from developme esidents of the Kod gnature	tanding wildlife and and recreational value and, the Exxon Valdez Oil Spill Trustee ent (i.e., logging) and for the continued liak Island community. Address $B_{0} \times 1221$ Ko DIA(K, A/K 99615 1897 C st got 18 Kodiwk $B_{0} \times 2610$ Kodig, K Box 21851 Cim BOL4 tHOPSHEM Box 8532 Kodigk
Ve understand that in p ouncil will be protecting ecreational use by the re rinted Name Sig RY C PETERSON W Carl Thomas The Frices Phelorenson Phelorenson Phile Prices Muluy hort Day Bellips Muluy hort Day Bellips	urchasing Long Isla it from developme esidents of the Kod gnature	ent (i.e., logging) and for the continued liak Island community. Address $B_0 \times 1221$ Ko DIA(K AFK 9961S I897 C ST apt 18 Kodiuk $B_0 \times 2610$ Kodia K $B_0 \times 2610$ Kodia K Both 2187 C M Both 2187 C M
1R4 C PETERSON 4 Corle Thomas The Friccers Jenelorenson Brign Bovener Thilly Short Jang Bellips Mu amphage Selie Swith Sphen Pune	An Butthe Miller Miller Biller	Box 1221 KODIAK, AK. 99615 1897 Est got 18 Kodiwk Box 2610 Kodia K But 21857 Cim BOL4 THORSHELM Box 8532 Kodiak
Lork Thomas oha Burtlor Dire Friccors Jenelorenson Brign Borener Thirly Short Jayo Belling Mul mahay Seli E mith Sphun Purne	An Butthe Me Som	1897 L st got 18 / colink Box 2610 Kodia K Box 2187 Cim BOL4 THORSHELM Box 8532 Fodiak
Show Burtlor Dike Frickers Jenelorenson Brign Borener Anilyshort Jang Belling Munghay Seliz Suith Span Page	2= Ben	Box 2610 Kocligik Box 21857 CIM BOL4 THORSHELM Box 8532 Fodiak
Mike Frickers Jenel Orenson Brign Borener Jhulus hort Jang Belling Mulanghay Estis suith	2= Ben	BUX 21857 CIM BOLY THORSHELM BOX 853C Kodiak
Jenelorenson Brign Borener Jhulushort Dave Bellips nu comphase Selie suith Sprun Purpe	2= Ben	BOLY THORSHELM Box 853C Kodiak
Brign Borener (AhuiluyShort) and Bellips in Comphan Selie Smith Splan Page	2= Ben	Box 8532 Kadiak
A hulus hort) and Belling in Comphan Selie Smith Splan Curre	highey Sharl	
Jang Belling in Comphan Seliz Suith Syrum Curre	- X/ / //	
Seliz Swith	MyKSK2	468 Cilly Drive Dealit
Splite Smith Splite Smith Splite Splite Splite Splite Doi: nld Fox 15	il Kin	1390 Busen River Ro. Konigie
Spran Purne A Henry Hagemere Doined Fox 15	Juli Sunt	2504 N. Alxesha Kadiak
Henry Hagemere Downld Fox 15	lujan Payne	PU, BUT 1903, KUPINK, AK 99615
Vorald Fox B	Henny Argon	P. 2. Box 2750 Kodink 4K9965
	rephyte	H Buy 2971 Koliuk
XMRIXMMC 2	MSQuie_	BOX 8854 KODIRE
Lapey How (Acly Berns	Dox LG Kodiak
you wlack	Jan Black	Box 1912 Hisdiah
hdip P. Churrante 1	ADPNILER	Drow Child Line 1/ all
gaindle k	ATTANY JUL	1417- MAN MAR A - 410 1/ 1/ 1
SEA HADINGER (1)	en vondergen	N= N/4 PINOS WAY NOZ
N	U .	
	.	
		····
		the second se

Kodiak-Island Resident Petition for the Purchase of Long Island by the Exxon Valdez Oil Spill Trustee Council We, the undersigned, do hereby strongly urge the Exxon Valdez Oil Spill Trustee Council to purchase Long Island for its outstanding wildlife and and recreational value from its owners, the Lesnoi Corp.

Printed Name Signature Address 7.DC N. ACHESKA ROWNIE L. TREMAIN KODIAK AL . NRKYER maldel 214 wilder (Kol) ak AK. Box 8397 Kodrak, Ak 11.)e// AK 69 Kodiak GOZYNA ST. Steal Cindos Cordial 1029 A ALLEA Unesi lard n (PS)_ 10 1 326 ew 906 TR Canto LOG B Polans ω Dox 3224 STEPHANIE LUNDQUIST 3233 Viewcreat Kodiak Kindama Kaliak Ak 1218 Selief LA #17 NDA HARTLE 99615 Chao DBrou 1428 YANON SKY CODIAL Koniar CARROS 1621 APCH ARROS Nall 1621 LARCH Jeffrey S. COWAN HATS. CO 200-C ALBATROSS AVE. KODIAK PUBINO BOLES SET BLAKE I DUISE DRIVE KOPITY VERDA KONING CHINAK, AL 99615 MILE 37.2 CHINIAK HWY homas WWOKOFF Mangeo W (2) Note 296 Beaver Lake Loop Agad. Kaliuk 13022554 Aslan BOX 2009 (Ja jak 2009 k-dial1 ichae lar POBERT FRANCESCAKENGENITH P.O. 361 KODIAK brennan ł٨ CECA Frox 2230 Kehry Kaluk 10 Box 44/2 -dod 1 Chm Conai 1200 PO Rnx 4462 PO BOX 3364 Tri Tod'a PLEASE CALL DAVE KUBIAK ROL 486-5536 TO PLAN IP PLANTIN

Kodiak Island Resident Petition for the Purchase of Long Island by the Exxon Valdez Oil Spill Trustee Council We, the undersigned, do hereby strongly urge the Exxon Valdez Oil Spill Trustee Council to purchase Long Island for its outstanding wildlife and and recreational value from its owners, the Lesnoi Corp. We understand that in purchasing Long Island, the Exxon Valdez Oil Spill Trustee Council will be protecting it from development (i.e., logging) and for the continued recreational use by the residents of the Kodiak Island community. **Printed Name** Address Signature WR LODIAL NDROW DANIO J. 187 ADOF lan Ryden P.G. Box Kodiak 356 Deniiji , A Nalerie Tilito 101 Kidial PORAY Gre Alla 04 TUN +D/An Kab Cer 3 ALL 9961 Box ODINO KodiAR AR dox 8533 91615 maus JOSEPH P. MCCHETY 9.46.5 Box 86 12 TACKIE DAVIS 1325 Laven St. Kodiak 99615 Wis Porez BX ZIN KODIAK 99615 AK 991015 Rochel Bishop Schipil chiel Fallon 3305 Woody Way LD 308. Shahofka Circle, Kodiak AK 99/615 Sharon Fish Matt Kenti KK. Kodrak A 323) Arctic Tean Anne (Diver VAO (VAM PO Box 3751 Kocliak AK 99615 Avei E Konne P.J. Box 4185 1 JAMES KASNER 721 LAxch St #8 KodiAK. 99615 Amis B. asi C PETER SOL ICODIAL C BOY 122 FAR Kodrale Apr 29615-Loeven Loe Chickenst ate. KK. SR2055 Marmoj Dr KODIPX AIL 99415 SUNDEWA KODIAK AK 22605 Box 330 0 Box 3 13 F P.O. BOX 8594 Karlin 1338 DAULE KUBIAK (2) 486-5536 TO PICK UP PLTITIONE PLEASE CALL

We, the undersigned, do hereby strongly urge the Exxon Valdez Oil Spill Trustee Council to purchase Long Island for its outstanding wildlife and and recreational value from its owners, the Lesnoi Corp.

We understand that in purchasing Long Island, the Exxon Valdez Oil Spill Trustee Council will be protecting it from development (i.e., logging) and for the continued recreational use by the residents of the Kodiak Island community.

Printed Name	Signature	Address
Judy Lucas	Jundy huchs	Bax 5630 Chiniak
Chuck McWethy	Chuck Welliely	527 Leta Rd.
Helen WOLKOFF	Stele Weeks	3081 SPRUCE Eipe RD
Dan McFarlAnd	Don mifal	1002 Po Box
A DeViles	hadding	Jox 3513
Giwa Huler	Har	542187
ABWIN BRENNAN	Mar Bar	BOX 2230
Shelly DeBoer	Stolly Debur	11240 womans bay dr. Kodiak AK 99611-
Valinda Steffi	Valindin Hetell	POBox 3244 * 4862963
Try bould	Jan Dould	101302 3277 1862165
YDEA G.S. SCHWEZ	Lintio go. Seluit	17C HI BATROS #A
	// V	
-		
•		
	1	
· · · · · · · · · · · · · · · · · · ·		
		¢

PLEASE CALL DAVE KUBIAK (2) 481-1021 TO DINKIND DI

	fc	Resident Petition or the			
Purchase of Long Island by the					
[Spill Trustee Council			
Council to purchase from its owners, the I We understand that Council will be protec	Long Island for its outs Lesnoi Corp. In purchasing Long Isl cting it from developme	urge the Exxon Valdez Oil Spill Trustee standing wildlife and and recreational value land, the Exxon Valdez Oil Spill Trustee ent (i.e., logging) and for the continued diak Island community.			
Printed Name	Signature	Address			
Christ JF2RIY	CIMB HA	BUX 26 KODINK 99615			
Teresa A. Rarick Licinda & Neel	Peresa Rarie	12 1229 Selief Ln#1 Kodiak 99615			
Celly F. Bennett	Helly HB-	20 810 thorsheim Kodirk 9965			
Nike Hawkes Darbard WoiteL	Barton Barton	1390 Buskin River Rd- Kolick 99615 - 1812 Mussion Pol Koolick 99615			
Lillian BARUS	Uplun Be				
Mul Smith	Cliff muth	1229 N. Sargent CRK RD. KOD. 9961			
		4.8			
· · ·	· · · · · · · · · · · · · · · · · · ·				
	•				
and the second					
1					
•					

State.

.

s ett Sk

3...

	fo	Resident Petition or the
•		of Long Island / the
		Spill Trustee Council
Council to purchase rom its owners, the L We understand that Council will be proted	Long Island for its outs Lesnoi Corp. in purchasing Long Isla	arge the Exxon Valdez Oil Spill Trustee standing wildlife and and recreational value and, the Exxon Valdez Oil Spill Trustee ent (i.e., logging) and for the continued liak Island community.
Printed Name	Signature	Address
andle Brices	Alburg	POB~ 3792
TEVE HONNOLD	Alive Atton	R.O.BOX (57 KODIAK 6-5393
Sherry BOIL	ShempBrok	P.D. Box 336/ Kodrak AR
Jenniler Fogle	KYX)	Box 4008 Kodiay AL SEGIS
Hw m Calob	GH, Alles	PO 19500825 Kodiak 99219
	0	
· •		
· · · · · · · · · · · · · · · · · · ·		
	, a	
······································		
	· · · · · · · · · · · · · · · · · · ·	
	······································	
· · · · ·		

We, the undersigned, do hereby strongly urge the Exxon Valdez Oil Spill Trustee Council to purchase Long Island for its outstanding wildlife and and recreational value from its owners, the Lesnoi Corp.

Printed Name	Signature	Address	$\overline{\mathbf{D}}$
Debra Davis	Detra Daris	D.O. box 1099.	Kodiak, AK. 99615
			•
. ·	· · · · · · · · · · · · · · · · · · ·		
		L	
		·	
÷	and the second sec		
		-	
		· ·	
			·
	· · ·		
			х
	1		
4.175 - Arrandon and			
		· ·	
		· · · · · · · · · · · · · · · · · · ·	
		<u> </u>	
		× *	/
· · · · · · · · · · · · · · · · · · ·	1	1	

David Kubiak, Mythos Expeditions Kodiak, F/V Mythos P.O. Box 2084 Kodiak, Alaska 99615 Tel: 1.907.486.5536 email: mythosdk@ptialaska.net

Exxon Valdez Oil Spill Trustee Council 645 G Street Suite 401 Anchorage, Alaska 99501-3451 1.800.478.7745 email: ospic@muskox.alaska.edu

EXXON VALDEZ OIL SPILL TRUSTEE COUNCIL

April 3, 1997

Dear Trustees,

Here are an <u>additional 109 petitions encouraging you to purchase Long Island</u> (one of the harbor islands of Kodiak, Alaska) for preservation under your responsibility to compensate for damages that occurred to our coastline as a result of the Exxon Valdez Oil Spill of 1989.

But let me remind you that most people will never experience any real tangible benefit to those remote acquisitions...as important as they are...because it is cost prohibitive for them to afford a trip up there by boat or plane to visit these beautiful places. Long Island on the other hand is visited constantly by local residents for various recreational, archeological, historical, wildlife, and tourist uses and therefore gives the greatest political/popular value for the buck. The purchase of Long Island means that many people unable to ever visit northern Afognak or isolated Prince William Sound will regularly get to enjoy the wilderness value of Long Island. This in addition to its high inherent value.

The archeological, historical, wildlife, recreational, and tourist resources related to Long Island make it a very worthy protection target. Please accept this as our strong united voice for inclusion of Long Island into purchases you make to preserve wild and valuable lands (damaged by the Exxon Valdez Spill) for the future of Alaska.

Sincerely,

David Kubiak

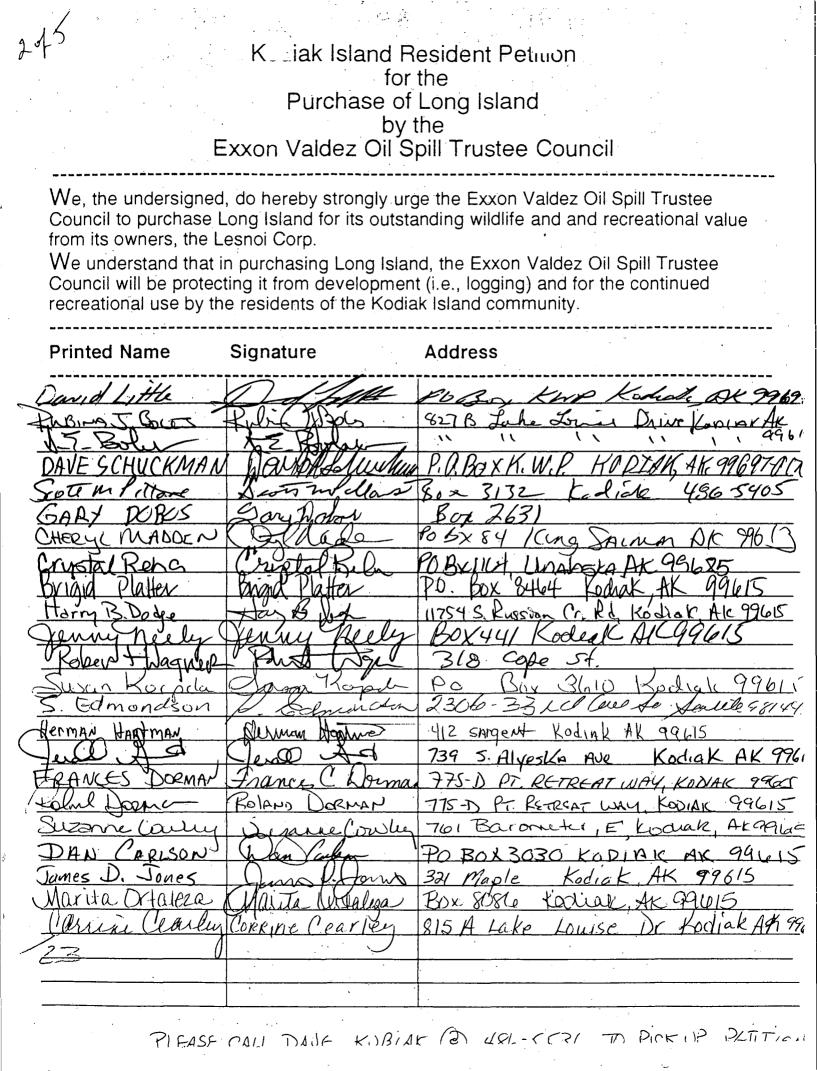
Inclusions:

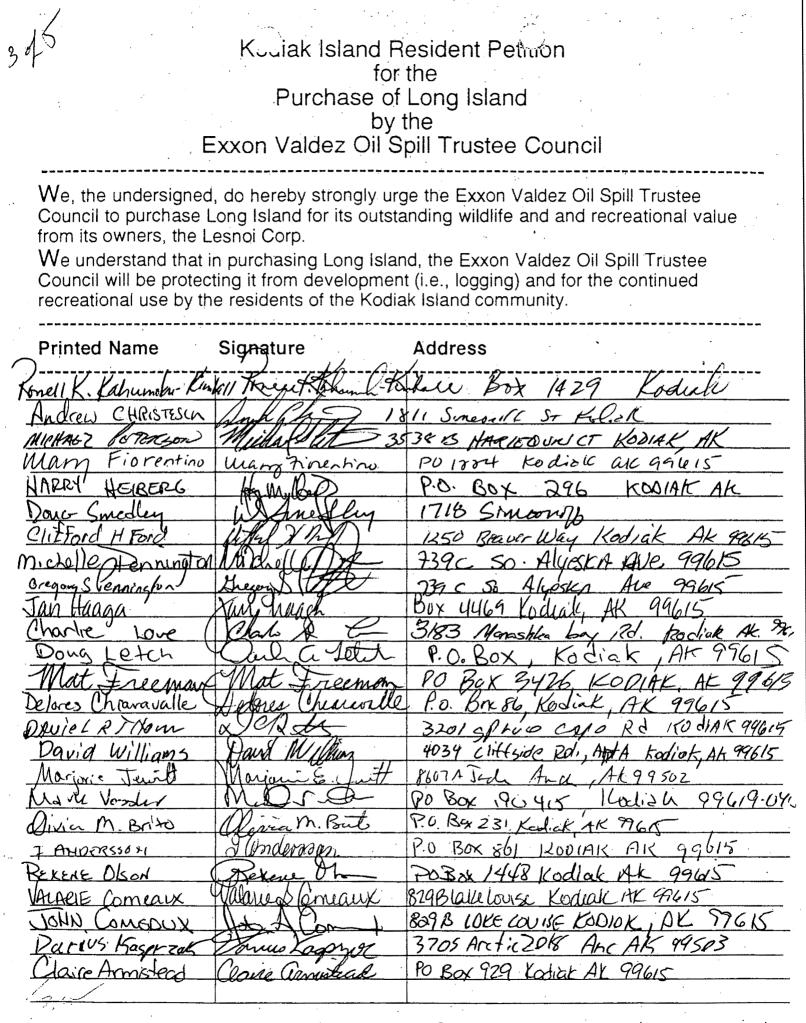
• Petitions for the Acquisition of Long Island, Kodiak, Alaska (109 signatures)

 Kouiak Island Resident Petruon for the Purchase of Long Island by the Exxon Valdez Oil Spill Trustee Council We, the undersigned, do hereby strongly urge the Exxon Valdez Oil Spill Trustee Council to purchase Long Island for its outstanding wildlife and and recreational value from its owners, the Lesnoi Corp. We understand that in purchasing Long Island, the Exxon Valdez Oil Spill Trustee Council will be protecting it from development (i.e., logging) and for the continued recreational use by the residents of the Kodiak Island community. 				
Printed Name	Signature	Address		
JEFFRON R. BULLING PETER FREIER SIGNIC PROJECTIONS Charles Trupp Sim Sandin Lara Downing CARL CEARLEY GINA RICHAT Obsenson Melatin JS	Attol Arito Veto Me 5 Chin Saubert Chin Saubert Gual parence Die Lichart HOSMAN MAlatian JR.	BOX 2922 KODIAL ALL 99615 BOX 84045 FBLS, ALK 99708 HIRN. HILLSIDE KOHINK, AK 99615 POBOX 8626, Q. Kodiak, AK 99615 BOX 1223 KODIAK 99615 BOX 1223 KODIAK 99615 BOX 933 KODIAK 99615 BOX 933 KODIAK 99615 BIS A LAKE DUESE, KODEAK, AK, 9861 P.O. BX 2101 KODIA BORDA 8807 KODIAK		

ŗ.

PIFASE MALL DAVE KUBIAK OD LAL-CORT TO PICKUP DETITION





PIEASE MALL DAVE KUBIAK (2) USL-KERI TO PICKUP PRTITION

kudiak Island Resident Perulon for the Purchase of Long Island by the Exxon Valdez Oil Spill Trustee Council We, the undersigned, do hereby strongly urge the Exxon Valdez Oil Spill Trustee Council to purchase Long Island for its outstanding wildlife and and recreational value from its owners, the Lesnoi Corp. We understand that in purchasing Long Island, the Exxon Valdez Oil Spill Trustee Council will be protecting it from development (i.e., logging) and for the continued recreational use by the residents of the Kodiak Island community. **Printed Name** Signature Address PO Box 1522 Kena Kodia 99615 no(9961-Pofel? famo 3321 8450 Swanson 9961c Dox 1723 30+4576 KODI ARISEN ROX 357 KUDIAK KK 99615 Lauri Whiddon 116 Barand 730-E South Algerta M illar λK 9961S Kadink Coyle KODIAK, AK. 99615 BOX2071 ine d 110B TREE A. ALLEM KODIAK, AK 99615 Kaco Susan J Buers 1415 Simeonot Kudiak, 9×99615 eseria GARY BYERS 1615 SIMPHONOF KONIAKIAK 99615 JON RROOME 737 A. S ALYESKA KODIAKAK 9965 opert JiWalton Bax 9057 Kooliak AK, MUSOS-RUSSIAN GOLL Side at (bame KI 991.1 PORX 859 DAN URAA Icodiale 99614 Box 3609 KODIAK, AK 99615 on SARKS unean AK 99801 8483 Thurden MT hchson IN 99101 12111280 P.O. Box 209 IEKos. WARNE HAMBLIN KEZFNIFF aDAIC. PETE LON GRICH 1620 Rid AR 49615 Kobiat lane / minrich SSIM 501 ONNA, ave STELEN INTONKE SOLA POLARIS MK. KODIAK, AK. 99615 26 PLEASE CALL DAILE KUBIAK (2) URL-FERI TO PICKIP PLTITION

k.Jiak Island Resident Pention for the Purchase of Long Island by the Exxon Valdez Oil Spill Trustee Council We, the undersigned, do hereby strongly urge the Exxon Valdez Oil Spill Trustee. Council to purchase Long Island for its outstanding wildlife and and recreational value from its owners, the Lesnoi Corp. We understand that in purchasing Long Island, the Exxon Valdez Oil Spill Trustee Council will be protecting it from development (i.e., logging) and for the continued recreational use by the residents of the Kodiak Island community. Printed Name Signature Address Art Behm O Cenuien anch ak 370 Shown Holland AK 9961 illora Box 1381 M'Cullough 996 I S Kox 1381 AK MIL ROTS MARKLE BOK SIY7 AL 9961 P.U.BOX 754 99615 ALC 1Codizie David Wagner P.U. Bux Kugin K 99615 MARY JO WAGNER 759 100 ia 11 9613 Mover. AUSEN Box 5.569 ('hinia 105 Indith Phil 2543 Monashka Jena 1St 11 Brune James PAM 11052 ĩ٨ NXEINS 99615 Poll Rames Box 3089 KODIAK HK KAMOS ELINGR VOL Kodiak 740-F AX 99615 Alveska DC-Mark auch E AL 99615 Croc and o Juanit es 99607 pleerton 414 Mission Rd Kodia nlan 414 Mission Rd. Kodiok AK 99615 Regina W Abiles 1 Parks Circle Kudich AK 99615-6815 210 Willow 99615 alr lowillow lincle handon KodiaK, hr: 5 BRENTON 100A FISHERMAN BEND KODIAK unn (P.O. Bry 44 36 Loda P.O. Box 1429 Kodi Alc AIC 99615

PIFASE MALL DALLE KUBIAK (D. USL-CERI TO PICKUP PLTITION

May-19-97 11:31A Cornett

907-272-2981

1113 W. Fireweed #702 Anchorage, AK 99503 907-272-2981/595-1762 19 May 1997

Members

Exxon Valdez Oil Spill Trustee Council 645 G Street, Suite 401 Anchorage, AK 99503

Dear Council Members:

A few weeks ago we sent the Council a copy of our 6 April 1997 paper titled "Comments on the Russian River Angler Trail Project." We included a brief summary, but since it was a long paper, some of you may not have had a chance to read it through, and we may not have given some of the points adequate emphasis.

In rereading the paper, we think we may not have given proper emphasis to the road/trail USFS plans to build from the Red Salmon Campground down to the river. This road/trail would connect with the trail/boardwalk running along the river and would allow all-terrain vehicles to go a considerable distance up river, and would allow snow machines to go both up and down river. Making the Russian accessible to these vehicles inevitably would lead to their use on the river and that would be a further factor in erosion, in habitat damage, and in driving away wildlife

In general, this proposal is being presented under the guise of habitat protection and erosion control, but the bulk of its features have nothing to do with either. They include a mechanical tram, four-foot-wide gravel roads, excessive length of boardwalk, etc. If these features were removed and the project reduced to actual habitat protection and erosion control, USFS might be able to pay for it from their own funds and would not need Exxon Valdez Oil Spill money, which then would be available for other uses.

We'd like to reiterate our request that any funding be limited to habitat protection and essential erosion control repairs.

Sincerely,

in Com

Mr. and Mrs. Curtis D. Cornett

Eric Myers

From: To: Subject: Date: The Walsers Eric Myers Cape Chiniak Wednesday, May 14, 1997 7:52ÅM

Sir,

I am writing in support of nominating the land purchase of the Cape Chiniak area by EVOS. As a founding member of the Friends of Cape Chiniak Park, I cannot stress the importance of retaining this unique ecological habitat. To see the marbled murrelets and eagles displaced by the logging industry is an incredible crime. Rather than see the murrelet join the endangered species as in the lower 48, I prefer to see the State of Alaska lead in the protection of old growth forests. The community of Chiniak helped to repair the damages done by the Exxon Valdez oil spill throughout the beach es of Cape Chiniak. My family especially values the preservation of this pristine area for many future generations. Please consider the purchase of this area.

Thank you.

Deborah J. Walser

Farry amos 127 thorsheim Kodiah, alarka 95615 D)ECEIVE 5-3-87 MAY 6-1997 M. Eric Myen - E VOS lean dir. EXXON VALDEZ OIL SPILL TRUSTEE COUNCIL Please consider she purchase of all Jehone tilmber Holdings a Long Island and at cape chiniah all this corporation and its shareholden are concerned about is morey. I you get the chance please travel sere and absence the beauty of the last ringen spruce forest that in being raped by a few people all for the rake of the almighty Dollar. It is my understanding that feisore still have not recieved Federal regnociation as a certified notive conforction yet strey have closed this land and are destroying it. Several species of Bird and plant high are being dentroyed by the devortation caused by logging mattices there are modfecter that will not have a place to go we have only a few bankothat live the that will die due to long Habitat. Sir, please consider this purchase and stop the Rape of Chiniah and Long Irland. Respectively your Fany amor

Exxon Valdez Oil Spill Trustee Council

645 G Street, Suite 401, Anchorage, AK 99501-3451 907/278-8012 fax: 907/276-7178



May 15, 1997

Larry Amox 727 Thorsheim Kodiak, Alaska 99615

Dear Mr. Amox:

Thank you for your letter in regard to the Cape Chiniak parcel nominated by Lesnoi Corporation under the Exxon Valdez Oil Spill Trustee Council's habitat protection program.

The next step in the process is to have the Cape Chiniak parcel evaluated from the perspective of how acquiring these lands could benefit the recovery and restoration of resources and services injured by the oil spill. Part of that evaluation will include determining whether there is a federal or state land management agency that would be able to assume responsibility for these lands. An initial evaluation is under way and will then be made available to the Trustee Council as a whole to assist in deciding how best to proceed.

Please know that the Trustee Council is very interested in public comment on restoration program activities. I will be sure to forward a copy of your letter to the Council members.

Sincerely,

Willy M'Cam

Molly Mccammon **Executive Director**

National Oceanic and Atmospheric Administration

Federal Trustees State Trustees U.S. Department of Interior Alaska Department of Fish and Game U.S. Department of Agriculture Alaska Department of Environmental Conservation Alaska Department of Law

David G. Pingree P.O. Box 5552 Chiniak, AK 99615



Dear Mr. Myers, EXXON VALDEZ OIL SPILL - an writing in regard to the prister council ase of Cape Chiniak with EVOS money. Mrs. Lucas is not the only resident of Chiniak. I have lived in Chiniak with my tamily for almost 8 years. I have traveled around this area for 18 years total. The logging is the least of the problems Chiniak has - starting in the WWII era up with the 1970's Chiniak became the toxic waste dump of the world. There are unknown amounts of waste oil, fuel, solvents and who knows what else, buried on the property these "friends of Chiniak" want to see be come a park. Then move on to "hittle Navy" and the tracking station areas ... PCB's, asbestos, fuel oil. to name a few.

1 1 M

When we first moved out here, my wife and I found a pile of transformers marked "U.S. Navy" - soon after we had spotted them (they were still intact then) they had been shot to pieces. How many gallons of PCB coolant per transformer?

How is that site ever to be "restored"? Who would be liable for the clean-up ofter this purchase? Who is liable for injury or poisioning from these places? Me, as a taxpayer?

Just because. Mrs. Lucas has bad dreams about Chinick trees being cut (I an a carpenter, by the Way) means you're going to invest in one of the top 10 most contaminated places in our state? How is that supposed to be restored? The trees grow back. things will flourish in a couple of years. Yet the trash, dilapidated buildings, rubble, and don't forget the toxins, will still remain. I assume you have seen the area. Were not talking a couple of truckloads of stuff. We are talking 10,000's of yards of soil to be removed. The U.S. Government in the Super clean-up fund can't even touch it. Does the state want that kind of park? How many years will it be fenced off before it is cleaned up for public use? I I'm sure Leisnoi is jumping up and down to have found a sucker to buy this mess. With the purchase goes the liability. Have you seen the ground water samples? Never mind surface. In the newspaper article (Kodiak Daily Mirror), restoration is your key phrase. Haw many billions does this Evos fund have for restoration? You can't sweep this stuff under the rug. I hope that the squeaky wheel gets the grease syndrome doesn't take place of

Sound judgement here. There is way more to Chiniak than meets the eye.

A friend of our family was the man at the tracking station who used to bury the waste, everything. Too bad he has passed on; I'm sure he could shed some light on things. There are a few men around that used to work there and I'm sure they'd be happy to answer questions.

As far as the oil spill goes, what washed up out here could be put in a pickup truck. Although yours and Exxon's clean up bills will be about the same.

Again, logging is the least of the problems with Cape Chiniak. Trees will re-graw. Toxic waste is another deal altogether. The information is out there. Please take the time to look it up.

hank you,

Exxon Valdez Oil Spill Trustee Council

645 G Street, Suite 401, Anchorage, AK 99501-3451 907/2

451 907/278-8012 fax: 907/276-7178



May 13, 1997

David G. Pingree P.O. Box 5552 Chiniak, Alaska 99615

Dear Mr. Pingree:

Thank you for your recent letter in regard to the recent Cape Chiniak parcel nominated by Lesnoi Corporation under the *Exxon Valdez* Oil Spill Trustee Council's habitat protection program.

The Cape Chiniak parcel is currently being evaluated from the perspective of how acquiring these lands could benefit the recovery and restoration of resources and services injured by the oil spill. Part of that evaluation will include determining whether there is a federal or state land management agency that would be able to assume responsibility for these lands. Your comments regarding the possibility of hazardous waste on the land have been noted and a copy will be included in the Cape Chiniak nomination file. After an initial evaluation of the Chiniak nomination is completed the information will then be made available to the Trustee Council as a whole to assist in deciding how best to proceed.

Please know that the Trustee Council is very interested in public comment on restoration program activities. I will be sure to forward a copy of your letter to the Council members.

Sincerely,

el. M. Cam

Molly McCammon Executive Director

FROM : National Teacher of the Year PHONE NOT 1-907 486 5500

May. 09 2091 08:22AM P1

=AX 0+1

Friends Of Cape Chiniak Park P. B. 5630 Chiniak, Alaska 99615

Exxon Valdez Oil Spill Trustee Council 645 G Street, Suite 401 Anchorage, Ak. 99501-3451

To the Exxon Valdez Oil Spill Trustee Council:

In regard to the nominated lands by Leisnoi Corporation of the Cape Chiniak parcel, we would like to express our wholehearted approval and support. We hope it will become a State Park.

Kodiak Island is relatively small and the "civiziled" area even much smaller. Kodiak Island does not have much easily accessable land set aside for the people. This parcel would be a treasure for the citizens because it is accessable. It would ensure protection of it and care of it, whereas it has had none.

We are a new group that has formed, calling ourselves Friends of Cape Chiniak Park. Our goals are: #1 to be a support group, working with the local Kodiak State Park, to help monitor and be a watch group for the proposed lands when they become a State Park; and #2 to help organize support and public comment for the parcel to the EVOS.

Please look favorably at the Cape Chiniak parcel.

Sincerely, Judy Lucas

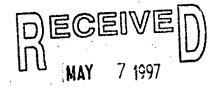
Friends of Cape Chinisk Park Judy Lucas, spokesperson

PHONE COMMENT LOG Name Address Affiliation Phone 486-6129 CIAM add. 5630 Chinisk, AK 99615 Add to mailing list? Yes _____ No _____ Newsletters only _____ Technical Docs + _ May 5, 1997 Talked to: Eric Myers Date of call: ____ Subject of comments: Cape Church unimation habitat Comments: led in support of the Chiniak nomination. They have established a group called "Friends Cape Chinisk Park " to support the purchase 200 Chiniz people want the area protected. The local party advirois board recently met to express ar we ¿.

May 2, 1997

Eric F. Meyers EVOS Trustee Council 645 G St., Suite 401 Anchorage, AK 99501

P. O. Box 3089 Valdez, AK 99686



EXXON VALDEZ OIL SPILL TRUSTEE COUNCIL

Dear Eric:

Thanks for spending time with me on the phone today about the Trustees' and USFS' efforts to acquire additional property on the Duck Flats.

Somehow I neglected to mention the RCAC has just completed an Ecological Risk Assessment of the Port Valdez marine environment. The study, based on existing data and a "conceptual model" (in this case, a qualitative -- as opposed to quantitative -- computer model), finds that the area of the Port most at risk is the Duck Flats.

The model says the Duck Flats are more at risk than the area around the Alyeska terminal, and that some inputs and impacts (e.g., contaminated runoff, and construction and development) pose more risk to the environment than the effluent from Alyeska's Ballast Water Treatment Facility. These two findings have become controversial for those who believe that the BWTP discharge must be the most serious environmental risk here.

I have enclosed the report's Executive Summary, and marked the paragraph that refers to the Duck Flats. If you want a copy of the full report, please call.

The Risk Assessment's finding that the Duck Flats are most at risk is based both on the potential hazards to which they are exposed and on the richness and vulnerability of their habitat and biota.

I believe the Ecological Risk Assessment's emphasis on the importance of the Duck Flats further validates the Trustee Council and USFS efforts to acquire the remaining private land on the flats.

I hope those efforts are successful; and would like to express my appreciation to everyone involved.

Sincerely,

SphN.

Joe Bridgman

(C: Dave Gibbons, USFS

INSTITUTE OF ENVIRONMENTAL TOXICOLOGY AND CHEMISTRY Huxley College of Environmental Studies, Western Washington University

A Regional Multiple-Stressor Ecological Risk Assessment for Port Valdez, Alaska



Prepared by:

Janice K. Wiegers¹, Howard M. Feder², Wayne G. Landis¹, Linda S. Mortensen¹, David G. Shaw², Valerie J. Wilson¹

¹ Institute of Environmental Toxicology and Chemistry, Huxley College of Environmental Studies, Western Washington University, Bellingham, Washington
² Institute of Marine Science, University of Alaska, Fairbanks, Alaska

March 31, 1997

RCAC Contract #1033.102

Executive Summary

We have conducted an ecological risk assessment of the marine environment of Port Valdez, Alaska. Concerns about the environmental consequences of present and proposed activities in Port Valdez and about potential conflicts and incompatibilities among those activities have grown with development of the Port. These concerns led to an awareness that environmental management of Port Valdez is a complex task which can best be approached in a unified way. The Prince William Sound Regional Citizens' Advisory Council (RCAC) and the Alyeska Pipeline Service Company (APSC) have sponsored this regional ecological risk assessment to provide a factual basis for comparing the various environmental risks which must be managed in the Port.

This risk assessment was not performed in response to any specific regulatory action or policy decision. Rather it was intended to improve environmental management of Port Valdez by analyzing and ranking the various kinds of ecological risks from human activity in the Port. The resulting assessment was broad in scope and required the extension of the risk analysis paradigm to allow comparative risk assessment on a regional basis. The assessment relied on input from stakeholders through public meetings in Valdez, comments on preliminary drafts of this report, meetings with the principal stakeholders (RCAC, APSC, and state and federal regulatory agencies), and individual conversations with stakeholders, environmental scientists, and other knowledgeable individuals.

Following an introduction and description of methods, this report contains a detailed description of the Port Valdez marine environment (Sec. 3) based on data and technical information available in 1996. Section 4 describes the chosen assessment endpoints, those environmental features to which the assessment estimates risk. The report presents a conceptual model and its results in Sec. 5 and 6. The conceptual model depicts the set of relationships and procedures by which relative risk has been ranked in Port Valdez. In Sec. 7 we present information about widely accepted measures of environmental risk for some chemicals in the Port. This information serves to associate some of the relative risks ranked by the conceptual model with "acceptable" levels of environmental risk. Sections 8 and 9 present possible scenarios for potential risks to Port Valdez. The final section of the body of the report discusses the types and degree of uncertainty thought to be associated with this risk assessment. The report also includes a set of appendices which give detailed data, methods, and other background material.

In assessing ecological risk to this area, we developed a conceptual model that can help with prioritization of future studies, interpretation, or decision making in the Port environment. This model involves the division of the Port into sub-areas that contain specific ecological and anthropogenic structures and activities. The sub-areas used in this assessment can be thought of as units which are compared and analyzed to form a Port-wide perspective of ecological risk. Within each sub-area the sources of stressors are analyzed to estimate the extent to which they result in exposure of receptors within habitats which may lead to effects relevant to the chosen assessment endpoints. To evaluate these risks we developed a numerical analysis of the conceptual model: the relative risk model. This analysis leads to a ranking of individual risks which are then summed to estimate relative risks within each sub-area, from each source, and to each habitat.

Section

Our application of the model indicates that the highest relative environmental risk is found in the sub-area containing the Duck Flats and Old Valdez. Other shoreline areas in the eastern Port including both the City of Valdez and the Alyeska Marine Terminal are at moderate relative risk while the relatively undeveloped western shoreline and deep water environments are at low relative risk. Using the model to rank risk from various sources present in the Port indicated that contaminated runoff, accidental spills, construction and development, and shoreline activity present high relative risk. Vessel traffic and treated discharges pose moderate relative risk; and seafood processing and fish wastes, and salmon released from the hatchery present low relative risk to Port Valdez.

In order to confirm our ranking of chemical risks by more conventional analyses, chemical concentrations were compared to reference values generally considered to be low risk. This comparison could only be made in areas with sufficient chemical data. In sediments collected from 1992 to 1995 near the Valdez Marine Terminal, polyaromatic hydrocarbon (PAH) concentrations exceeded these values in 4 of 819 measurements. For samples collected in 1995 at the Small Boat Harbor, PAH concentrations exceeded the reference values on 11 of 36 measurements. Benzo[a]pyrene concentrations in mussels collected from 1992 to 1995 at Shoup Bay, Gold Creek, Sawmill Creek, and the Alyeska marine terminal were all below the reference value. A model used to estimate the risk of PAHs to marine invertebrates indicated low risk, with the boat harbor having the highest estimate. Biomonitoring tests using sediment organisms also have failed to detect effects due to chemical contamination. These studies confirm our predictions based on the ranking techniques.

Some possible risks to Port Valdez could not be adequately treated using the conceptual model. These risks include rare but potentially catastrophic events such as large oil spills and introduction of non-native species. Risks in Port Valdez about which data are totally absent, such as the risk posed by organo-tins from anti-fouling paints, cannot be addressed until data become available. Such risks are discussed in general terms emphasizing the key information needed for adequate risk assessment.

xiv

Substantial uncertainty is associated with this ecological risk assessment. The sources of this uncertainty include missing information, ambiguities in the available information, errors in the conceptual model, and errors in the estimate of relative risk. Uncertainty is lower at well studied locations like Alyeska's Valdez Marine Terminal and higher at less studied areas.

计算机管理

and a start of the start of the

This risk assessment should serve as a working document such that any further data collected can be applied according to the conceptual model and ranked by the relative risk model. To encourage use of this model for the evaluation of comparative risks in the future, we have enclosed a diskette with this report that contains the model in Microsoft Excel® format.

xv

Dear Trustee Council, My name is Jennifer Rose I am an "8" year old Eyak Indian. and I am writing you because I don't yoy to Byy my land around Eyak Lake, Eyak River and Power Creek. If you do, not only me but a whole bunch of other People will be sad Please don't take our land away from us! Signed, Jenn!fer Rose DECEIVE 6 box 25 6 1997 Cordova, Alaska 99574 EXXEN VALOEZ OIL SPILL

Exxon Valc. z Oil Spill Trustee CoL...cil

Restoration Office

645 G Street, Suite 401, Anchorage, Alaska 99501-3451 Phone: (907) 278-8012 Fax: (907) 276-7178



mmlra

May 2, 1997

Mr. and Mrs. Curtis D. Cornett 1113 W. Fireweed #702 Anchorage, Alaska 99503

Dear Mr. and Mrs. Cornett:

Thank you for your April 15 letter regarding the U.S. Forest Service's Russian River Angler Trail Project. You may not be aware that the *Exxon Valdez* Oil Spill Trustee Council is only providing a portion of the funds the Forest Service anticipates using for this project. Our authority is only over that portion of the project using Trustee money. Other portions of the project are being funded by the Forest Service using other sources of funds. If you have questions regarding those aspects of the project, you should direct them to Mr. Duane Harp, the Forest Service District Ranger in Seward. He can be reached at (907) 224-3374.

The Trustee Council proposed to fund three phases of the Russian River Angler Trail construction. Phase I which is scheduled to be completed this summer, includes the installation of 265 feet of elevated, light penetrating boardwalk, access stairs and a bank fishing platform. This is intended to assist in natural restoration of the trampled banks and promote bank stabilization. Phase I has been reviewed by the Alaska Department of Fish and Game and the Alaska Department of Natural Resources as part of the Trustee Council-funded Kenai River Habitat Restoration and Recreation Enhancement Project. It's my understanding that the final design has not yet been completed.

Phases II and III of the project will be constructed in 1998. Project features to be funded by the Trustee Council include additional boardwalking, trail rerouting and fencing.

If you have any additional questions, please don't hesitate to contact me.

Sincerely,

Molly Me Can

Molly McCammon

cc: Claudia Slater, ADF&G Carol Fries, ADNR Dave Gibbons, USFS

Trustee Agencies

State of Alaska: Departments of Fish & Game, Law, and Environmental Conservation United States: National Oceanic and Atmospheric Administration, Departments of Agriculture and Interior



EXXON VALDEZ OIL SPILL TRUSTEE COUNCIL

1113 W. Fireweed #702 Anchorage, Alaska 99503 907-272-2981 15 April 1997

Exxon Valdez Oil Spill Trustee Council 645 G Street, Suite 400 Anchorage, AK 99501

We understand from the U.S. Forest Service that you are providing funds for the Russian River Angler Trail Project.

We are extremely concerned about that project and the negative effects it will have on the Russian River ecosystem. We do not object to erosion control and to repairing effects of overuse where they are needed, but large parts of this project have nothing to do with that. The electric tram, toilet, trail widening and much of the boardwalk will do nothing to control erosion and will actually exacerbate the overuse problem.

We are inclosing a one-page summary of those and other problems with this project, backed up with a more detailed description for reference. We ask that you reconsider your funding of the project. If you proceed at all, we request any funds be limited to essential erosion control repairs.

Sincerely, Curtis & Cemt Com Com It

Mr. and Mrs Curtis D. Cornett

P.S. WE will be GONE for two weeks. We plan to return to Anchorasce 28 Max. It you Have questions, you can reach us THEN.





1113 W. Fireweed #702Anchorage, Alaska 99503907-272-29816 April 1997

Comments on the Russian River Angler Trail Project

These comments are presented in two parts, a brief summary and a detailed explanation.

We object to the U.S. Forest Service Russian River Angler Trail Project and think its installation would cause irreversible deterioration to the whole Russian River ecosystem. The proposal is for 3935 feet of boardwalk, upgraded "tread" (changing the natural trail to a uniform, four-feet wide hardened road), an electric tramway from Grayling Parking to the river, a toilet on the river floodplain, and other obtrusive features.

The justification for the project is overstated (see the accompanying detail of concerns).

The following is a brief summary of dangers:

a. The obtrusive nature and size of this installation would destroy the wilderness quality of the river. It violates the Forest Services's own scenic objectives for the river.

b. The boardwalk would block game trails, drive animals away, and likely cause injuries to and drowning of moose calves.

c. Limited entry points and concentration of fishermen would jeopardize salmon and trout spawning.

d. Construction of a hardened road/"trail" from Red Salmon campground to the boardwalk/"trail" on the river would provide entry and an easy trail for snow machines and all-terrain vehicles.

e. Increased ease of access and travel would cause a tremendous increase in the fishing population and would funnel large numbers of fishermen upstream to undisturbed areas.

f. The installation would cost \$50,000 a year to maintain. This money is not funded or promised. The current state of funding at federal, state, and local levels is very tight and will probably get tighter, leading to the possibility of a huge, unmaintained eyesore.

g. The proposed toilet would have been underwater and a source of bacterial contamination had it been there during the 1995 flood

h. USFS says on page 1 of the Environmental Assessment that one of the reasons for the damage they perceive was the building of the road and river bluff parking in 1969. They propose to correct it with more of the same. More of the same remedy leads to more of the same result.

CONCERNS about the RUSSIAN RIVER ANGLER TRAIL PROJECT

The Russian River Angler Trail Project, initiated by the Seward District of the U.S. Forest Service (USFS) and approved by the District Ranger on 5 September 1996, proposes major construction for more than a mile along the Russian River. It includes:

- an electric tram from the top of the bluff to the river

- a toilet on the river which will need emptying daily

- more than 3900 feet of five-foot-wide, railed boardwalk along the river

- widened, hardened "trails" along the river

- fencing of the river bank except at a limited number of river entry points

Taking these features one at a time:

a. Electric Tram: The inclusion of the electric tram is justified by the Americans With Disabilities Act, and will be used to haul toilet waste up the bluff and construction project materials down the bluff. However, the Americans With Disabilities Act specifically does not require a "Cadillac" solution (as the courts expressed it) for access for disabled. Disabled people have access currently via the ferry approximately half a mile downriver, and the project proposes another handicapped accessible trail about half a mile above the proposed tram, so handicapped access is well provided for without the tram.

b. Toilet on River: The toilet is justified by concern for levels of coliform bacteria in the river, but the USFS themselves state (USFS Environmental Assessment and 30 October 1996 letter) that the fecal coliform levels are admittedly low, and "are well within acceptable values for State Water Quality Standards for secondary water recreation and should not be considered a health risk." The toilet is intended to serve people who fish near the Kenai/Russian confluence, but the U.S. Fish and Wildlife Service already have pit toilets in the confluence area, and there are also toilets at the top of the bluff along the river. USFS says that they have found human waste in the woods in the area where they plan to install the toilet, but in light of the lack of coliform bacteria problems, some human waste is greatly preferable to construction of a river-flood-plain toilet and a tram to serve it. Toilets on the river flood plain would have been under water in the 1995 fall flood.

c. Railed boardwalk: The precise construction type for the boardwalk is something of a moving target, but the latest information we've elicited from USFS is that it will be five feet wide, will have a 32-inch railing on the river side, and will probably be floored with some sort of transparent grid material. The boardwalk will block several game trails along the river, may funnel moose and bears along the boardwalks in competition with humans, and will be very difficult for moose and moose calves to cross. We have been told that first-year moose calf mortality is 30 percent in normal conditions. Considerable danger exists that moose calves,

Comments, Russian River Angler Trail Project

Page 2

especially, may break necks or legs in attempting a boardwalk crossing. They may become sufficiently exhausted in trying to get across the boardwalks that when they give up and try to recross the river, they may be too tired to make it, especially early in the season when the river is higher and rougher. Furthermore, grids are used all over the west to pen cattle. Animals may not even attempt boardwalk crossings. They may simply leave the area.

al dines 🖓

松口 ふうれい

d. Hardened "trails". These trails were first described to us by USFS as being surfaced with gravel, somewhat like the new trail to the Russian River Falls area. The new Falls "trail" is a six- or eight-foot wide road capable of accommodating motorized vehicles, which were used to haul construction material in its building. USFS now says they are not sure what surfacing material they will use for the riverside trails, but it seems clear that they will be using motorized vehicles in building them, which will mean they will be wide enough to accommodate all-terrain vehicles and snow machines. The handicapped trail they propose from the Red Salmon Campground down to the river trail will provide access from the top of the bluff for such vehicles. This trail/boardwalk combination is particularly worrying. Wherever motorized access exists, people will use it. Making the Russian valley accessible to snow machines and ATVs inevitably will lead to their use on the river, with attendant noise and pollution, and will be a further factor in driving away the wildlife. Roads, and "trails" that can serve as roads, are one of the most damaging additions to a wilderness area.

e. Fences and limited entry points: No one has studied the effects of funneling a large number of people into the river. Will human traffic on spawning gravels destroy the salmon and rainbow eggs? Or harm the fry and smolt? Certainly funneling fishermen and wildlife alike through a limited number of entry points into the river (or a limited number of escape routes from the river for fishermen when a bear appears on the far bank) will increase human/wildlife encounters, with immediate risk to the humans, and the inevitable longer term destruction of the moose and bears. The number of bears killed in defense of life and property is already growing alarmingly, and this can only worsen it.

Besides these specific concerns about individual features of the project, there are significant general concerns about the project and its justification. They include:

a. Impact on a wilderness area: The Forest Services' own Scenic Condition Objective for the Russian River area is "...'Retention', meaning that changes in the characteristic landscape should not be noticed by the average visitor." (See April 1996 USFS Environmental Assessment, p. 43) The huge metal and wood stairways down the bluff which a few years ago replaced the log and dirt paths already violate this objective. The addition of a tram, toilet, boardwalks, trails, and fences will add to, and extend, intrusive construction along a large portion of the river's length.

b. Increase in human traffic: The kind of thoroughfares the USFS intends along the river will inevitably funnel more human traffic onto the river, because of increased ease of traversing the river. It will also likely spread the kind of congestion evident near the mouth on up the stream, intensifying and spreading the damage human traffic brings.

Comments, Russian River Angler Trail Project

c. The "more of the same" syndrome. The Forest Service recognizes on page one of their environmental assessment that their building a road into and campgrounds along the Russian Bluff (along with the building of the Sterling Highway) has greatly increased human traffic to the Russian. (Our observation, from having frequented the Russian since 1962, is that the bluff road, parking lots, and campgrounds have had a much heavier impact that the existence of the Sterling Highway.) They propose to fix the problems they perceive traffic has caused by doing more construction and making access even easier. More of the same remedy usually leads to more of the same result, and is not an advisable way to solve a problem.

d. Overstatement/overkill danger. The environmental assessment overstates problems and proposes overkill solutions. The coliform bacteria "problem/toilet solution" is one. The erosion danger to the Russian banks from fishermen is another. Natural occurrences, like the 1995 fall flood, cause more change and erosion (a natural process) than decades of fishermen. Furthermore, unlike the Kenai, which has soft banks for most of its length, the Russian has bouldered banks and a boulder/gravel bottom for most of its length. The Forest Service itself says on page 36 of the environmental assessment that "The river bank is made up primarily of large rocks and boulders dropped by the receding glaciers. This material, combined with extensive vegetation root systems along the banks, and the current moderate flow levels on the Russian River make for a remarkably stable natural bank." Although in some areas Forest-Service-installed gabions have increased current flow and created problems, soft banks are a significant problem only on the lower part of the river, and fisherman damage only exists at very popular fishing spots. Yet the boardwalks and "hardened trails" will extend 6300 feet up the river. The tram and toilet are not related to the issue of human-caused erosion at all, so it is unclear why they should even be included in an erosion-reduction project.

e. Impetus for Project: This appears to be a project initiated wholly within the Forest Service, with no outside impetus. Insofar as we have been able to determine, no one has requested the project, and the District Ranger, Duane Harp, described present reactions by U.S. Fish and Wildlife that could only be characterized as lukewarm indifference. In fact, in appealing a previous project along the river, the appellant quoted a U.S. Fish and Wildlife Service letter of 22 May 1990 as saying "The problem of stream bank erosion is over stated and misleading to the public." The letter also said "Sanitary facilities should not be attempted if a service road is necessary," and "Localized foot wear should be treated by manipulating vegetation and controlling access rather than by constructing facilities."

f. Environmental Impact Statement: In light of the impact this project is likely to have on the character of the river, the amount of human traffic, fish spawning, game trails, and the longterm animal population, it appears that an environmental impact statement should have been done. Furthermore, the environmental assessment which was done is based more on supposition ("may have", "could") than on hard data, and inadequately supports the decision to proceed.

g. Speed of Process: The environmental assessment is dated April 1966, and the decision was made around the beginning of September. The comment period was closed before many people, including us, even knew of the proposal.

Comments, Russian River Angler Trail Project

Page 4

h. Progressive increase in boardwalk length: The environmental assessment on which the public had an opportunity to comment proposed 2560 feet of boardwalk, which included 525 feet of existing boardwalk. The decision notice announced that 3035 feet of *new* boardwalk would be built, an increase of 1000 feet. Current maps and documentation show that 3935 feet of boardwalk are now included in the project, an increase of more than 50 % from the alternative the public believed would be implemented. The Forest Service Project Manager states that part of the increase was driven by a request from Alaska Fish and Game that the proposed Forest Service trail be moved so that it would be 25 feet from the river bank. USFS elected to build more boardwalk rather than to move the trail as Fish and Game requested. The public had no opportunity to comment on the increase.

i. Maintenance: The project will cost \$50,000 to maintain. With the current funding crunch at federal, state, and local levels, it is extremely unlikely that the Forest Service will be able to obtain that money, which will result in a huge deteriorating eyesore along the Russian.

j. Cost: The project is expensive. The environmental assessment priced the original alternative 12 at \$848,177 (the most expensive alternative was \$866,081 and the least expensive was \$1000). Addition of another 1400 feet of boardwalk has increased the cost to \$996,000, making the adopted alternative the most expensive of the twelve proposed. The result, where not actually harmful, will not justify such an expense. Furthermore, CIRI, a private corporation, has filed a claim to the Russian River area. Undertaking a large tax-payer-funded project for land which may soon be turned over to a private corporation is unwise. Furthermore, it is unclear whether CIRI would want to commit to, or be able to fund, the annual operating cost mentioned above.

USFS has told us the first increment of financing for the project (\$85,000 in 1997) has been obtained from the Exxon Valdez Trustee Council, and will be used to install boardwalk, fencing and access points on the lower Russian. We would like, at a minimum, to see any further funding cut off and the project reopened to comment. Ideally, we would like to see the tramway, toilet, and widened, hardened trails deleted, the boardwalk substantially shortened, and erosion-control work limited to those areas where it is clearly needed. All repair should be done in such a way as to minimize river and ecosystem damage.

If the project proceeds as planned, the appearance of the Russian and the nature of the experience people have on the Russian will be very different in the future. A Fish and Game employee told us that their surveys indicate that 80% of the people who frequent the Russian want to share the river with bears. While we have no data, we surmise that a similar number would like to continue to see moose along the river. If this project is allowed to proceed, that will cease to be possible.

Comments, Russian River Angler Trail Project

PHONE COMMENT LOG Name Affiliation Address Phone Joe Bridgeman 907-835-2576 Valdez Add to mailing list? Yes _____ No _____ Newsletters only _____ Technical Docs + Talked to: Eric Myers Subject of comments: Valdez Duch Flats - support for purchase Comments: Joe Bridgenson called as a concerned interested member of the public to check on the statur of the Valdez Duch Flats small parcel acquisition process. Eric Myers (after conculting with Dave Gibbons/USFS) informed Mr. Bridgenzy that the USFS was still working an the acquisition and was hoping to be able to make an offer to the University of Abicka with near future. Mr. Bridgenian insted to express his strong support for the Valder Duch Flats purchase to the Wister Council

Exxon Valdez Oil Spill Trustee Council

645 G Street, Suite 401, Anchorage, AK 99501-3451 907/278-8012 fax: 907/276-7178



April 24, 1997

Daniel and Randy Busch Kodiak Island River Camps P.O. Box 1162 Kodiak, Alaska 99615

Dear Mr. and Mrs. Busch:

Thank you for your recent correspondence regarding the Trustee Council's efforts to protect lands on Afognak Island.

As you know, the Trustee Council is continuing to work with the Afognak Joint Venture (AJV) to try and identify a habitat acquisition and protection package. There is no question that the Laura and Paul's Lake area has extremely high habitat values and the Council is aware of the strong public support for protection of this area. Negotiations are underway and we continue to hope to be able to reach an agreement with AJV concerning these lands.

Your expression of support for this effort is appreciated. Please know that a copy of your comments will be provided directly to each of the Council members.

Sincerely,

Molly McCammon **Executive** Director

enclosure

Federal Trustees U.S. Department of Interior National Oceanic and Almospheric Administration Alaska Department of Law

State Trustees Alaska Department of Fish and Game U.S. Department of Agriculture Alaska Department of Environmental Conservation



Daniel Busch

P.O. Box 1162 Kodiak, Alaska 99615

(907) 486-5310

April 15, 1997

Exxon Valdez Settlement Trustee Council 645 G Street Anchorage, Alaska 99501

RA 1 8 1997

EXXON VALDEZ OIL SPILL TRUSTEE COUNCIL

Dear Council Members,

Once again we would like to voice our concern over the further development of Pauls and Laura Lakes on Afognak Island. It is our understanding that these areas may begin to be heavily clear cut beginning this year. Action of this sort would be an ecological tragedy.

Your files should contain previous letters from us regarding this matter. I also testified before the council last June in Kodiak. Both our letters and the testimony include detailed comments and references to our experiences with this area.

We continue to urge you to do everything you can to guarantee that these ecosystems on the north end of Afognak remain unlogged, protecting plants and wildlife, and providing people with the chance to experience this unique habitat.

Sincerely,

Randy R. Bush

Daniel and Randy Busch

FLYFISHING ADVENTURES ON KODIAK AND AFOGNAK ISLAND

Molly McCammon, Ekseutive Director Exxon Valdez Oil Spill Trustee Council 645 G Street, Suite 401 Anchorage, AK 99501-3451

APH 2 5 1007

April 23, 1997

Dear Molly,

EXXON VALDEZ OIL SPILL TRUSTEE COUNCIL

I am writing this letter as a Cordova resident who is concerned about the pace, price, and potential outcome of the pending EVOS Trustee Council negotiations with Eyak Corporation over lands in eastern Prince William Sound. I think it is important to state the obvious: that perspectives differ and while the Trustee Council is negotiating on behalf of habitat protection and restoration, Eyak Corporation is weighing benefits and consequences that will surely accrue, whether now or in the future, from loss of its land base.

Eyak Corporation has asked my support for successful conclusion of the ongoing negotiations between the Trustee Council and the corporation over the comprehensive habitat protection package involving its lands in eastern Prince William Sound.

For the past two years I have been involved with a citizen initiative to diversify the local and regional economy of the Copper River watershed while protecting the cultural heritage and the environment. I must make it clear that this letter is my own, however my past work has influenced my present philosophy of land management and ownership. I find that what is missing in many of Alaska's citizens is a land ethic, a sense of caring and stewardship, a balance of economic and environmental concerns, instead of raw environmental exploitation. I can only conclude at this point that this missing ethic in part stems from the dominant land ownership by the federal government. Therefore, I support retention of land by private owners, particularly for Alaska's Native people whose culture is so intimately tied to the land.

I reviewed the discussion draft map and observed that the bulk of the negotiation (55,000 acres) is for fee simple title, while the remainder is for conservation easements (6,400 acres) and timber conservation easements (17,500 acres).

I strongly encourage the Trustee Council to get creative and purchase for less than fee title, especially in areas of cultural importance to the Eyak people. It is my understanding that the area around Power Creek, Eyak Lake, and Eyak River is of particular cultural sensitivity. It is an area meriting special attention, because the City of Cordova has also annexed the bulk of these lands. I believe it is in the best interests of everyone, present and future, if these lands were to be included as super restrictive conservation easements, rather than as fee title.

There is an opportunity, through these negotiations, to create a sustainable future for this region by integrating comprehensive conservation for critical fish and wildlife habitat, and protections for subsistence and recreational resources, with development opportunities for Eyak Corporation and long-term benefits for its shareholders. I believe this opportunity would be best seized through more conservation easements and less fee title purchases.

Nonetheless, I encourage the Trustee Council to complete its negotiations with Eyak Corporation over these land parcels. Whatever the result, the future of the region will be determined by your decisions. *Carpe diem*! Seize the day.

Best wishes for successful closure, Kin ott

Riki Ott

P. 1

April 23, 1997



ALASKA RAINFOREST CAMPAIGN

ALASKA CENTER FOR THE ENVIRONMENT • AMERICAN RIVERS • DEFENDENS OF WILDUFE • NATURAL RESOURCES DEFENSE COUNCIL • SIERRA CLUB • SIERRA CLUB LEGAL DEFENSE FUND • SOUTHEAST ALASKA CONSERVATION COUNCIL • THE WILDERNEGS SOCIETY

Exxon Valdez Oil Spill Trustee Council 645 G Street Anchorage, AK 99501

Dear Trustee Council Members,

Thank you for your continuing efforts to negotiate an agreement with the Eyak Corporation to protect habitat in eastern Prince William Sound, for the benefit of fish and wildlife, and the people who depend on them. It has been a long and time consuming process so far, and we greatly appreciate the Trustee Council's patience and the corporation's willingness to be flexible and return to the table with a fresh approach.

Protection of the habitat belonging to the Eyak Corporation has always been and still remains a high priority for the members of the Alaska Rainforest Campaign. We strongly urge both parties to negotiate a comprehensive deal including protection of Eyak's land on the coast of Prince William Sound, as well as the Eyak Lake / Eyak River / Power Creek area and the Rude River drainage.

We urge you to persevere towards conclusion of a comprehensive agreement, as you have done so successfully now with nearly all of the willing sellers of large parcels from Prince William Sound to the Kodiak Archipelago. Protection of these lands will be a critically important addition to the Trustee Council's extraordinary legacy of restoration of the Exxon Valdez disaster.

Sincerely,

Buy Petrich

Greg Petrich Wildlife Conservation Director

Kevin Harun, Executive Director Alaska Center for the Environment

Ulus Kabisch

Sally Kabish, Associate Alaska Representative Slerra Club

Milla

Michael A. Francis, National Forest Program The Wilderness Society

ALASKA OFFICE: 419 WEST SIXTH AVENUE, #318 • JUNEAU, AK 99801 fax 907-463-6716 • phone 907-274-7246 AKRAIN @ IGC.APC.ORG (INTERNET)

Eric Jorg¢n'sen, Campalgn Co-Chair Sierra Club Legal Defense Fund

TURAN

Nathaniel Lawrence, Counsel Natural Resources Defense Council

Buck Lindekugel, Conservation Director Southeast Alaska Conservation Council

Robert Dewey, Habitat Conservation Director Defenders of Wildlife

MAIN OFFICE: UNITED NETHCOIST BUILDING 110 MARYLAND AVE. N.E., #203 • WASHINGTON, D.C. 20002 FAX 202-544-5687 • PHONE 202-544-5396 AKFAIN2 @ IGC.APC.ORG (INTERNET)

PRINTED ON 100% POST-CONSUMER RECYCLED PAPER

SENT DI DI KUN NUKIUN/DU

4-10-07 11-22 , BIKCH, HUKIUN/D.C.-

LAW OFFICES

BIRCH, HORTON, BITTNER AND CHEROT

CONNECTICUT AVENUE, N.W. SUITE 1200 WASHINGTON, D.C. 20038-4308 TELEPHONE (202) 859-5800 FACSI

THOMAS L. ALBERT "IS RONALD G. BRCH"" WILLIAM M. BITNER EATHRYN A. BLACE PHI IP BLUMSTEEM CORY R. BORGESOM DOUGLAS S. BURDIN" JONN J. BURNIS SUZANNE CHEROT JOHN J. CONNORS ALLAN E. CUPLLE EIM DUNN KALDW V, ERTZ JOSEPH W. EVANS** LEF E. FONNESBECK TINA Q. FRASHER WALIR, HORTON** STEPACH H. MUTCHINGS STEPACH H. MUTCHINGS ROY S. JONS, J.R.4 MARA E. KDAIEL THOMAS F. GURKMER KANEN V. KNUTGONI KAREN T. KOVACS" IVARVEY A. LEVIN"I STANLEY T. LEWIS JAMES H. LISTER"14 GREGORY A. MILLER MICHAFI J. PARISE DAVID G. PARRY TIMOTHY J. PETUMENOS ELIZABETH A. PAULUPS FRIC D. REICH"

A PROFESSIONAL CORPORATION

* U.C. UAN ** D.C. AND ALASKA BAR 1 MARYLAND BAR

1, VINGINIA BAR ALL OTHERS ALASKA BAR

MARY A. NURDALE OF COUNSE

FACSIMILE (202) 659-1027

1127 WEST SEVENTH AVFHUL ANCHORAGE, ALASKA 99501-3399 (907) 276-1550 FACSIMILE (907) 276-3880

KEY BANK BUILDING 100 CLISHMAN STREET, SUITE 311 FAIRBANKS, ALASKA S9701-4672 (D07) 462-1656 FACSUMILE 19071 454-5056

April 15, 1997

VIA FACSIMILE AND MAIL

Ms. Molly McCammon Executive Director Exxon Valdez Oil Spill Trustee Council 645 G Street, Suite 401 Anchorage, Alaska 99501-3451

Dear Molly:

As you know, the grounding of the <u>Exxon Valdez</u> had a devastating effect on the City of Cordova and its residents. Fishing -- commercial, sport and subsistence -- long the mainstay of the City's economy, and the defining aspect of living in Cordova, has yet to fully recover from the spill. Because of the enormous dislocations resulting from the oil spill, even if the fisheries were to fully recover, it is certain that Cordova will be a community permanently affected by the grounding of the <u>Exxon Valdez</u>. The resources on which the community has been so dependent have also not recovered.

Of all the boaters who fished Prince William Sound, approximately 65% have lived in or berthed their boats in Cordova. The biggest fish processing plants in Cordova, also the biggest employers, the largest taxpayers and the largest utility customers, were forced to close during the spill. Most went bankrupt and remain idle to this day.

The oil spill, and that portion of the clean-up effort staged from Cordova, placed an almost unbearable strain on the financial and human resources of this fishing community. The community continues to struggle toward recovery. The stress created in the lives of the people and their families was enormous. At times in the past, the acuteness of this suffering was communicated to the Council in the outrage that was sometimes expressed by certain members of the community. Other than the village of Chenega, Cordova was unquestionably the community most severely impacted from the economic and social devastation wrought by the spill. BIRCH, HORTON, BITTNER AND CHEROT

Ms. Molly McCammon April 15, 1997 Page 2

The community would like to pick up the pieces of their lives and put them back together. To accomplish this in a way that will provide a lasting benefit to the community, the region as well as the spill zone, however, will necessitate some outside assistance, a portion of which could hopefully come from the Settlement Trust and related resources. In helping to represent the City, I would like to let you know that the City will submit to the Council within the next 90 days a request for its support of a comprehensive, community-based project linked to and aimed at furthering restoration goals of the Council while contributing to the recovery of the City, its residents and the resources on which the people are dependent. This project will include a significant contribution from the community itself, and is of paramount importance to the future of Cordova.

Although it is our understanding that this project request does not need to be submitted by April 15, 1997, to be considered for possible support during the coming fiscal year, the City Commission has requested that I inform the Trustee Council at this time that work is underway currently on the development of the project.

We look forward to working with you, other Council representatives, and the Council itself in the days ahead on this project which holds such promise to further restoration under the Consent Decree of the Court, while assisting the recovery of this community in the oil spill zone which was so profoundly and adversely affected by the spill.

Sincerely

Roy Stapleton Jones, Jr. Representing the City of Cordova, Alaska

cc: Hon. Margie Johnson, Mayor Scott Janke, City Manager City of Cordova, Alaska

WAYCKAYCK0397

Exxon Valdez Oil Spill Trustee Council 645 G Street, Suite 401, Anchorage, AK 99501-3451 907/278-8012 fax: 907/276-7178 FAX COVER SHEE AX COMPTE To: Dave Gibbons Number: From: Enc Myon Date: Total Pages: Comments: rover Tais is what we get DAVC-Harmening Ne: 5m () . AT you can see John ndy James No action indicated." HENCE bruting Office has not responded. Also, it's not addressed to the TC dr 2.45 HARD COPY TO FOLLOW Document Sent By: 1. Federal Trustees State Trustees U.S. Department of Interior Alaska Department of Fish and Game

U.S. Department of Agriculture National Oceanic and Atmospheric Administration

Alaska Department of Environmental Conservation Alaska Department of Law

United States		, Chen	egn
Department of			ι Λ
Forest Service	aska 🔬	, The) مرک
			A SEC
	egion (×a.	Ň
U ≜ S(Le	States	۴
A THING KERTER			5
· · · ·			$\langle \rangle$
			~
USDA Forest Servic	e, Regional Office, P.O. Box 21628	. Juneau, AK 99802	• •
	Cover Page		
To: Molly McCame	<u>non_</u> Fax No.: <u>276</u>	8717-	
Unit: Enton/Executive			
o	•	•	
From: J. Hay menin		-7871	•
Unit: RID Lands	Verification No.		· · · · · · · · · · · · · · · · · · ·
		J	
Remarks:	the half the worked		r
		-	<u> </u>
tor your Into-	- Ha action 1.m.	Locarter Y	
	- Jother	Doimenia	4
			,
		······	
			•
Total number of pages (excluding cover):	````	
Date Sent:	Time;		

.

•

.

.

.

, PO'llak"NDN"Procest and Request for Stay of Land SalePage --

Kuyédi Thling-git Nation of Alaska œ Legal Research Office **~**~ PO Box 1546 ~ Woodinville, WA 98072 Ph/Fax: (206) 483-9251 Ph/Fax: (206) 362-7725 2 email: wolfhouse@earthlink.net Alaska Tribal Office 2 POB 5531 2 Ketchikan, AK 99901 ō တ February 7, 1997 -00000-Protest and Request for Stay of Land Sale -00000-Re:Purchase of 60,000 plus or minus acres of land from the Chenega Corp. by the US Dept. of Agriculture. 6784 Publish:Release No. 0033.97 dated Feb. 5, 1997, Washington DC 58 To be Filed With Individuals and Agencies involved in the above published transaction: US Dept. of StateSecretary Madeleine Albright US Dept. of InteriorSecretary Bruce Babbitt Chenega CorporationPresident Chuck Totemoff US Dept. of AgricultureSecretary Dan Glickman Under Secretary Jim Lyons State of AlaskaGovernor Tony Knowles US Forest ServiceChief Nike Dombeck IHRAAM, UN Ngo, Roster StatusDr. Y.N. Kly, Director **28AM** UNPODr. Nichael Van Walt Notice You are hereby put on notice that the Thlinadi and the Kuyedi (the Kuiu Kwaan), and certain other Indigenous Mations of Alaska have chosen to exercise their Suzerain Sovereign Trust Responsibilities to protect the Traditional Indigenous Peoples of the Region of Chenega in their just and legitimate rights under Traditional Tribal Law. This Protest and Request for Stay of Land Sale is filed to stop and reverse all action regarding the above named sale of lands, waters and resources which are owned by the Indigenous Chenega Peoples, the Original Indigenous Holders of Allodial Title. The interests and welfare of the Chenega descendants unto the next seven generations and beyond must be protected. Ť **Cause of Protest** The Indigenous Nations Allodial Title predates the Declaration of Independence of the United States from Great Britain, and predates the establishment of any encampments in the Region of Alaska by any European nations or Russia." The title referred to by the Kuyedi and the Thlinadi is not "aboriginal title," as referred to as being extinguished by ANCSA. To be precise, the title held by c~~ the lineal descendants of the Indigenous Peoples of Alaska is "Allodial Title" or Absolute Title," to the soil, the same kind of title generally assumed by the European descendants to be held by the United States. The basis of these statements lies in the fact that the Indigenous Peoples of Alaska have had dominion and possession of their lands and waters from time 卒 immemorial. The assumption that the United States has any valid title in Alaska, and had the legal right to cut a deal with certain members of Alaskas Indigenous People, utilizing ANCSA is erroneous. The Kuyedi Tribal Council and other Indigenous Nations issued a challenge for the United States and/or the state of Alaska to produce a valid title to Alaska lands, waters and resources. None has been produced because none exists. o No persons, corporate entities, nor any state can sell or broker what it does not own or have clear undisputed title to. This includes the United States of ___ America, Imperial Russia and the various ANCSA corporations who are not Traditional Tribal Governments. × Legal investigations into federal archives in Washington DC, concerning the rights of the Kuyedi and other Southeast Alaska Tribes, led to the discovery of what has become known as The Smoking Gun. Documents found prove that the United States never perfected absolute title. Allodial Title to Kuiu Island and the Thlinadi Traditional lands and waters is still held by the Traditional Tribal Peoples of that region. This discovery has direct applications for all the Indigenous Peoples. Tribes and Nations of the Region of Alaska.

The Chenega Corporation does not have the jurisdiction to make binding legal decisions regarding the Traditional lands, waters and resources of the Fraditional Indigenous Peoples of the Chenega region. The Chenega Corporation is attempting to intrude into areas of Sovereign Jurisdiction of Indigenous Nations - areas that are clearly beyond its limited powers as a corporation which owes its existence to the United States. The Chenega Corporation cannot legally broker nor sell any Indigenous lands, waters or resources. An International Tribunal of Original Nations convened in Seattle, Washington on January 8-10, 1997; which Tribunal thoroughly examined the question of Who Dwns Alaska? The published decision is that the US does not have title to Alaska.

In addition to these findings, there is a body of proclamations, documents and statutes designed to govern non-Native and federal agency conduct with regards to Of Indigenous Peoples, Tribes and Nations.

US Guarantees to Indigenous Peoples

@ Statutes Applicable to the taking or selling of Indigenous Lands

The following statutes were designed to govern non-Native and federal agency conduct with regards to Indigenous Peoples, Tribes, and Nations:

2.Address to Indian Leaders by George Washington, first US President (shortly following the passage of the NW Ordinance) outlining the obligation of the United States to protect Tribes from alienation of Tribal lands. President Washington speaking for and about the USA:"....will never consent to your being defrauded, but will protect you in all your just rights... But your great object seems to be, the security of your remaining lands: And I have, therefore upon this point, meant to be sufficiently strong and clear, that, in future, you cannot be defrauded of your lands: That you possess the right to sell, and the right of refusing to sell, your lands: That, therefore the sale of your lands, in the future will depend entirely upon yourselves. But that, when you may find it for your interest to sell any part of your lands, the United States must be present, by their agent, and will be your security that you shall not be defrauded in the bargain you may make...

3. The US Constitution, A. Commerce Clause Sec. 8- Powers of Congress, Item 3.

4. Senate Congressional Resolution 76, Sept. 16th, 1987, 100th Congress

5.Genocide Act Codified under Public Law 100-606, Nov.4th, 1988

6. The Indian Trade and Intercourse Act R.S. 2116 was from ACT June 30th, 1834 (25 US C.ss177.)177. Purchase or grants of lands from Indians. "No purchase, grant, lease, or other conveyance of lands, or of any title or claim thereto, from any Indian nation or tribe of Indians, shall be of validity in law or equity, unless the same be made by treaty or convention entered into pursuant to the Constitution.

≍ ♂ Genocide and Human Rights Violations

The governments of the United States and the state of Alaska have inflicted serious injury upon Indigenous Peoples of Alaska and North America, and continue to do so. Federal and Alaska state officials have embarked upon a course of action designed to eliminate Traditional Indigenous subsistence uses. Alaska state officials have stated in the press and media that they intend to pursue this course with vigor. Referenced injuries include but are not limited to:

Continuous erosion and destruction of Indigenous Peoples land, water and resource base;

, Denial and obstruction of the Indigenous time-honored way of making a living in the "Traditional and Eustomary Way;" therefore forcing the Indigenous Peoples to seek employment in alien trades, in different geographical areas and environments;

Denial of access to Indigenous Traditional and Eustemary Foods and medicines;

Penial and hindrance of access to Indigenous Sacred Sites and Sacred Environmental Sanctuaries; Defacement and physical alteration of said sites; Forced assimilation through dispersal of Indigenous Peoples and the removal of their children from their traditional lands, waters, and resources; therefore compelling the Indigenous Peoples and Nations to forsake their Cultural Heritages and Native Languages and forcing them to adopt an alien language and culture and religion;

Indigenous Peoples are arrested, jailed and prosecuted for harvesting traditional foods;

Imposition of conditions of life that will result in the destruction of the Indigenous Peoples of Alaska in whole or in part;

Elimination of Tribes and Peoples through the US federal recognition process.

In attempts at solving the Indian problem, the US Government ignored traditional Indigenous Governments and Tribal Courts and engineered "federally recognized Indian entities" that are overseen by the Bureau of Indian Affairs. The "federally recognized Indian entities" (or the US version of a "recognized tribe") are social engineering at its worst, puppet organizations created to do the bidding of the US government.

Ñ

ĥ

m

N

o

The creation of federally recognized entities," wrote off Indigenous nations as exactly, and lumped other nations together who historically had been separate This is constructive fraud as well as an ancient ploy of "divide and conquer." (Ref: The constructive fraud was exposed via federal Judge Zillys 1996 decision in the Samish Nation Case. Judge Zilly issued a scathing indictment of the bureaucrat who falsified records and stood in the way of the Samish efforts to gain recognition.)

By utilizing their "federally recognized Indian entities," the US claims to the world community that the US has abandoned it's genocidal actions of the past and - is now dealing honorably with the present day Indigenous Peoples and Nations. The puppet organizations that receive funding and do the bidding of the BIA are ' caught by their programs and in most cases have nothing to do with Traditional Tribal Governments.

Traditional Tribal Governments, like the KUHU THLING-GIT NATION, who truly represent their Peoples, would require a face to face meeting on a "Nation to Nation" basis to discuss and settle differences. We know our lineage, we know our history. We know who we are and where we come from. We don't need non-Natives to socially engineer us. Proper Course of Action

1.Pay the \$34 million to the Indigenous Peoples of Chenega for the oil spill which destroyed much of their water resources and adversely affected their lands and lives.

2.Leave the 60,000 acres under their control so that their People can live like they always have. The funds should be paid to them as partial compensation and restitution for environmental degradation due to the Exxon Valdez oil spill. (It appears that the US is attempting to pay the Chenega Corporation with restoration monies that should have gone to the Traditional Peoples of Chenega in the first place without the sale of their lands, which are their heritage and birthright. What will the seventh generation of Peoples Indigenous to the region have left when their lands and the monies are both generation of Peoples Indigenous to the region have left when their lands and the monies are both generation.

The Peoples Indigenous to lands in question should have been allowed to explore all available options and opportunities for their lands, in an unbiased and unprejudiced manner. They should have been informed that under the SARA Amendments to the Clean Water Act, the Indigenous Peoples are in line to receive restoration monies. They do not have to sell their lands, waters and resources to receive a just compensation.

The \$34 million dollars is not adequate compensation for the losses suffered. It most assuredly is not just compensation for the lands, waters and resources in question. Indigneous land should never be sold. However, to establish fair market value, several independent appraisers of land, water, and resources would have to be employed to establish a true certified value of the lands and properties in question. After all the pertinent data has been gathered and established the indigenous Chenega Peoples would set a base price. A call would then be made for sealed bids from interested parties, which would include representatives from the International Community. The Indigenous Peoples of Chenega would then be in a position to receive many times the paltry \$34,000,000.00 that is being proffered by the US.

Special Notice

84

6.9

99

N

ò

õ

00

• •

ō

ø

ж

Å

SENT

Because of the extensive damages to the eco-systems and natural habitat in the Region of Alaska, the Traditional Indigenous Leaders are laying plans to form an "Investigative Committee" under the terms as outlined in: CERCLA COMPREHENSIVE ENVIRONMENTAL RESPONSE COMPENSATION AND LIABILITY ACT OF 1980 43 CFR Part 11 vol 51--148, Natural Resource Damage Assessments: Final Rule, SARA AMENDMENTS Superfund Amendments and Reauthorization Act, Octoberr 17, 1988, vol.53 No. 34, Commonly known as: THE CLEAN WATER ACT WITH THE SARA AMENDMENTS. The committee will look specifically at the damages caused by the Exxon Valdez oil spill, set a damage amount, which then will qualify for "Rebuttable Presumption."

1.A title search shows that the US never perfected title to Kuiu Island and Thlinadi Lands and Naters in Southeast Alaska and most likely the rest of the region of Alaska.

2. Title remains vested in the Traditional Indigenous Peoples of the Region of Alaska.

3.ANCSA which purported to extinguish aboriginal claims was not a settlement with the Traditional Tribes. It was a deal cut to get at the oil resources of Alaska. The title the Indigenous Peoples have is allodial title, title in fee simple absolute.

Jerry Mander put it well in his book, In the Absence of the Sacred. But just like the Allotment Act, the Indian Reorganization Act, and the Indian Claims Commission Act, ANCSA was a fraud in concept and in execution. It was created by a congress that was essentially acting as a surrogate for US oil, mineral, and fishing companies. In terms of effective, efficient robbery and scale of deception; ANCSA makes the Allotment Act look like a dimestore burglary.

4. The past 500 years have been fraught with intrusions by European immigrants which resulted in continual diminishment of the Indigenous land and water base. The result has been, in far too many cases, the suffering and annihilation of Indigenous Peoples -- many having been completely destroyed and removed from the land of the living... The taking of Traditional Indigenous Landss and Waters, by whatever means, equates annihilation and genocide. Stolen land is stolen land and cannot be sold. Flawed title never improves with the passage of time.

5. The so-called purchase of nearly 60,000 acres of land from the Native Peoples of Chenega in the region of Alaska by the US Government is but another example of the process of genocide being perpetrated on the Indigenous Peoples of Alaska. It is a taking which exemplifies the slick and underhanded dealings of the US

🗠 and its agencies with the Indigenous Peoples and Nations. Without an adequate land and water base the Indigenous Peoples and Tribes cannot survive and be able at to practice and utilize their Traditional Spiritual, Cultural and Tribal Heritage.

We unge the Traditional Tribal Peoples of the Chenega Region to call this land transaction for what it is: a land scam. This attempted robbing denies a ω ~ Traditional Peoples their right to continue as a People, and exercise their Traditional and Cultural Heritage. WITHOUT A SUFFICIENT AND PROPER LAND, WATER AND -RESOURCE BASE NO INDIGENOUS PEOPLES OR TRADITIONAL TRIBES CAN SURVIVE.

As a champion and staunch friend of the environment, we are surprised by the participation of Bruce Babbitt, of the Department of Interior in this land deal. ഗ The cost required of the Indigenous Peoples is unreasonable and much to high. It cannot be denied that statutes are in place to govern non-Native actions. The C---24 law abiding decent Peoples of the World Community are tired of double standards. They are well aware of how we Iraditional Indigenous Peoples and Nations have been and are being treated by the USA Federal and state agencies. Let us clear the decks and start anew with a higher standard of conduct. 07

ð We request you stay and reverse this land sale immediately. Respectfully Submitted this day of February, 1997.

Thlau Goo Yailth Thlee, Rudy JamesKoo Ghaith, Charles N. James, Sr. 5867843 Spokesman for the Tribal CouncilTribal Council Second Chair

What Staw, George Suckinaw James, Jr. Tribal Council Third Chair

m

7:30AM

6-6-

7020

BY:Xerox Telecopier

SENT

AppD"0)-----7058418F3412--

April 8, 1997

Frank Rue, Commissioner Alaska Department of Fish and Game P.O. Box 25526 Juneau, Alaska 99811-5526

2 mailed To Frank Rece to have here take to have here take JUNEAU 5/11

APR 3 0 1997

DEPARTMENT OF NATURAL RESOURCES

John Shively, Commissioner Alaska Department of Natural Resources 400 Willoughby Avenue Juneau, Alaska 99801-1724

Dear Commissioners:

On March 17, the board of the Alaska Fly Fishers, and members of the boards of the Alaska Sportfishing Association and Trout Unlimited, met with Mr. Mike Thompson, of the Alaska Department of Fish & Game, Habitat Division, Mr. Ed Fogel of the Alaska Department of Natural Resources, Division of Lands, and Ms. Laura Bottger of the Alaska Department of Law, Natural Resources Section, to discuss issues arising from the private ownership of most of the lands along the South Fork of the Anchor River, Ninilchik River and Deep Creek on the southern Kenai Peninsula.

Except for the fishing on the lowest reaches of those streams -- which is primarily for salmon and occurs substantially within three small state recreation areas at the mouths of each river -the fisheries for steelhead, dolly varden, rainbow trout, and some of the salmon fishing, are upstream of those state recreation areas. There, private ownership creates a variety of concerns -for conservation of fish and wildlife, for public access and for the quality of the fisheries.

We are now asking you to designate staff to participate in further discussions to see if an inter-agency process and program can be devised to address those concerns.

To give an idea of what transpired at the March 17th meeting, the participants discussed the land ownership patterns, navigability law, and options for addressing the above concerns.

Although the land patterns differ along the streams, generally there is almost no public land upstream of the three small recreation areas. Upstream of those areas, the land is generally in small, contiguous, private tracts. In most instances, the owners built on the bluffs and own the bottom lands. The number of tracts is not overwhelming. But some subdividing is occurring, including some bottom land development. And some assertions of trespass apparently have occurred. Most deeds probably rest upon pre-statehood federal patents. On the South Fork Anchor River, small private parcels comprise nearly all land from the vicinity of the confluence of the North and South Forks at about MP 157 on the Sterling Highway upstream to about MP 164. Upstream of there is the Anchor River/Fritz Creek CHA. Ninilchik and Deep Creek are bounded similarly by small private parcels where those streams parallel Oil Well Road. Upstream, the land is substantially owned by Native village and regional corporations. The local tax assessment maps of the Anchor indicate some surveys go to the middle of the river. That may indicate patents which utilized the pre-<u>Gulkana</u> navigability test, and the deeds may be partially voidable if the <u>Gulkana</u> test were applied. Similar issues may exist on the ANCSA patents if they, too, rest upon pre-<u>Gulkana</u> navigability determinations, but we did not look into that matter.

However, we are not writing to encourage litigation or any adversarial approach.

We encourage quiet, low-key, friendly approaches other than litigation. Although litigation to apply the <u>Gulkana</u> test and thereby to amend many deeds could be worthwhile in some context, such litigation likely would have disadvantages at this point. It would aggravate owners of the deeds and would likely precipitate posting of land, thereby restricting access which currently exists with the generous or tacit consent of nearly every long-term owner. Litigation would be expensive and would be of limited utility. The nature of these fisheries is that the participants utilize trails and engage in a mobile, "hike, walk and wade" fishery, rather than a stationary fishery. The activities are not confined to submerged lands between the ordinary high water marks. Furthermore, such litigation would address neither the habitat issues that arise out of concerns for the riparian corridors or the issues that arise out of a need to maintain the character and quality of these fisheries.

We hope that your agency will participate in further discussions to address other options. We came up with four.

First, we suggest that ADF&G and DNR develop a program to but allow and encourage donors of conservation and access easements or fee simple to obtain tax benefits through reductions in appraised values, through the deductibility of charitable contributions from income taxes, through the estate tax system, and through similar devices. We assume DOL might help in designing such a program.

Second, we suggest that the agencies consider whether <u>Exxon</u> <u>Valdez</u> monies under the Trustee Council could address some of the habitat and access issues. We encourage agency staff to consider these lands in terms of restoration/replacement for injuries to resources and active and passive uses. For reasons we can discuss, we suspect these lands merit a high priority, if a goal were to achieve conservation corridors to benefit a variety of resources and active and passive uses. We could support funding by the Council of ADF&G-supported proposals to assess cumulative impacts of timber harvest, timber roads and subdivisions on resources and use values in the Ninilchik and Deep Creek drainages, if such studies can underpin agency actions on timber or decisions by the Council to seek restoration/replacement corridors in the drainages.

2

Third, we suggest that DNR use the Kenai Area Plan planning process to identify a pool of "trading stock", composed of state land or timber rights where habitat and public use values are low, and that such trading stock be offerable to owners of riparian and adjacent corridor land in exchange for conservation and access.

Fourth, we suggest that the Administration prepare legislation to add a surcharge to sport fish licenses to fund acquisition of access and conservation on riparian and corridor lands and that such a fund be a separate account within the Fish and Game Fund.

That summarizes our discussions of March 17.

We hope that you see such inter-agency discussions with the public as useful. We hope you will assign a staff person, so that discussions can proceed further. If a program develops, it might be useful to seek broader public support, from entities such as Fish and Game Advisory Committees and the local chambers of commerce, which have been helpful in the past on such matters.

We would appreciate your thoughts. Thank you.

Sincerely yours,

Mike Malone, President ALASKA FLY FISHERS P.O. Box 871701 Wasilla, Alaska 99687 (907) 746-3474

Dennis Randa, Chair ALASKA STATE COUNCIL OF TROUT UNLIMITED P.O. Box 3055 Soldotna, Alaska 99669 (907) 262-5454

Phil Cutler, President ALASKA SPORTFISHING ASSOC. P.O. Box 24-1847 Anchorage, Alaska 99524 (907) 243-4667

Vin Stubbs, member, Alaska Fly Fishers; Board Member, Alaska Wild Trout Chapter, Trout Unlimited 3311 Starboard Lane

Anchorage, Alaska 99516 (907) 345-6676

Jeff Farker, V.Chair, Alaska State Council of Trout Unlimited; Board Member, Alaska Sportfishing Assoc.; member, Alaska Fly Fishers 500 L Street, Suite 502 Anchorage, Alaska 99501 (907) 272-6696

Fred Klouda, Board Member Alaska Sportfishing Association; member, Alaska Fly Fishers 6324 Air Guard Road Anchorage, Alaska 99512 (907) 243-3216 JP c: Mike Thompson, ADF&G/Habitat Ed Fogel, ADNR/Lands Laura Bottger, ADOL

40:23

33(

de.

cc: Governor Tony Knowles Janet Kowalski, Director, ADF&G/Habitat Div. Kevin Delaney, Director, ADF&G/Sport Fish Div. Jane Angvik, Director, ADNR, Lands Molly McCammon, Executive Director, EVOS Trustee Council Lance Trasky, Regional Supervisor, ADF&G/Habitat Mark Kuwada, ADF&G/Habitat Bruce Talbot, ADNR/Lands Doug Vincent-Lang, ADF&G/Sport Fish

. . .

April 5, 1997

Molly McCammon, Executive Director EVOS Trustee Council 645 G. St. Suite 401 Anchorage, AK. 99501-3451

1997

EXXON VALDEZ OIL SPILL TRUSTEE COUNCIL

Dear Molly,

Thankyou for your April 1 letter to me regarding my request, for over four years, that the Trustee Council commission a truly independent, credible, and comprehensive assessment of EVOS science. Your announcement that the enormous government EVOS science program has already been independently, comprehensively, and credibly reviewed is great news. I, and many others, were unaware of this. I have been waiting for the answeres to many questions concerning the program, and I am elated that your independent, comprehensive, and credible review can now provide them.

In light of your assertion that "no other research program in the country has this much independent scrutiny" and that you have "independent reviewers who are familiar with the entire program", I would appreciate receiving their and your detailed answeres to the following questions:

1. Precisely how have your research results been used to aid the recovery of the injured ecosystem? Please provide me with your review's itemized list of exactly what restorative management decisions have been made based on your research, by which agency, and at what date. Please attach copies of each and every such decision.

2. What is the total amount of public funds that have been expended to date on government EVOS research? Please provide me with your review's itemized accounting of all such expenditures, including all equipment that has been purchased using EVOS funds, what its ultimate disposition has been, and how the present use of that equipment is benefiting the recovery of the injured ecosystem.

3. Precisely what amount of public funds were taken out of the settlement as reimbursements to the State and Federal governments for damage assessment and restoration planning, response and cleanup costs, and litigation costs? Please provide me with an itemized accounting of all such expenditures, and your review's assessment of the efficacy and legitimacy of these expenditures in fulfillment of the U.S. District Court ordered Consent Decree.

4. To what extent have settlement funds within your control gone to fund activities that were either ongoing or were contemplated to be funded before the spill occurred? That is, exactly how much money did you spend on efforts that would reasonably be considered to be normal agency repsonsibilities? Please provide me with your review's detailed accounting of this issue.

5. What is your review's conclusion regarding the allocation of funds between various components of injured ecosystem research? Please provide me with your complete assessment of the issue of balance and inclusion in your research program - i.e., what significant questions were not addressed, what insignificant ones were?

Molly McCammon Page 2.

6. What has your comprehensive, independent review concluded concerning issues such as agency bias, conflict of interest, duplication of effort, openness and competetiveness of the RFP process, and general fairness in the conduct of your research program since March, 1989? Please provide me with the detailed results of your assessment regarding this issue.

7. Precisely how much money have you provided out of the settlement in overhead to your own agencies? Please provide me with an accurate accounting of all overhead allocations you have made in the purported interest of restoration.

7. Considering the level of funding allocated and the overhead rates charged, were the results of each individual project you sponsored commensurate with the funding provided? Please provide me with your review's detailed assessment of this issue.

8. Precisely how has the Department of Justice, the Alaska Department of Law, and Exxon influenced your science program? Was it in the public interest to keep early NRDA results confidential? Had the NRDA case gone to trial, would your scientific results have been provable and defensible? Please provide me with your detailed assessment of this issue.

9. Did your government science program provide sufficient scope and rigor to support the 30,000 or so privant plaintiffs, as you had agreed in your out-of-court settlement with them? Please provide me with your review's assessment of this inportant legal issue.

10. Precisely what mechanism have you established to monitor the compliance of any future expenditure of settlement funds with the U.S. District Court ordered Consent Decree by which you are operating? What accounting proceedure have you established by which the public and the court may determine that all such expenditures - i.e., at the Alaska Sea Life Center, from the Restoration Reserve, etc. - are in accordance with the court's order?

11. Given the results of your ongoing, comprehensive, credible, and independent review, what have we as a society learned from this disaster and how should we as a society respond better next time? Precisely how has your enormous expenditure of public funds helped to advance the present human condition? Please provide me with your detailed review of this, the ultimate question.

I am elated and excited that you will be able to immediately provide me with all of the above information, as a result of your existing review process.

Anxiously, Sterio

Rick Steiner, The Coastal Coalition 9940 Nearpoint Dr. Anchorage, AK 99507

DECEIVE APR 1 4 1997 4/5/97 VINCENT McCLELLAND P.D. BOX 797 791 KEENE VALLEY, NEW YORK 12943 EXXON VALDEZ OIL SPILL 518 576 2281 TRUSTEE COUNCIL Acan Exron Truster Council I have read in the Varion materials you have sent That you are in the process of benjing, land from Tatitlek Corporation. E ann land in Landlocked Bay and have beelt a cabin there. I an viry interested in Juding out what is sping on and how it will impact my ownership in Landlocked Bay. 1. Plane sud a map showing what is being purchased, and how (fee, easement, etc) ? what price has been established 3. Who will own the easement fee its this land? \sim 4. Are you instructed in purchasing my land? 5- will the land he surveyed? Please send as much in Joraation as you can. harkeyon Success Ving Millel



REPRESENTATIVE ALAN AUSTERMAN Alaska State Legislatu

P.O. Box 2368, Kodiak, Alaska 99615 (907) 486-5930 • Session: State Capitol, Juneau, Alaska 99801 465-2487

přil 2, 1997

Exxon Valdez Oil Spill Trustee Council 645 "G" Street, Suite 401 Anchorage, Alaska 99501-3451

EXXON VALDEZ OIL SPILI. TRUSTEE COUNCIL

Council Members:

Recently I received a copy of a petition from a broad spectrum of Kodiak voters generating concern and demonstrating support regarding the recent nomination for purchase of Long Island from Leisnoi Corporation.

I understand that this parcel is currently ranked as "moderate" in the Small Parcel Habitat Protection Process. According to the sponsoring agency, Department of Natural Resources, those parcels ranked as high and moderate in the comprehensive habitat protection process, are more likely to be purchased. I understand that the Trustee Council when meeting several weeks ago, authorized the department to conduct an appraisal of the Long Island parcel. The community support for this purchase, as witnessed by the 300 signatures on the petition, is very strong.

I would like to add my voice in support of this proposal. Long Island has long been a favorite recreational spot for Kodiak residents, and it is a valuable wildlife habitat. Purchase by the Exxon Valdez Oil Spill Trustee Council will ensure the protection of this area from logging and other commercial uses and allow for continued recreational uses by the residents of the community.

Thank you for your consideration and attention to this opportunity for Kodiak and the Trustee Council.

Sincerely.

Alan Austerman Representative District 6

cc: Dave Kubiak

Exxon Valdez Oil Spill Trustee Council 645 G St. Suite 401 Anchorage AK 99501-3451

D)ECEIVE **R** 2 4 1997

3/19/97

Dear Council,

EXXON VALDEZ OIL SPILL TRUSTEE COUNCIL

Congratulations on concluding the deal to add lands to Kenai Fjords National Park! Acquiring these parcels for Kenai will make the park and its resident wildlife much more secure in the coming years.

Please negotiate similar agreements with Port Graham and other corporations that own critical parcels within the spill damage zone!!!

ALASKA LANDS NEED TO BE SAVED FOR FUTURE GENERATIONS OF PEOPLE AND WILDLIFE!!!!!!!!!

THANK YOU William Nichols 14 TISBURY CT. BALTIMORE, MARYLAND 21236 MAR-25-1997 07:41 FROM DILLONS 67

25 march 1997

Exton Valdez Oil Spill Truster Council 645 & Street, Suits 401 anchorage, Ak 99501-3451

Dear Trustees,

By Forsimile

& congratulate you on concluding the agreement to purchase 30,000 acres on the Konsi F jords coastline hold by EBC. acquiring these parcels will make the park and its reaident wildlife much more secure in the coming years. attention should now be directed to the Port Graham portion with a similar agreement. Rectoration of the resources so horribly domoged has always been one of the goals of the settlement fund. Extending the part to its "desired" loundary, so that it remains free from development, would be an ideal way to meet this goal. Thank you for the opportunity to share my thoughts on this matter.

Sincerely, Robert E. Gutkowski

2527 Fajon Court Topeka, Konsas 44405-208627

TOTAL P.01

K iak Island Resident Pet in D 臣C臣IV臣D for the Purchase of Long Island by the Exxon Valdez Oil Spill Trustee Council TRUSTEE COUNCIL We, the undersigned, do hereby strongly urge the Exxon Valdez Oil Spill Trustee

VVe, the undersigned, do hereby strongly urge the Exxon Valdez Oil Spill Trustee Council to purchase Long Island for its outstanding wildlife and and recreational value from its owners, the Lesnoi Corp.

We understand that in purchasing Long Island, the Exxon Valdez Oil Spill Trustee Council will be protecting it from development (i.e., logging) and for the continued recreational use by the residents of the Kodiak Island community.

Printed Name	Signature	Address
JESS FORD	An Ford	2712 HILARY KODIAK 99615
STEVE OBRIEN	Stere Dinin	SR BOK 7010, Kodiak 99615
John W. Powery I	Man Si failingt	772D LAKE LOUISE DELE, KUDEAK 99615
John F. Eaton	John F Estor	4093 Parkside Dr. Kodiak AK. 99615
JIM KELLENBERGER	James a.Kelly	727 E SOUTH Alyceka KODIAR ALC 99645
GREGORY D. FISHER	Hugog H. Fish	2646 DAKEVIEN DR. KODIAK AK. 99615
g. D. Stevens	Moth-	11500 Dells Flets Rd, Kodiate Ak 97615
Hal Long	Hel Jong	Box 2065 Kodiah All 99615
LARRY KEEGAN	Sarra plegar	BOX 1956 KODDAK AK. 99615
Markell Annison	makel (and_	P.D. 4156 Kodink All 99615
Pamela Jamisen	Pamela a Jamos	1) 1) 1) H
Daniel W. Perhance	Davides, Perham	PO BOX 959, Kidiak, Alk 99615
JOUN R. MILLER	Sta KILL	1217B SELIEF LANE KODAK AK 99615
MARKS. Morta	RI-ANL	458 Curlew WAY, Kodiate AK
BJBABNEW	15 Balence	POB 3178 Kodeak AK 99615
REISENHAUER	PREL	P.O. 01705 KODIAK, AK 99615
		
		
	· · · · · · · · · · · · · · · · · · ·	
· · · · · · · · · · · · · · · · · · ·		
	-	
·		
<u> </u>		
·		
· · ·		

PHONE COMMENT LOG Affiliation Phone Address Name 486-6129 udy Lucas Linisk Add to mailing list? Yes ____ No ____ Newsletters only ____ Technical Docs + Date of call: ______ Comment taker: Eric Myers Subject of comments: Bssible homination of lands, owhed by Lesnoi, near Chiniak Comments: Judy Lucus called and expressed her desire to see and in the vicinity of Chiniak (near Fodiale) protected through the Truttee Council habitat protection process. Mr. Lucas has been working with staff at the lesuoi Corporation who have informed her that bener has. several thuring acres of land that could poisibly be to the state or federal government perding approval to proceed with a nomination of these lands when the Leshi Board of Director next meets, 1:

• :

March18, 1997



Exxon Valdez Oil Spill Trustee Council 645 G.St. Suite 401 Anchorage, AK 995014-3451 EXXON VALDEZ OIL SPILL TRUSTEE COUNCIL

I just wanted to take a moment to congratulate the trustees on concluding the agreement to add the crucial areas around Kenai Fjords to the National Park Service. Acquiring these parcels for Kenai Fjords will make the park and its resident wildlife much more secure in the coming years.

I still urge the council to negotiate similiar agreements with Port Graham and other corporations that own critical parcels within the spill damage zone. In this way it can remain free from further developers and its resources can be restored.

Thank you, Denise Erickson 1376 Airport Rd. Muskegon, MI 49444

Nanwalek I.R.A. P.O.8028 Nanwalek, AK 99603-6628

2.75

Frank Rue, Commissioner Alaska Department of Fish & Game 1255 West 8th Street Juneau, Alaska

Dear Trustee Council,

I as a: council member, resident, community facilitator, and P.A.G. member feel ever so strongly that each community has a repository. These repositories would: benefit, possibly create some employment, grant researching, community ownership, cultural building and self esteem. I am supportive of scenario one.

We as the P.A.G. and the Trustee should support the seven communities that want the repositories. If we are purchasing land it only seems fair we help the oil-spill impacted Communities.

The artifacts that belong to the communities have a way of reviving the past to many of our people. As I sat at the last P.A.G. meeting there was reference made about how many artifacts each community had, which mostly consisted of "flakes." My thoughts reminisced of bidarkas paddling to the shore as one of our past elder stepped out with his grandfather to hunt, gather, collect firewood, if needed, made tools and slept in a barabara. One of those "flakes" could have been theirs, or any of our ancestors. These memories and artifacts are what we have left of our past. We need to pass on what we can to our children and future generations, so please help us.

Sincerely yours,

Nancy M. Yeaton Natural Resource\EVOS C.F.

cc: Steven Pennoyer Deborah Williams-Bruce M. Botelho Frank Rue Michele Brown Phil Janik

1.

Qutekcak Native Trit

Changing the tides, in harmony with our peop..., "and and heritage. P.O. Box 1467 Seward, AK 99664 (907)224-3118 Fax 224-5874

Resolution NO. 97-02

Requesting

Funding in support of the Comprehensive Community Plan for the Restoration of Archaeological Resources in Prince William Sound and Lower Cook Inlet

WHEREAS, A \$900 Million Fund was set up as a result of the 1989 Excon Valdez Oil Spill to address the problems of injured and diminished natural resources and to institute a restoration program to aide in this process; and

WHEREAS, the Alaska Native Villages in the oil spill impacted region have suffered a tremendous loss in subsistence resources, cultural ties with the land, increased social ills due to the devastation of the oil spill, and loss of archeological resources due to vandalism and looting in various archaeological sites; and

WHEREAS, the Excon Valdez Oil Spill Board of Trustees was established to address these and other issues directly related to the restoration of the resources

and is comprised of federal and state government representatives that have these recovered artifacts; and

WHEREAS, the return of Excon Valdez Oil Spill artifacts to the local communities is important both to Natives living in the region as well as Natives who trace their ancestry to the region; and

WHEREAS, the Excon Valdez Trustee Council members have recognized the need to support long term curation for the archeological collections in the spill area and also have recognized the desirability of keeping collections near their origin.

WHEREAS, at present, none of the Native archaeological collections obtained during the spill response, damage assessment, or restoration are stored within the project area.; and

WHEREAS, the communities have all voiced an opinion that they support scenario one, listed in the Comprehensive Community Plan in question; now, therefore be it

RESOLVED that the Qutekcak Native Tribe support scenario one listed in the Comprehensive Community Plan for the Restoration of Archaeological Resources in Prince William Sound and Lower Cook Inlet.

Adopted by the Qutekcak Native Tribal Council this day of March 11, 1997.

Arne Hatch, Vice Chair for Kenneth Blatchford, Chair

QUTEKCAK NATIVE TRIBE ging with the tides, in harmony with our people, 1 PO Box 1467 Seward, Alaska 99664 Phone 907-224-3118

vid heritage Fax 907-224-5874

	FAX COVER SHEET
•	TO: Cherie
	DATE: 3/12/97 NUMBER OF PAGES
	MESSAGE: Please forward to Mally Milanay
	- P.A.G. Evos mister Come. I Tanyone also that should have it.
·	- thank you.
127 .11	
Melli	4. A kept a copy of the.
00 40	in warde to held it for this
· 11	in market a copy of the. mixt nita phil conformed
Pilers	mixt mita phil cendic out
Pilers	mixt nita phile couge out
PAG's	mixt nita phile cende and 5 mitg summing of Ma
PriG's	mixt nita phile cende and 5 mitg summing of Ma
PAG's	mixt mita phil cendic out
PriG's	mixt nita phile cende and 5 mitg summing of Ma

(1

x

	Affiliation	· Pho	one	Addr	ess	•
Ken Kedzior	public			RR.I BO	X 146A	
		•	- 5	mith fie	Id, IL. U	14
		· · · · · · · · · · · · · · · · · · ·				
Add to mailing list? Yes	s No	Newsletter	s only	_ Technic	al Docs +	
Date of call:	97.	_ Comment ta	ker: <u>Ta</u>	n	- - -	
Subject of comments: _	purchas	e of 49,0	no acr	es in	Kenai	
Fjords Park					· .	
Comments:						
He se	upports					
him to pre	serve th	e addit	ional	park.	lands	
He's been to	the park	before.	s tra	veis to	alaske	a'
quite a bit.			· .			
money put.	to good	use .	It's M	nponta	ent to	
him to have						
•		•	· ·		*	
wildlife +.	for so cre	ation.	د ۱۰۰۰۰۰۰۰۰۰۰۰۰۰۰۰۰۰۰۰۰۰۰۰۰۰۰۰۰۰۰۰۰۰۰۰۰		• •	<u> </u>
		, 			. ·	
	• • • • • •	1	• •	ан ал А		
· · · · ·						
· · · ·	,					
<u>,</u>	- <u> </u>					
1		· · · ·				
3		· · ·				
5		· · · · · · · · · · · · · · · · · · ·				
<u>.</u>		· · · · · · · · · · · · · · · · · · ·				
						······································

.

PHONE COMMENT LOG Affiliation Phone Address Name au -4656 486 21 E Resard mmes Codiak Add to mailing list? Yes ____ No____ Newsletters only ____ Technical Docs + . 10,1997 Comment taker:_ Date of call: Mar 1 ONL DA 1 Subject of comments: ____ & AA music Comments: 011 IIIN. more public noont. acca UNO

Valdez Trails Association P.O. Box 1540 Valdez, AK 99686

eceive 0 1997

The Exxon Valdez Trustees 645 G Street Anchorage, AK 99501

EXXON VALDEZ OIL SPILL TRUSTEE COUNCIL

Re: Purchase of the Blondeau property in Valdez

Dear Trustees:

At the January 14, 1997 meeting of the Valdez Trails Association, the membership voted unanimously to support the acquisition of the Blondeau property at the mouth of Mineral Creek by the Exxon Valdez Trustees Council.

Besides providing important winter and summer habitat for waterfowl, shorebirds, river 'otters, sea otters, and harbor seals, the area would provide local residents and tourists with undeveloped beach access to Port Valdez. In the past, Mr. Blondeau at times has granted permission to kayakers and other local recreationists to use his property. They testified at the meeting to its value as a picnic area, wildlife watching area, and kayak launching and haul-out area.

We encourage you to pursue this offer.'

Sincerely,

Frank Cook President

THANK YOU FOR YOUR CONSIDERATION OF THIS AREA. IT IS A VERY NATURAL SITE WHICH OFFERS A SAFE LAUNCH OF A DANGEROUS RIP CLOSER BYPASS TO TOWO. PLEASE CALL ME WITH ANY QUESTINS VOU MAY HAVE - CM 835-2551



Exxon Valdez Oil Spill Trustee Council 645 G Street, Suite 401 Anchorage, Alaska 99501-3451

EXXON VALDEZ OIL SPILL TRUSTEE COUNCIL

Dear Trustees,

We have just become aware of the effort to preserve the unique natural resources of Long Island which is located near Kodiak. My wife and I lived in Alaska in the late 80's and have just returned upon my retirement from the US Army Corps of Engineers.

We reluctantly left Alaska just after the Valdez oil spill and followed the events that subsequently occurred from our vantage point in the "lower forty eight". We had intended to return to the "Great Land" but were sadden and concerned with the events as depicted in the national press and felt that many of the reasons for our return were no longer valid.

We visited Kodiak in the summer of 1995 and were pleasantly surprised that much had been done to repaire the damage from the Oil Spill and made immediate plans to return to the State. We have lived here since August of 1995 and expect to live here many more years.

The attributes of Long Island are the attributes that brought us back to Alaska and their preservation is essential to their enjoyment of future generations. We have observed the impacts of development and exploitation that have occurred where protection was not provided. It would be criminal for that to occur to Long Island and with out purchase and protection it is certain to occur.

We urged you to purchase Long Island, not just for the residents of Kodiak, but for all citizens of Alaska and all people who are moved by Alaska's unmatched beauty.

Sincerely, Jenda M. Clinictia

Glenda M. Christian

Samuel P. Christian

March 6. 1997 13.52 Inler Place Anchorage Alaska 99501 Dear Jony I take my for-ily to theme for the Show Birds was formed una ve all enjoyo One O at au- favorike bind unteling and playing areas is along te Homer Spite Mease protect This area by using Exer Valdor settler money to purchase pidelady along te spit and Belaga Slongh Sincones Martin Deboran David Marh Hausen FAX NO, 9072671267 P. 01/01 ODA MJA MA 31:11 UHT 70-30-90 MA

CHENEGA IRA COUNCIL P.O. BOX 8070 CHENEGA, ALASKA 99574 TEL-907-573-5132-FAX-907-573-5120

P. 001

March 5, 1997

Public Advisory Group EVOS Trustees Council Anchorage, Alaska

8/5/97 12:59 PM

Public Advisory Group Members

Macintosh

Chenega Village IRA Council and the residents support scenario number one, local repository facilities in each of the seven Chugach villages. The repositories would be used for curation and display.

The EVOS Trustees should reserve \$500,00-\$1,00,000 per community. We feel this is a small price to pay to preserve the Native Culture and Heritage in the Oil Spill Region.

The Tribes should decide among themselves, where the artifacts should be returned.

EVOS and the State and Federal Agencies should fund the final planning stages to assist the communities in preparing their local facility plans.

The Restoration Reserve should not be given to any group and should be held in reserve for future restoration.

Sincerely yours Donald P. Kompkoff Sr President IRA Council.

cc: Patty Schallenburg, CRRC Dr. Lora Johnson ,Chugachmiut Chugach Village Councils

NATIUE UILLAGE OF EYAK P.O. BOX 1388, CORDOUA, ALASKA 99574 TEL 907-424-7738/FAX 907-424-7739

March 4, 1997

Public Advisory Group Exxon Valdez Oil Spill Trustees Council 645 G Street, Suite 401 Anchorage, Alaska 99501-3451

PAG Members

Concerning the EVOS Archaeological Restoration planning for PWS and Lower Cook Inlet.

Our Tribe supports Scenario number one, Local repository facilities in each of the seven Chugach Communities and possibly one in Seldovia. These repositories would be used for curation and display.

We think the Trustees should reserve or set aside \$500,00- \$1,000,000 per community. With the hundreds of millions EVOS Trustees Council is spending to buy Native Corporation lands, we feel this is a small price to pay to help preserve Native Culture in the oil spill region.

The Tribes would decide among themselves, where the artifacts should be returned.

EVOS and the State and Federal Agencies should fund the final planning stages to assist the communities in preparing their local facility plans.

Concerning the Restoration Reserve.

We feel this money should be held in reserve, until the damages from the Exxon Valdez oil spill are restored. This money should not be given to the University of Alaska or any other group.

Sincerely yours Bob Henrichs President, Traditional Council

PHONE COMMENT LOG Phone Affiliation Address Name Elliot Murry NDI. oria Add to mailing list? Yes _____ No _____ Newsletters only _____ Technical Docs + _____ 3/4/97 Comment taker: Kebecca Date of call: ____ English Kay Subject of comments: ____ Comments: Please 49,000 acres within per the Hack. National KI -115Y J ι. ŧ

Rebecca Williams

From: Catrina L Ciccone Sent: Monday, March 03, 1997 9:59 AM To: Rebecca Williams Subject: Land Purchase

I support the purchase of inholdings in the Kenai Fjords National Park this purchase is imperative to maintain the health of the park and its inhabitants. Although I have never visited your beautiful state of Alaska, it has been my dream to do so ever since I was little - please ensure it will still be beautiful when I get the chance to come!

Thank you!

Catrina Ciccone

Rebecca Williams

From: 'TRawson@aol.com' Sent: Saturday, March 01, 1997 1:58 PM To: Rebecca Williams Subject: Alaska's Kenai Fjords National Park

Dear EVOS Trustee Council,

I write to express my great concern that the 49,000 acres of inholdings within Alaska's Kenai Fjords National Park owned by the English Bay Corporation are purchased and incorporated into the national park. I want access to the coast and all wildlife protected.

This acquisition is critical to the integrity of this pristine and rugged national park. The remote coast of Kenai Fjords National Park is a wild country of glacier-carved valleys filled with ocean water, mountain goats, thousands of seabirds and marine mammals, waterfalls, and hanging glaciers.

This presents an opportunity to preserve preciously rare pristine land for future generations. I trust you will do the right thing and protect this land!

Respectfully, Troy Rawson

trawson@aol.com 3328 E. 13th Ave. #9 Denver, CO 80206 Eric Myers

From: To: Subject: Date: Oil Spill Public Info Ctr Eric Myers Acquisition of Long Island (fwd) Wednesday, February 26, 1997 9:29AM

Date: Wed, 26 Feb 1997 07:25:57 -0900 From: David Kubiak <mythosdk@ptialaska.net> To: ospic@muskox.alaska.edu Subject: Acquisition of Long Island

Dear EVOS Trustee Council,

I have undertake to gather signatures on a petition to encourage the purchase of Long Island, Kodiak. Thus far I have something over 330 signatures. The local paper is going to publish an article regarding this possible purchase, and I hope that this will increase the number of petition signatures. So far this has been a very low key petition drive, which is not part of any organized movement, though this could change.

This is intended as a heads up to you, and if you have any concerns or suggestions, they would be appreciated.

Dave Kubiak





PHONE COMMENT LOG Name Affiliation Phone Address Withrow Mark. 4810-10065 Kodiak, AV Add to mailing list? Yes ____ No ____ Newsletters only ____ Technical Docs + ___ \mathcal{Q} _ Comment taker: <u>Klb</u> 25 Date of call: ____ Land Durchases Subject of comments: _ Comments: hank buying Nou and ermination oun DOV nothing deal Viend NØ re INTOM Mr. Stratman escrow unti l lesnor and t He also NOMCES out hur di land ong els purchase

PHONE COMMENT LOG Affiliation Phone Address Name Mary Bodell Unshington, Add to mailing list? Yes ____ No ____ Newsletters only ____ Technical Docs + __ 2/21/97 Comment taker: <u>Rebecca</u> Date of call: _ Subject of comments: English Bay, Comments: the surchase of the inholdma Supports Shed le one day, wants ke to Ulset ALX0. the phoneline and animals profected . -----1 . . 1.

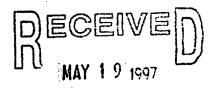
PHONE COMMENT LOG Name Phone Address Affiliation oretta loan Chamberg 01 Add to mailing list? Yes ____ No ____ Newsletters only ____ Technical Docs + ____ 2/21/97 ____ Comment taker: Kebecca Date of call: Bay nourt. Subject of comments: ___ Comments: the ourchase land om EN DOYA Sau \$70m wan animal A Q J and shore land The. Kona ζ, Horia Δ OYO

Exxon Valdez Oil Spill Trustees 645 G Street, Suite 401 Anchorage, AK 99501-3451 John Nevelus 14839 Preston Park Dr. Houston, Texas 77095

Dear Sir:

I am requesting that you pursue land acquisition agreements with Port Graham and other Native Corporations that own property within national parks in the spill zone.

Sincerely John Nevelus



EXXON VALDEZ OIL SPILL TRUSTEE COUNCIL

6 smeet suite 401 Anchorage AK 9 11-3451 Exxon Valdex Oil Spill Trustes It was nice to finally A of good neuro about environmental hear a bit notection work with nature The add decisions She encouraging activities you've been up to and she encouraging activities you've been up to and ask of you to keep persuing land acquisition agreements with Port Shaham 9 other Native corporations that own property within national Honal The spe e in THAN 48126 ECE MAY 1 9 1997 Ms. Stacey Wesala 5131 Neckel St. EXXON VALDEZ OIL SPILL Dearborn, MI 48126 TRUSTEE COUNCIL

To: Expon Valdez Oil Bpill Trustees. I am writing to you in requests, and I would like you to pursue land acquisition agreements with Port Graham and other Native corporations that own property within national parks in the spill zone.

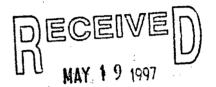
D)ECEI MAY 1 9 1997

Sincerely, games Horan

EXXON VALDEZ OIL SPILL TRUSTEE COUNCIL

IAMES HORAN 8 E ST 🕇 🗛 HARLESTON, SC 29403

EVOATruptees, 5/13/97 Il am curiting to you to ask you to fursive land acquiradion agreements with Port Graham and others whom own property authin National Parks in the spill zone. Thank you Marc & Monig 2319 32Nd 5T. Non Dugo, CA 92104



EXXON VALDEZ OIL SPILL TRUSTEE COUNCIL

Dear Quistees

5/14/97

Ite avasking you to pursue land acquisition agreements with Port broken and other Native Corporations that own property wetter Notional Parks In the epill zone. It & thenk it is important that the integrily of the parks be pre-served and that the spell monies be used for Hesepugoses

Sincerely Carl + Polous alasterks

BUILDING HOUSES, BUILDING HOPE

Carl and Dolores Alsobrooks 7668 Charlton Rd Johannesburg MI 49751-9616





EXXON VALDEZ OIL SPILL TRUSTEE COUNCIL

1120 Huffman Road #362 Anchorage, Alaska 99515

May 15, 1997

EVOS Trustee Council 645 G Street Anchorge, Alaska 99501

Gentlemen:

I am writing to request that you purchase as much land as possible from the Eyak and Afognak Joint Venture corporations. Particularly in the forest surrounding Paul's and Laura Lakes on Afognak Island.

Thank you for your attention.

Very truly yours,

(Mrs.) Donna White

P.O. Box 2400 Homer, AK 99603 May 16, 1997

Y 2 8 1997

EVOS Trustee Council 645 G Streeet Anchorage, AK 99501

EXXON VALDEZ OIL SPILL TRUSTEE COUNCIL

Dear Trustees,

Thank you for protecting several of my very special places including extremely important habitat on Kodiak and Afognak Islands, recreation land on Shuyak Island, and recreation land north of Homer soon to include Overlook Park.

I would like to encourage you to continue your negotiations with Afognak Joint Venture to protect what remains of some very valuable salmon and bear habitat surrounding Pauls Land and Laura Lake on Afognak Island. I have spent the best trips of my life exporing the Kodiak Island archipelago each summer for the past eighteen years. I have often marveled that our political leaders had the foresight to protect the Kodiak National Wildlife Refuge and have as often been distressed to see what has happened to the inholdings and adjacent land. We now have a last chance to protect what remains of a once-magnificent forest. Please pursue this opportunity to save this important habitat for the bears, the salmon, and people like me who thrive on its wellbeing.

Thank you for your consideration.

Sincerely,

Mary Spisured

Mary Griswold

Homer gets top of its wish list



State lawmakers reached agreement Sunday on a \$2.4 billion budget for fiscal year 1998, including \$100 million in capital projects that will spend more than \$8.5 million for the lower Kenai Peninsula.

Claiming victory in their efforts to shave spending by at least \$60 million they actually cut \$63 million — the Republican-led majorities in the House and Senate left Juneau two days early, finishing business late Sunday night. The state's 120day session was scheduled to end Tuesday.

The \$8.5 million set aside in the capital projects on the Lower Peninsula includes more than \$7 million for projects specific to

...Legislature approves \$2.4 billion budget

Thursday, May 15,

1997

FROM PAGE ONE

Homer, according to information from Sen. John Torgerson.

Those projects include \$775,000 to design, build and improve the Homer ferry terminal, and \$279,000 for the acquisition of Overlook Park, which is contingent on an agreement between the state and Kachemak Bay Conservation Society for monitoring and cleaning the park.

The legislature approved Homer's No. 1 capital request — \$500,000 for a new water storage tank on Skyline Drive — and \$281,732 for Homer Senior Citizens Inc.

The state capital budget will spring loose some \$500 million in federal funds, particularly for transportation. Road projects include \$3.32 million for rehabilitation of the first 3.7 miles of East End Road, \$335,100 for boardwalks along Mud Bay and \$1.56 million for a pedestrian pathway along Homer Spit Road.

The Homer Deep Water Dock will get upgraded fenders with \$102,487, the city gets \$46,978 in supplemental appropriations, and the Kachemak Bay Branch of Kenai Peninsula College will receive \$200,000 for refurbishing the Homer Intermediate School building as a temporary campus and furthering the effort to build a new campus in downtown Homer.

"I'm thrilled to death," said City

Manager Patti Whalin. "Our delegation worked very hard. I'm very pleased."

Whalin said the capital budget contains more than she thought possible back at the beginning of the session. She said it helped having lobbyist Norm Gorsuch in Juneau to watch various bills and to keep an eye on what is in and what is not in the budget, and to stay atop events minute by minute.

Other projects in District 7 include \$350,000 in Exxon Valdez oil spill money for Nanwalek for restorations of resources or services; \$300,000 to build a second story on the fire-damaged portion of Ninilchik Elementary/High School; \$100,000 for expansion of Anchor Point's water system; \$309,900 in Alaska Department of Transportation funds for work on the Sterling Highway entrance to Skyview High School; and \$25,000 for Seldovia for city office repairs. Kachemak City will get \$55,472 for a baseball field.

Also likely to benefit the Lower Peninsula is \$482,768 to the Kenai Peninsula Borough for road improvements.

District 8, which includes the Central Peninsula and Seward also did well, getting a total of \$13.2 million.

Altogether, Senate District D, which includes House Districts 7 and 8, received \$23.45 million in the capital budget.

"I'm pleased with the progress we made this year on some very important projects for the Peninsula," District I for or John Torgerson said Monday. The get "includes projects which reflect many of my priorities, focusing on roads, water and sewer projects and basic infrastructure improvements. It also includes deferred maintenance projects and completion of trails projects in Seward and Homer."

Money for Overlook Park had been deleted from a supplemental budget in April because at the time it appeared the state was about to close state parks on the Anchor River and Stariski Creek. The Anchor Point-area parks, however, were not closed.

Torgerson, entered language into the capital budget requiring Overlook Park be maintained without expense to the state — thus the funding's contingency on an agreement with the conservation society.

Torgerson also said he was pleased that the East End Road project is in the budget, as well as money for the pathway and boardwalk on the Spit.

House Speaker Gail Phillips rated the first session of the 20th Legislature as "excellent," noting the majority caucus had "fulfilled its commitment to Alaskans" by addressing long-range planning and outting spending.

She also said the \$63 million this year may not be huge but it moved the Legislature closer to closing the fiscal gap.

TUESDAY, May 20, 1997 😭

CHORAGE DAILY NEWS

Natives, Interior conclude land deal

By DAVID WHITNEY Daily News Washington Bureau

WASHINGTON — Robert Kvasnikoff, whom Interior Secretary Bruce Babbitt simply called Bobby, was in many people's thoughts Monday, as leaders of Native-owned

day as leaders of Native-owned English Bay Corp. signed papers transferring more than 32,000 acres of their land to the federal government.

Most of the land, for which the Native village corporation will receive nearly \$15.4 million from Exxon Valdez oil-spill settlement proceeds, will be made part of the Kenai Fjords National Park. About 2,280 acres will be added to the Alaska Maritime National Wildlife Refuge.

Kvasnikoff, who died of AIDS in January at the age of 45, was the longtime chairman of the village corporation's board and an early and persistent advocate of the sale.

"Bobby was a very special person," corporation president Donald Emmal said at the signing ceremony in an Interior Department conference room. "Without his wisdom, his determination and his love for his people, this could not have taken place."

The land purchase is part of a continuing effort by the state and federal governments to buy sensi-

tive lands in the vicinity of the 11million-gallon disaster to help the area recover by ending the threat of development. More than 500,000 acres have been bought or protected through conservation easements.

English Bay Corp. is the village corporation for Nanwalek, located on the southern tip of the Kenai Peninsula. English Bay was the village's former name.

The land in Monday's sale was part of the English Bay Corp.'s entitlement under the 1971 Alaska Native Claims Settlement Act. Most of it is along the shoreline of Nuka Bay, Two Arm Bay and Harris Bay — described as extraordinary

wildlife habitat that now will be permanently protected as if it were wilderness.

"This agreement is a monument to Bobby," Babbitt said. "I've instructed the National Park Service that his name be out there on the landscape as a monument to him."

Molly McCammon, executive director of the Exxon Valdez Oil Spill Trustee Council charged with spending \$900 million in proceeds from Exxon Corp.'s settlement of criminal and civil actions arising from the spill, said'the Park Service wants to have a scenic waterfall renamed after the Native leader.

Under the deal, English Bay

Corp. will use about \$500,000 of the proceeds to fund archaeological and cultural protection work on lands transferred to the park. The remainder of the money will be placed in a trust fund and invested to earn dividends for the Native corporation's 70 shareholders.

Emmal said the corporation still retains ownership of about 45,000 acres outside the park and refuge. The land-sale agreement preserves the Natives' rights to subsistence hunting in the park.

After the ceremony, Emmal described Kvasnikoff as "a visionary."

"He was instrumental in wanting to see this happen," he said.

In addition to his work for the village corporation, Kvasnikoff was the lead guitarist and vocalist for a rock 'n' roll group called the English Bay Band. Two of his brothers, Wally and John, also played in the group and John succeeded Bobby as village corporation chairman.

During a reception after the signing ceremony, one of English Bay's lobbyists, Tim Mahoney, passed out copies of the band's only album — "Some Nights It Works."

Dissident Akhiok shareholders want \$100,000 payout

ANCHORAGE (AP) - A Kodiak-based Native village corporation with a \$46 million windfall has turned to the courts to stop dissident shareholders demanding a \$100,000a-person payout.

Akhiok Kaguyak Inc. and three of its board members say that agreeing to the payment would put the once-impoverished corporation at financial risk. Akhiok realized the windfall in 1995, when it sold about half of its lands to the federal government.

Dissidents want a dispersal of more than \$15 million, said their lawyer, Richard Jameson. The company says shareholder demands amount to an illegal fight to wrest control of the

company's board.

Akhiok's trouble is the latest in a series of fights within Alaska Native corporations waged by shareholders frustrated over what they say are meager returns from their companies.

In recent years, shareholders have pressured the timber-rich villages of Southeast Alaska to hand out tens of thousands of dollars to each shareholder. Shareholder revolts prompted Juneau's Goldbelt Inc. to distribute nearly half of its net worth.

Akhiok's dispute will be highlighted Friday when dissidents at the annual shareholder meeting hope to seat three board members favorable to

their views.

The company meanwhile has turned to a state court, which on Wednesday is scheduled to decide if votes collected by the dissidents may be used.

Alaska Natives were enrolled as corporation shareholders under federal law in 1971 that settled Native land claims to virtually all of Alaska.

Akhiok and Kaguyak were separate village corporations that merged in 1979. The corporation now has 157 shareholders, company documents show.

Like many village corporations, Akhiok Kaguyak struggled financially for most of its early life.

ouired under the federal law fell within the Kodiak National Wildlife Refuge and was effectively blocked from development. Two years ago the federal government bought some company land, using part of the \$1 billion in legal settlements paid by Exxon after the 1989 Exxon Valdez oil spill.

Akhiok Kaguyak received \$46 million for the land, pumping \$37 million into a "permanent fund" investment to produce payments for shareholders in years to come, court documents say.

The company's other investments include Anchorage real estate, New Mexico apartments and a timber venture, a corpo-Most of the company land ac- ration financial report shows.

The company also handed out about \$30,000 to each shareholder and this year expects to issue dividends worth about \$6,000 to each shareholder, Akhiok lawyer James Wilkens said.

But Clida Leger, a shareholder critical of past dividends, said she collected votes to support the opposition board candidates because she believes "the shareholders aren't getting that much."

She said a new slate also would change some company operations.

The group doesn't want to tap the company's permanent fund but it expects to get money by selling most of the company's' \$23 million in other assets.

odiak Kaily Mirros

EVOS offers to buy Afognak land

By MARK BUCKLEY Mirror Writer

The Exxon Valdez Oil Spill Trustee Council has offered \$70 million to Afognak Joint Venture to protect lands on northern Afognak Island.

At its meeting on Friday, the council, which oversees spending of the \$900 million Exxon Valdez civil settlement, offered to buy 20,000 acres around Pauls and Laura Lakes from the Native owncrs. Additionally, the group voted to work with the landowners to develop a limited timber harvest plan on another 27,000 acres on northwest Afognak.

The council's action was a renewal of a \$70 million offer it made in 1994. However, this offer has a reduced scope to reflect recent appraisals.

"We originally hoped to be able to protect more habitat," said Craig Tillery, the trustee council representative for the Alaska Dept. of Law. "But the appraisal values came in higher than we expected. It turned out there was more harvestable timber on the land than we thought."

Several years ago, the council

set aside \$386 million to buy or otherwise protect habitat affected by the 1989 oil spill. To date, it has spent or committed to spend \$225 million.

The north Afognak area has been identified as some of the most valuable habitat in the oil spill region. Tidal and upland areas are important for salmon, marine mammals and some rare birds.

The land is currently managed by Afognak Joint Venture, a consortium of landowners Koniag. Inct, Afognak Natives, and other smaller Native corporations.

Legislative report

JUNEAU (AP) — Here's a list of key action taken in the first session of the 20th Alaska Legislature and some proposals that will have to wait until next year.

TOBACCO TAX — Lawmakcrs passed legislation raising the state's tobacco tax by 71 cents to a dollar a pack of cigarettes. Gov. Tony Knowles; a big booster of the tax, promised to sign the measure. The tax takes effect Oct. 1.

TORT REFORM — Legislation to set limits on how much juries can award in certain civil lawsuits has been kicking around the Legislature for years. Last year, Knowles vetoed a civil liability reform measure. This time, Knowles and Rep. Brian Porter, R-Anchorage, compromised on legislation and the governor signed it into law.

FARM LAND — Farmers can get title to state agricultural lands under a bill signed by Knowles.. Farmers have to keep the land for agricultural use and can only subdivide it into large parcels. Knowles had rejected similar legislation last year.

SHUYAK PARK — This state park on Shuyak Island near Kodiak Island tripled in size with the addition of lands purchased by the Exxon Valdez Oil Spill Trustee Council. Lawmakers and Knowles approved expanding the park.

diak Kaly rran

Thursday, May 15, 1997

EVOS trustee council offers to buy Native land

The Exxon Valdez Oil Spill Trustee Council voted on May 9 to offer \$70 million to purchase 47,350 acres (about \$1,480 an acre) on Afognak Island from Afognak Joint Venture, a partnership of several Native corporations with interests on Afognak Island.

The council's proposal seeks the outright purchase and protection of 20,000 acres; the state and federal governments will work with the landowners (EVOS) to develop a limited timber harvest plan for the

The Cordova Times

remaining 27,000 acres. The state will take title to that land after the agreed-upon harvest takes place.

The offer includes some of the most highly valued habitat in the oil spill region, housing old growth forest, estuaries and salmon streams. Lands included in the offer are adja. cent to Afognak State Park and the Kodiak National Wildlife Refuge and are across the strait from Shuyak Island State Park. Numerous species injured by the oil spill use the area for nesting, feeding, molting and wintering. Tidal, jubtidal and upland areas are important for pink salmon, black oystercatchers, harbor seals, harlequin ducks, bald eagles, marbled murrelets, pigeon guillemots, sea otters and river otters.

Here's what they did:

JUNEAU (AP) — Here's a list of key action taken in the first session of the 20th Alaska Legislature and some proposals that will have to wait until next year.

TOBACCO TAX: Lawmakers passed legislation raising the state's tobacco tax by 71 cents to a dollar a pack of cigarettes. Gov. Tony Knowles, a big booster of the tax; promised to sign the measure. The tax takes effect Oct. 1.

TORT REFORM: Legislation to set limits on how much juries can award in certain civil lawsuits has been kicking around the Legislature for years. Last year, Knowles vetoed a civil liability reform measure. This time, Knowles and Rep. Brian Porter, R-Anchorage, compromised on legislation and the governor signed it into law.

FARM LAND: Farmers can get

title to state agricultural lands under a bill signed by Knowles. Farmers have to keep the land for agricultural use and can only subdivide it into large parcels. Knowles had rejected similar legislation last year.

SHUYAK PARK: This state park on Shuyak Island near Kodiak Island tripled in size with the addition of lands purchased by the Exxon Valdez Oil Spill Trustee Council. Lawmakers and Knowles approved expanding the park.

PARKS ACCESS: The Legislature would have a hand in making decisions on restricting access by snowmachiners, hikers, or other users into state park areas under a bill Knowles allowed to become law without his signature. Similar legislation was vetoed last year.

TEACHER TESTING: New

Kenai Nativ (3' land deal gets Babbitt's signature

By PHIL STEWART States News Service

WASHINGTON — Interior Secretary Bruce Babbitt inked a deal Tuesday giving the Kenai Natives Association \$4.4 million in exchange for thousands of acres of tribal lands along the Kenai and Moose rivers.

The landmark agreement, the culmination of 20 years of negotiations, also separates nearly 20,000 acres of KNA lands from the Kenai Refuge — effectively lifting environmental restrictions that have prevented logging and other development activities.

"This agreement will both pro-

tect fish and wildlife habitat on the Kenai River and provide Alaska Nativess with significant new opportunities for economic development," Babbitt said upon signing the agreement.

Although the deal was approved as part of the 1996 Omnibus Parks and Public Lands Management Act, the celebration was postponed until Tuesday, when Babbitt officially enacted the agreement.

It was one of the few instances in Alaska politics where environmental groups and state and federal officials could claim victory. All sides applauded the agreement's careful balance between conservation and economic development.

"The legislation will allow KNA greater flexibility to use our lands," said KNA President Diana Zirul. "We now have the necessary funding to promote the economic development of KNA's resources, while still respecting, and preserving our heritage."

Since the 1971 Alaska Natives Claims Settlement Act, the KNA had not been permitted to develop lands within the protected Kenai refuge — a longstanding source of contention between the KNA, Alaska's Republican lawmakers and conservationists.

While the new agreement allows the KNA to develop 20,000 acres of former Kenai refuge lands, the Interior Department will simultaneously transfer 37,000 acres northwest of Fairbanks into the

Kanuti National Wildlife Refuge a compromise hailed by the Sierra Club and other environmental groups in Alaska.

Sen. Frank Murkowski, who is largely responsible for passing the land exchange bill, originally opposed the extension of Kanuti lands, but reversed his position under threat of a presidential veto.

Although Murkowski, R-Alaska, pointed to the final act as a victory, he made one final stab at environmentalists and administration officials who he said delayed the agreement.

"I have worked with the Kenai Natives Association leadership in their pursuit of justice since I arrived in the Senate in 1981," he said. "Foot dragging by the U.S. Fish and Wildlife Service and opposition by the environmental

Kinsula Clasion 5/14/97

community has frustrated us at every turn.

"Finally this chapter has come to a just conclusion for the Kenai Natives Association."

Besides ideological dilemmas, budgetary issues also further postponed the land swap. As the White House aimed for a balanced federal budget, funding for the project became increasingly scarce.

It wasn't until the Interior Department eyed the Exxon Valdez settlement funds — which contributed 91 percent of the \$4.4 million for the land swap — that the project became viable.

The Kenai Natives Association also will receive five acres in old town Kenai. But KNA representatives contacted Tuesday were uncertain about planned development projects.

Homer gets top of its wish list



by Hal Spence Staff Writer

State lawmakers reached agreement Sunday on a \$2.4 billion budget for fiscal year 1998, including \$100 million in capital projects that will spend more than \$8.5 million for the lower Kenai Peninsula.

Claiming victory in their efforts to shave spending by at least \$60 million they actually cut \$63 million — the Republican-led majorities in the House and Senate left Juneau two days early, finishing business late Sunday night. The state's 120day session was scheduled to end Tuesday.

The \$8.5 million set aside in the capital projects on the Lower Peninsula includes more than \$7 million for projects specific to

...Legislature approves \$2.4 billion budget

FROM PAGE ONE

Homer, according to information from Sen. John Torgerson.

Those projects include \$775,000 to design, build and improve the Homer ferry terminal, and \$279,000 for the acquisition of Overlook Park, which is contingent on an agreement between the state and Kachemak Bay Conservation Society for monitoring and cleaning the park.

The legislature approved Homer's No. 1 capital request —, \$500,000 for a new water storage tank on Skyline Drive — and \$281,732 for Homer Senior Citizens Inc.

The state capital budget will spring loose some \$500 million in federal funds, particularly for transportation. Road projects include \$3.32 million for rehabilitation of the first 3.7 miles of East End Road, \$335,100 for boardwalks along Mud Bay and \$1.56 million for a pedestrian pathway along Homer Spit Road.

The Homer Deep Water Dock will get upgraded fenders with \$102,487, the city gets \$46,978 in supplemental appropriations, and the Kachemak Bay Branch of Kenai Peninsula College will receive \$200,000 for refurbishing the Homer Intermediate School building as a temporary campus and furthering the effort to build a new campus in downtown Homer.

"I'm thrilled to death," said City

Manager Patti Whalin. "Our delegation worked very hard. I'm very pleased."

Whalin said the capital budget contains more than she thought possible back at the beginning of the session. She said it helped having lobbyist Norm Gorsuch in Juneau to watch various bills and to keep an eye on what is in and what is not in the budget, and to stay atop events minute by minute.

Other projects in District 7 include \$350,000 in Exxon Valdez oil spill money for Nanwalek for restorations of resources or services; \$300,000 to build a second story on the fire-damaged portion of Ninilchik Elementary/High School; \$100,000 for expansion of Anchor Point's water system; \$309,900 in Alaska Department of Transportation funds for work on the Sterling Highway entrance to Skyview High School; and \$25,000 for Seldovia for city office repairs. Kachemak City will get \$55,472 for a baseball field.

Also likely to benefit the Lower Peninsula is \$482,768 to the Kenai Peninsula Borough for road improvements.

District 8, which includes the Central Peninsula and Seward also did well, getting a total of \$13.2 million.

Altogether, Senate District D, which includes House Districts 7 and 8, received \$23.45 million in the capital budget.

"I'm pleased with the progress we made this year on some very important pro-

jects for the Peninsula," District D Senator John Torgerson said Monday. The budget "includes projects which reflect many of my priorities, focusing on roads, water and sewer projects and basic infrastructure improvements. It also includes deferred maintenance projects and completion of trails projects in Seward and Homer."

Money for Overlook Park had been deleted from a supplemental budget in April because at the time it appeared the state was about to close state parks on the Anchor River and Stariski Creek. The Anchor Point-area parks, however, were not closed.

Torgerson, entered language into the capital budget requiring Overlook Park be maintained without expense to the state — thus the funding's contingency on an agreement with the conservation society.

Torgerson also said he was pleased that the East End Road project is in the budget, as well as money for the pathway and boardwalk on the Spit.

House Speaker Gail Phillips rated the first session of the 20th Legislature as "excellent," noting the majority caucus had "fulfilled its commitment to Alaskans" by addressing long-range planning and cutting spending.

She also said the \$63 million cut this year may not be huge but it moved the Legislature closer to closing the fiscal gap.

TUESDAY, May 20, 1997 🕱

CHORAGE DAILY NEWS

Natives, Interior conclude land deal

By DAVID WHITNEY

Daily News Washington Bureau

WASHINGTON - Robert Kvasnikoff, whom Interior Secretary Bruce Babbitt simply called Bobby, was in many people's thoughts Monday as leaders of Native-owned English Bay Corp. signed papers transferring more than 32,000 acres of their land to the federal government.

Most of the land, for which the Native village corporation will re-ceive nearly \$15.4 million from Exxon Valdez oil-spill settlement proceeds, will be made part of the Kenai Fjords National Park. About 2,280 acres will be added to the

Refuge.

Kvasnikoff, who died of AIDS in January at the age of 45, was the longtime chairman of the village corporation's board and an early and persistent advocate of the sale.

"Bobby was a very special person," corporation president Donald Emmal said at the signing ceremony in an Interior Department conference room. "Without his wisdom, his determination and his love for his people, this could not have taken place."

The land purchase is part of a continuing effort by the state and federal governments to buy sensi-

Alaska Maritime National Wildlife tive lands in the vicinity of the 11million-gallon disaster to help the area recover by ending the threat of development. More than 500,000 acres have been bought or protected through conservation easements.

> English Bay Corp. is the village corporation for Nanwalek, located on the southern tip of the Kenai Peninsula. English Bay was the village's former name.

> The land in Monday's sale was part of the English Bay Corp.'s entitlement under the 1971 Alaska Native Claims Settlement Act. Most of it is along the shoreline of Nuka Bay, Two Arm Bay and Harris Bay - described as extraordinary

wildlife habitat that now will be permanently protected as if it were wilderness.

"This agreement is a monument to Bobby," Babbitt said. "I've instructed the National Park Service that his name be out there on the landscape as a monument to him."

Molly McCammon, executive director of the Exxon Valdez Oil Spill Trustee Council charged with spending \$900 million in proceeds from Exxon Corp.'s settlement of criminal and civil actions arising from the spill, said the Park Service wants to have a scenic waterfall renamed after the Native leader.

Under the deal, English Bay

Corp. will use about \$500,000 of the proceeds to fund archaeological and cultural protection work on lands transferred to the park. The remainder of the money will be placed in a trust fund and invested to earn dividends for the Native corporation's 70 shareholders.

Emmal said the corporation still retains ownership of about 45,000 acres outside the park and refuge. The land-sale agreement preserves the Natives' rights to subsistence hunting in the park.

After the ceremony, Emmal described Kvasnikoff as "a vision-

ary." "He was instrumental in wanting to see this happen," he said.

In addition to his work for the village corporation, Kvasnikoff was the lead guitarist and vocalist for a rock 'n' roll group called the English Bay Band. Two of his brothers, Wally and John, also played in the group and John succeeded Bobby as village corporation chairman.

During a reception after the signing ceremony, one of English Bay's lobbyists, Tim Mahoney, passed out copies of the band's only album - "Some Nights It Works."

Dissident Akhiok shareholders want \$100,000 payout

ANCHORAGE (AP) — A Kodiak-based Native village corporation with a \$46 million windfall has turned to the courts to stop dissident shareholders demanding a \$100,000a-person payout.

Akhiok Kaguyak Inc. and three of its board members say that agreeing to the payment would put the once-impoverished corporation at financial risk. Akhiok realized the windfall in 1995, when it sold about half of its lands to the federal government.

Dissidents want a dispersal of more than \$15 million, said their lawyer, Richard Jameson. The company says shareholder demands amount to an illegal fight to wrest control of the

company's board.

Akhiok's trouble is the latest in a series of fights within Alaska Native corporations waged by shareholders frustrated over what they say are meager returns from their companies.

In recent years, shareholders have pressured the timber-rich villages of Southeast Alaska to hand out tens of thousands of dollars to each shareholder. Shareholder revolts prompted Juneau's Goldbelt Inc. to distribute nearly half of its net worth.

Akhiok's dispute will be highlighted Friday when dissidents at the annual shareholder meeting hope to seat three board members favorable to

their views.

The company meanwhile has turned to a state court, which on Wednesday is scheduled to decide if votes collected by the dissidents may be used.

Alaska Natives were enrolled as corporation shareholders under federal law in 1971 that settled Native land claims to virtually all of Alaska.

Akhiok and Kaguyak were separate village corporations that merged in 1979. The corporation now has 157 shareholders, company documents show.

Like many village corporations, Akhiok Kaguyak struggled financially for most of its early life.

Most of the company land ac-

quired under the federal law fell within the Kodiak National Wildlife Refuge and was effectively blocked from development. Two years ago the federal government bought some company land, using part of the \$1 billion in legal settlements paid by Exxon after the 1989 Exxon Valdez oil spill.

Akhiok Kaguyak received \$46 million for the land, pumping \$37 million into a "permanent fund" investment to produce payments for shareholders in years to come, court would change some company documents say.

The company's other investments include Anchorage real estate, New Mexico apartments and a timber venture, a corporation financial report shows.

The company also handed out about \$30,000 to each shareholder and this year expects to issue dividends worth about \$6,000 to each shareholder. Akhiok lawyer James Wilkens said.

But Clida Leger, a shareholder critical of past dividends, said she collected votes to support the opposition board candidates because she believes "the shareholders aren't getting that much."

She said a new slate also operations.

The group doesn't want to tap the company's permanent fund but it expects to get money by selling most of the company's \$23 million in other assets.

Kodiak Kaily Mirros

EVOS offers to buy Afognak land

By MARK BUCKLEY Mirror Writer

The Exxon Valdez Oil Spill Trustee Council has offered \$70 million to Afognak Joint Venture to protect lands on northern Afognak Island.

At its meeting on Friday, the council, which oversees spending of the \$900 million Exxon Valdez civil settlement, offered to buy 20,000 acres around Pauls and Laura Lakes from the Native owncrs. Additionally, the group voted to work with the landowners to develop a limited timber harvest

plan on another 27,000 acres on northwest Afognak.

The council's action was a renewal of a \$70 million offer it made in 1994. However, this offer has a reduced scope to reflect recent appraisals.

"We originally hoped to be able to protect more habitat," said Craig Tillery, the trustee council representative for the Alaska Dept. of Law, "But the appraisal values came in higher than we expected. It turned out there was more harvestable timber on the land than we thought."

Several years ago, the council

set aside \$386 million to buy or otherwise protect habitat affected by the 1989 oil spill. To date, it has spent or committed to spend \$225 million.

The north Afognak area has been identified as some of the most valuable habitat in the oil spill region. Tidal and upland areas are important for salmon, marine mammals and some rare birds.

The land is currently managed by Afognak Joint Venture, a consortium of landowners Koniag, Inc., Afognak Natives, and other smaller Native corporations.

Legislative report

JUNEAU (AP) - Here's a list of key action taken in the first session of the 20th Alaska Legislature and some proposals that will have to wait until next year.

TOBACCO TAX — Lawmakers passed legislation raising the state's tobacco tax by 71 cents to a dollar a pack of cigarettes. Gov. Tony Knowles, a big booster of the tax, promised to sign the measure. The tax takes effect Oct. 1.

TORT REFORM - Legislation to set limits on how much juries can award in certain civil lawsuits has been kicking around the Legislature for years. Last year. Knowles vetoed a civil liability reform measure. This time, Knowles and Rep. Brian Porter, R-Anchorage, compromised on legislation and the governor signed it into law.

FARM LAND - Farmers can get title to state agricultural lands under a bill signed by Knowles. Farmers have to keep the land for agricultural use and can only subdivide it into large parcels. Knowles had rejected similar legislation last year

SHUYAK PARK — This state park on Shuyak Island near Kodiak Island tripled in size with the addition of lands purchased by the Exxon Valdez Oil Spill Trustee Council, Lawmakers and Knowles approved expanding the park

Jodiak Daily Mirror

May 13, 1997 Both articles)



Thursday, May 15, 1997

EVOS trustee council offers to buy Native land

The Exxon Valdez Oil Spill Trustee Council-voted on May 9 to offer \$70 million to purchase 47,350 acres (about \$1,480 an acre) on Afognak Island from Afognak Joint Venture, a partnership of several Native corporations with interests on Afognak Island.

The council's proposal seeks the outright purchase and protection of 20,000 acres; the state and federal governments will work with the landowners (EVOS) to develop a limited timber harvest plan for the

The Cordova Times

remaining 27,000 acres. The state will take title to that land after the agreed-upon harvest takes place.

The offer includes some of the most highly valued habitat in the oil spill region, housing old growth forest, estuaries and salmon streams. Lands included in the offer are adjacent to Afognak State Park and the Kodiak National Wildlife Refuge and are across the strait from Shuyak Island State Park. Numerous species injured by the oil spill use the area for nesting, feeding, molting and wintering. Tidal, jubtidal and upland areas are important for pink salmon, black oystercatchers, harbor seals, harlequin ducks, bald eagles, marbled murrelets, pigeon guillemots, sea otters and river otters.

Here's what they did:

JUNEAU (AP) — Here's a list of key action taken in the first session of the 20th Alaska Legislature and some proposals that will have to wait until next year.

TOBACCO TAX: Lawmakers passed legislation raising the state's tobacco tax by 71 cents to a dollar a pack of cigarettes. Gov. Tony Knowles, a big booster of the tax, promised to sign the measure. The tax takes effect Oct. 1.

TORT REFORM: Legislation to set limits on how much juries can award in certain civil lawsuits has been kicking around the Legislature for years. Last year, Knowles vetoed a civil liability reform measure. This time, Knowles and Rep. Brian Porter, R-Anchorage, compromised on legislation and the governor signed it into law.

FARM LAND: Farmers can get

title to state agricultural lands under a bill signed by Knowles. Farmers have to keep the land for agricultural use and can only subdivide it into large parcels. Knowles had rejected similar legislation last year.

SHUYAK PARK: This state park on Shuyak Island near Kodiak Island tripled in size with the addition of lands purchased by the Exxon Valdez Oil Spill Trustee Council. Lawmakers and Knowles approved expanding the park.

PARKS ACCESS: The Legislature would have a hand in making decisions on restricting access by snowmachiners, hikers, or other users into state park areas under a bill Knowles allowed to become law without his signature. Similar legislation was vetoed last year.

TEACHER TESTING: New

Kenai Native.' land deal gets Babbitt's signature

Ferringula Clasion 5/14/97

By PHIL STEWART States News Service

WASHINGTON — Interior Secretary Bruce Babbitt inked a deal Tuesday giving the Kenai Natives Association \$4.4 million in exchange for thousands of acres of tribal lands along the Kenai and Moose rivers.

The landmark agreement, the culmination of 20 years of negotiations, also separates nearly 20,000 acres of KNA lands from the Kenai Refuge — effectively lifting environmental restrictions that have prevented logging and other development activities.

"This agreement will both pro-

tect fish and wildlife habitat on the Kenai River and provide Alaska Nativess with significant new opportunities for economic development," Babbitt said upon signing the agreement.

Although the deal was approved as part of the 1996 Omnibus Parks and Public Lands Management Act, the celebration was postponed until Tuesday, when Babbitt officially enacted the agreement.

It was one of the few instances in Alaska politics where environmental groups and state and federal officials could claim victory. All sides applauded the agreement's careful balance between conservation and economic development.

"The legislation will allow KNA greater flexibility to use our lands," said KNA President Diana Zirul. "We now have the necessary funding to promote the economic development of KNA's resources, while still respecting and preserving our heritage."

Since the 1971 Alaska Natives Claims Settlement Act, the KNA had not been permitted to develop lands within the protected Kenai refuge — a longstanding source of contention between the KNA, Alaska's Republican lawmakers and conservationists.

While the new agreement allows the KNA to develop 20,000 acres of former Kenai refuge lands, the Interior Department will simultaneously transfer 37,000 acres northwest of Fairbanks into the

Kanuti National Wildlife Refuge a compromise hailed by the Sierra Club and other environmental groups in Alaska.

Sen. Frank Murkowski, who is largely responsible for passing the land exchange bill, originally opposed the extension of Kanuti lands, but reversed his position under threat of a presidential veto.

Although Murkowski, R-Alaska, pointed to the final act as a victory, he made one final stab at environmentalists and administration officials who he said delayed the agreement.

"I have worked with the Kenai Natives Association leadership in their pursuit of justice since I arrived in the Senate in 1981," he said. "Foot dragging by the U.S. Fish and Wildlife Service and opposition by the environmental community has frustrated us at every turn.

"Finally this chapter has come to a just conclusion for the Kenai Natives Association."

Besides ideological dilemmas, budgetary issues also further postponed the land swap. As the White House aimed for a balanced federal budget, funding for the project became increasingly scarce.

It wasn't until the Interior Department eyed the Exxon Valdez settlement funds — which contributed 91 percent of the \$4.4 million for the land swap — that the project became viable.

The Kenai Natives Association also will receive five acres in old town Kenai. But KNA representatives contacted Tuesday were uncertain about planned development projects.



National Report

The New York Eimes

SUNDAY, MARCH 16, 1997

A Tanker Hauling Memories Is Shunned

Alaska Residents Oppose Exxon's Effort to Bring Back the Valdez

By CAREY GOLDBERG

ANCHORAGE, March 12 — Pete Kompkoff and the other villagers of Chenega know perfectly well that when the Exxon Valdez hemorrhaged oil onto their shores, it was the crew that was at fault, and not the ship.

But they are not about to sit back silently in the coming weeks as the Exxon Corporation seeks permission in Federal District Court here for the tanker, renamed the Mediterranean, to return to Prince William Sound, where she unleashed one of the worst environmental disasters.

"It's just like a slap in the face, even though the machine dldn't do the damage," said Mr. Kompkoff, administrator of the 28-house village tucked onto an island that is one small puzzle piece in the white-andblue jigsaw of the sparsely populated sound. "It's the people behind the wheel."

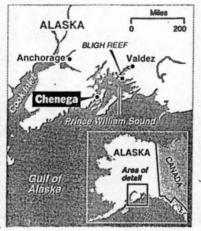
The suit, which will begin its court process here on March 24, "is an insult, just the idea of having the Exxon Valdez back on Prince William Sound," Mr. Kompkoff said.

That reaction reflects the deep damage, environmental and emotional, that remains nearly eight years after the tanker ran aground on Bligh Reef and leaked nearly 11 million gallons of crude oil.

The physical damage is easiest to measure. Though the bald eagles are back to their former numbers, experts say, researchers have found that the rest of the ecosystem is still hurting. From mussels to salmon to sea otters, the wildlife is either recovering or, like the populations of harbor seals, harlequin ducks and Pacific herring, still devastated.

Most of the oil is gone, said Molly McCammon, executive director of the Exxon Valdez Oil Spill Trustee Council. "But there are beaches where, on a hot sunny day, you can still smell the oil, or you can scuff your foot in the sand and still get to fresh oil," Ms. McCammon said. "And what's there now is going to take a long time to go."

The council guides the spending of



The New York Times

Chenega is trying to insure that an infamous ship does not return.

\$900 million that Exxon, the nation's largest oil company, was required to pay in a 1991 civil settlement to finance restoration of the environment damaged by the spill.

Along with studying and trying to help the flora and fauna, the council has also begun trying to protect some of the damaged area in perpetuity by helping to buy swatches of land and manage them for the good of the wildlife. Last month, the council joined with the Federal Government to buy its first major parcel on the sound, 60,000 acres in the hardest-hit area.

But if villagers like those in Chenega remain furious about the spill, it is in part because the biggest part of the financial penalties imposed on Exxon, a \$5 billion award by a state jury in 1994 for damage to the thousands of fishermen, landowners and other residents, is being appealed by the oil company. Lawyers expect the suit to be tied up in court so long that fishermen and scientists wonder aloud whether they will see it resolved in their lifetimes.

With that money held up, the fishermen of the spill area remain largely uncompensated for their still diminished catches. And Mr. Kompkoff and others contend that although scientists believe that there is no health threat from the remaining oil, gathering mussels and other food from the shore now is like shopping at a dirty grocery store where the food might be contaminated.

The trustee council plans to spend nearly \$2 million this year to clean eight beaches in the Chenega area, partly to restore villagers' confidence and partly, Mr. Kompkoff said, because they need the work. It has been years since the cash bonanzas that they received from helping with the cleanup, which cost Exxon hundreds of millions of dollars.

In November, Exxon settled its insurance claims for the spill, receiving a total of \$780 million against costs that it says totaled \$2.5 billion.

With such lingering problems and Exxon's biggest bill left unpaid, one reader of The Anchorage Daily News suggested recently that the Mediterranean be allowed to return to Prince William Sound, if the company pays the \$5 billion.

Exxon's vlew, needless to say, is different. The Exxon shipping subsidiary that is bringing the suit here, Seariver Maritime. Financial Holdings, is challenging the provision in the Oil Pollution Act of 1990 that is keeping the vessel out of the sound, saying the law acted retroactively.

Among other actions, the law, passed when horror about the spill was high, barred any vessel that had spilled more than one million gallons of oil after March 22, 1989 — the Valdez spill started on March 23 from sailing in Prince William Sound again. Searlver, in Houston, protests that the provision was meant as punishment for Exxon and constitutes an unconstitutional taking of its property without providing redress.

"This is a pretty significant constitutional issue," a spokesman for Seariver, Arthur Stephen, said, "as to can you come along at some point and retroactively prohibit a vessel from operating where she was designed for, where she was certified by all the Government agencies for operating? And frankly, do you do it against a piece of equipment?"



Associated Press

The crippled tanker Exxon Valdez in a June 23, 1989, photograph. The ship was being towed from a bay in Prince William Sound three months after it struck Bligh Reef, causing the nation's worst oil spill.

Environmental and emotional damage remain in Prince William Sound.

The ship had no mechanical problems that led to the leak; the disaster was attributed mainly to poor judgment by the crew, which tried to rock the vessel free. In 1990, Capt. Joseph J. Hazelwood was acquitted of operating the ship while drunk; much of the blame was laid on the exhaustion of another ship's officer.

The vessel formerly known as the Valdez and her sister ship, the Long Beach, were constructed specifically for carrying oil from Alaska to the ports of California, Mr. Stephen said. Because the Valdez has been barred from Prince William Sound she cannot reach Port Valdez, the loading station for all the oil piped from the North Slope. The tanker has had to operate in Europe and the Middle East, Mr. Stephen said, where she has faced far more competition and brought in far less profit than she would have in the American Pacific.

The targets of the suit are the Transportation Department, the Attorney General and the Justice Department. Transferred last month from a court in Washington, the suit is scheduled to begin here with status reports from both sides. Several groups of villagers like those in Chenega have filed friend-of-thecourt briefs or letters of complaint against the suit.

Ripples from the spill are also being felt farther afield. In Washington State, environmentalists are fighting a move by the legislature to merge the Office of Marine Safety into the State Ecology Department. The office was created after the Valdez spill to prevent a similar problem from occurring in Puget Sound.

An environmental group, People for Puget Sound, plans a rally on March 24, the anniversary of the spill, beneath the slogan, "Remember the Exxon Valdez!" a spokesman for the group, Mike Sato, said.

Shipping and oil companies have been fighting the 5-cents-a-barrel state import tax on oil that finances the tough spill-prevention program. But environmentalists warn of the continuing danger of falling asleep at the switch, as Alaska did.

"One of the hardest things to maintain is vigilance on spill prevention," said Fred Felleman of Ocean Advocates, another group that opposes the merger of the Marine Safety Office into the Ecology Department. "Because when it's working you don't see anything happening. So in the competition for budgets it's the first thing to go."