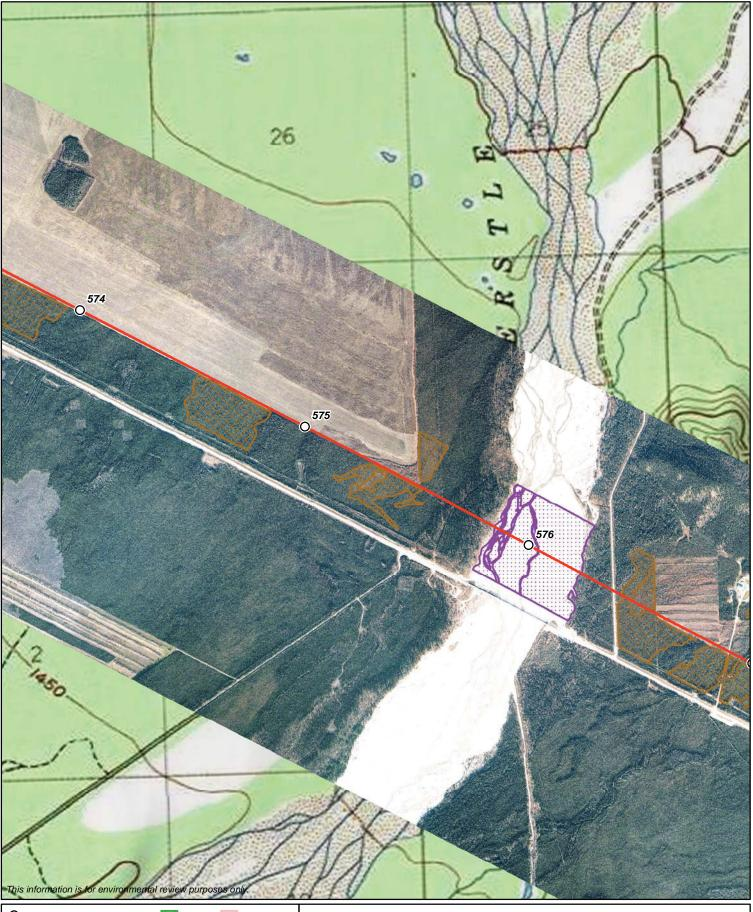
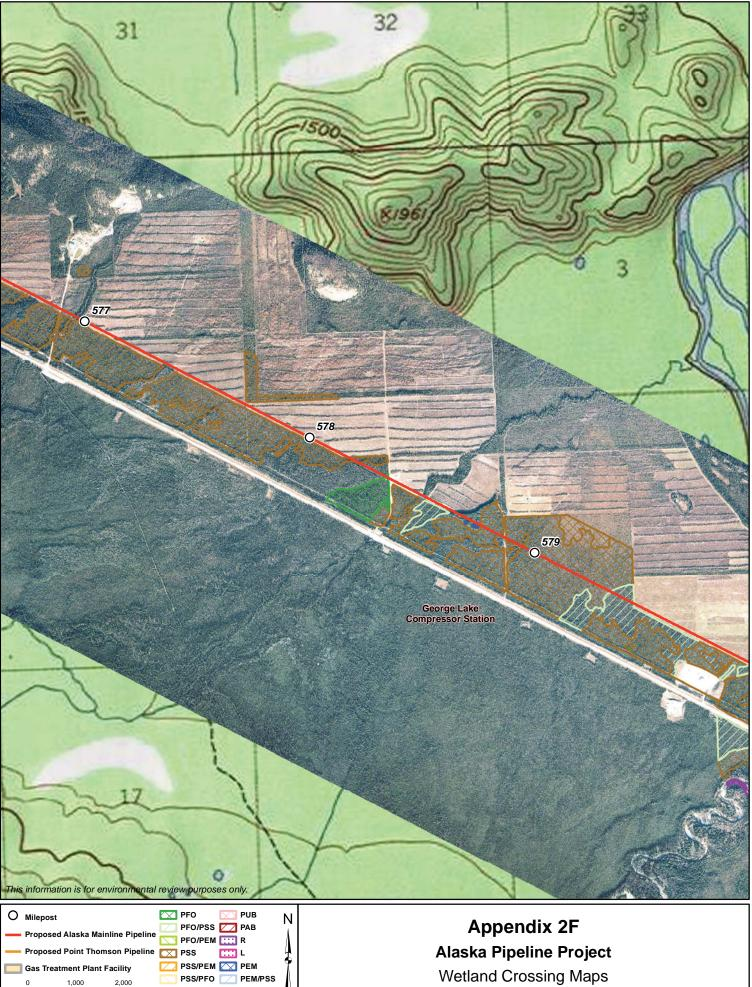


Feet



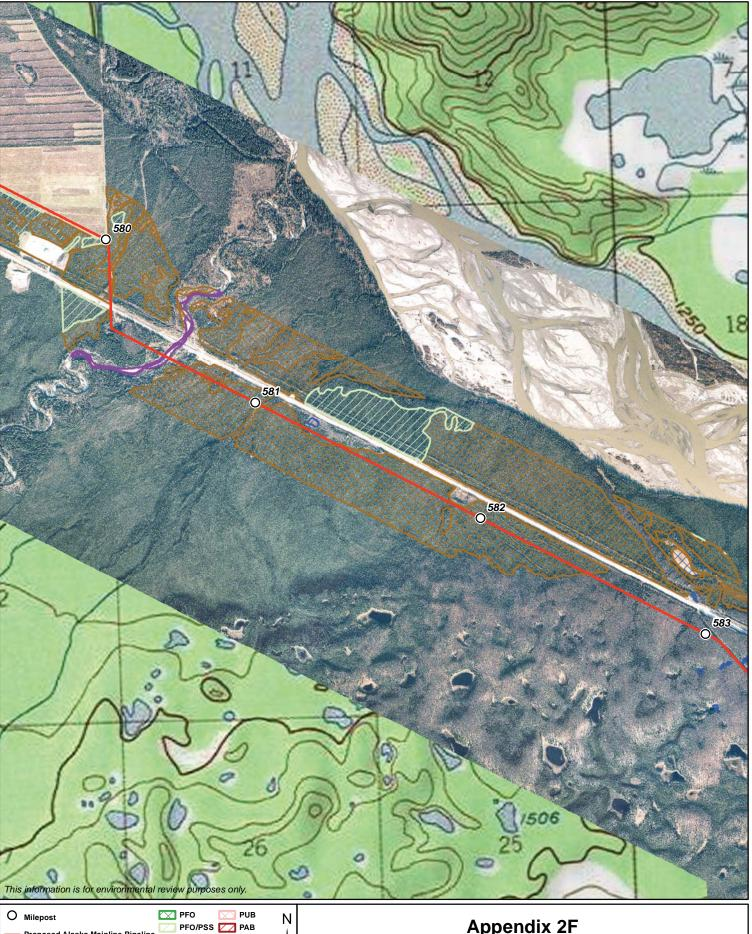
0	Milepost			\sim	PFO		PUB	1
	Proposed Alaska Mainline Pipeline				PFO/PSS	\square	PAB	1
_					PFO/PEM		R	
Proposed Point Thomson Pipeline				\mathbf{X}	PSS		L	ļ
Gas Treatment Plant Facility				\square	PSS/PEM	\sim	PEM	6
	0	1,000	2,000		PSS/PFO		PEM/PSS	
			Feet		PSS/PUB			

Appendix 2F Alaska Pipeline Project Wetland Crossing Maps



PSS/PUB

Feet



 Milepost
 PFO
 PUB

 Proposed Alaska Mainline Pipeline
 PFO/PSS
 PAB

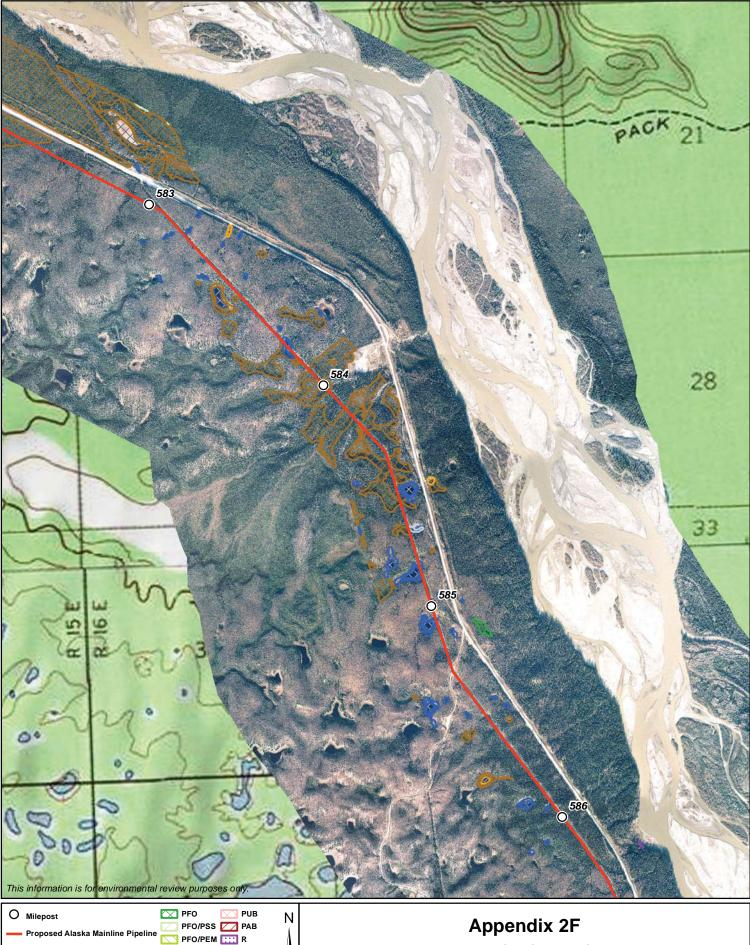
 Proposed Point Thomson Pipeline
 PFO/PEM
 R

 Gas Treatment Plant Facility
 PSS/PEM
 PEM

 0
 1,000
 2,000
 PSS/PEM

 Feet
 Image: PSS/PUB
 PEM/PSS

Appendix 2F Alaska Pipeline Project Wetland Crossing Maps



Proposed Point Thomson Pipeline 🔀 PSS

2,000

Feet

Gas Treatment Plant Facility

1,000

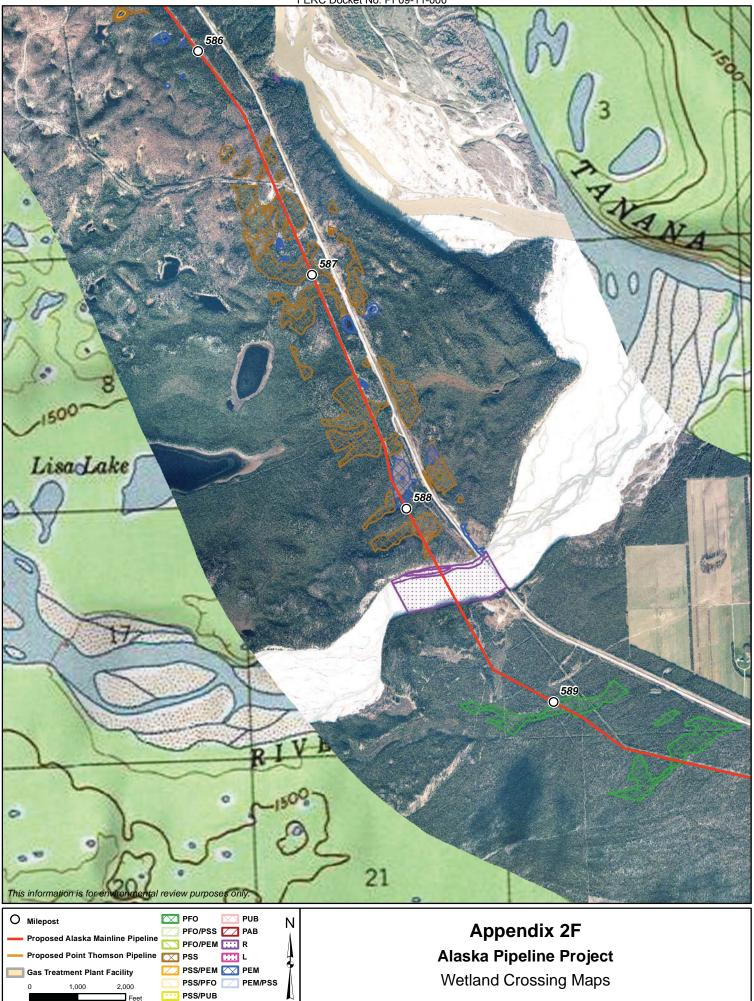
PSS IIII L PSS/PEM 🔀 PEM

PSS/PFO 🚺

PSS/PUB

PEM/PSS

Alaska Pipeline Project Wetland Crossing Maps



Feet