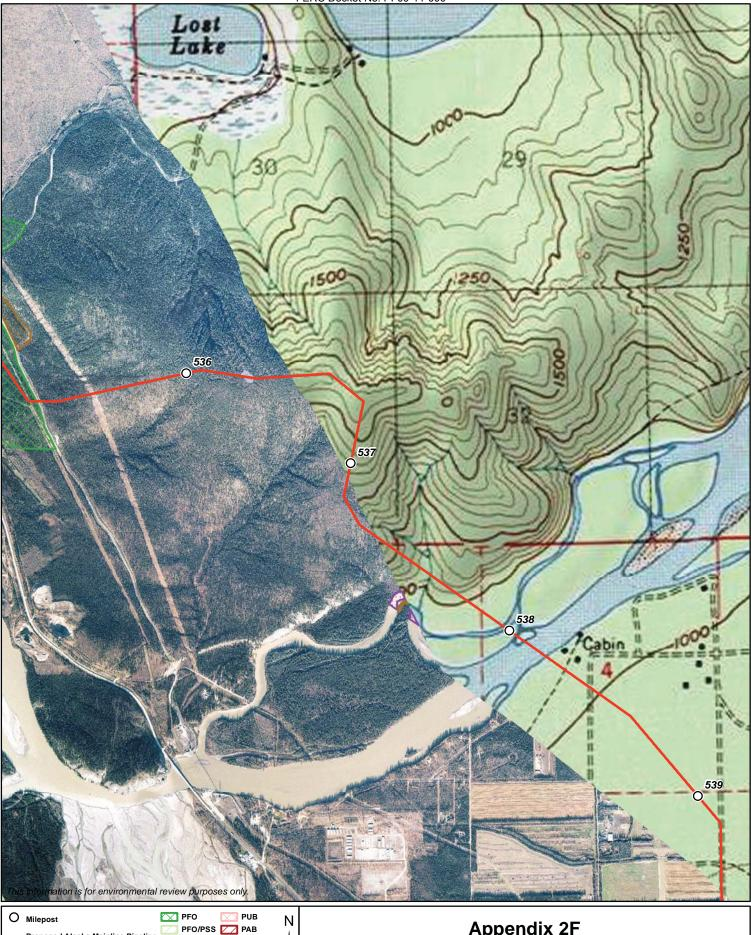


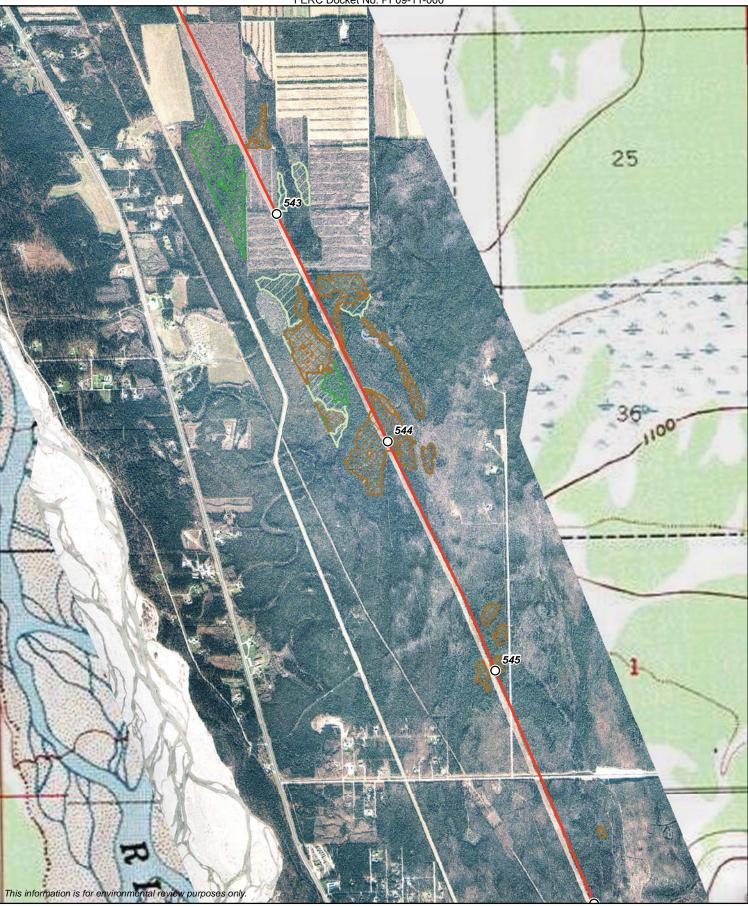
0	Milepost				PFO	\square	PUB
	Proposed Alaska Mainline Pipeline				PFO/PSS	\square	PAB
_					PFO/PEM		R
_	Proposed Point Thomson Pipeline				PSS		L
Gas Treatment Plant Facility					PSS/PEM		PEM
_	0	1.000	2.000		PSS/PFO		PEM/PSS
			Feet		PSS/PUB		



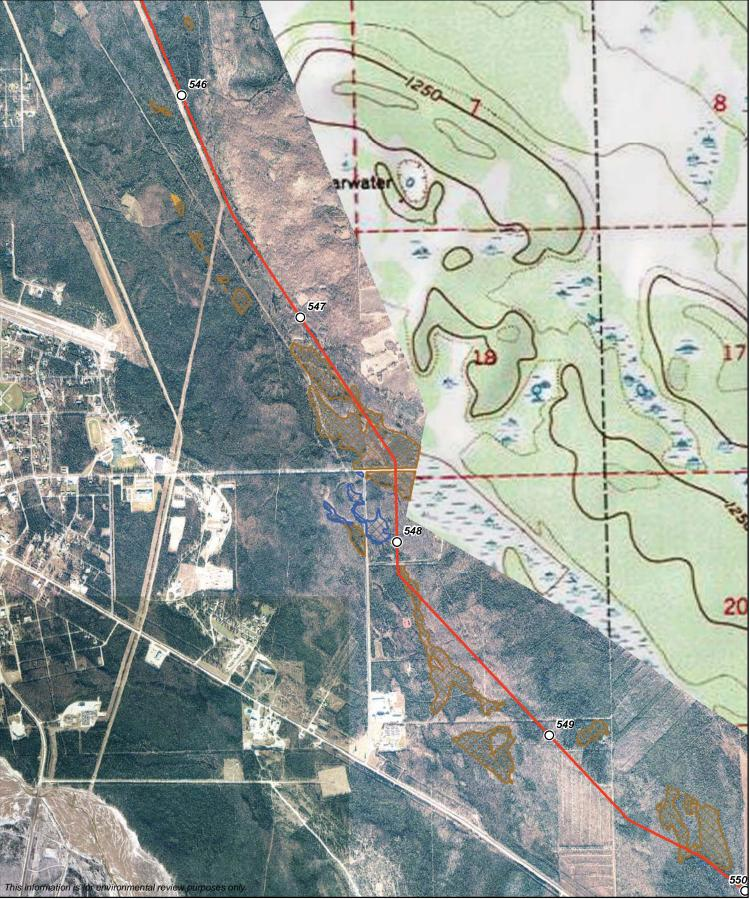
0	Milepost				PFO	\square	PUB
	Been and Alexan Maintine Biration				PFO/PSS	\square	PAB
	Proposed Alaska Mainline Pipeline				PFO/PEM		R
_	Proposed Point Thomson Pipeline				PSS		L
Gas Treatment Plant Facility				\square	PSS/PEM	\sim	PEM
	0	1,000	2,000		PSS/PFO		PEM/PSS
			Feet		PSS/PUB		



0	Milepost	•			PFO PFO/PSS	PUB PAB	Ņ
	Proposed Alaska Mainline Pipeline				PFO/PEM	 R	Λ
	Proposed Point Thomson Pipeline				PSS	 L	4
	Gas Treatment Plant Facility				PSS/PEM	PEM	7
	0	1.000	2.000		PSS/PFO	PEM/PSS	Α
			Feet		PSS/PUB		L



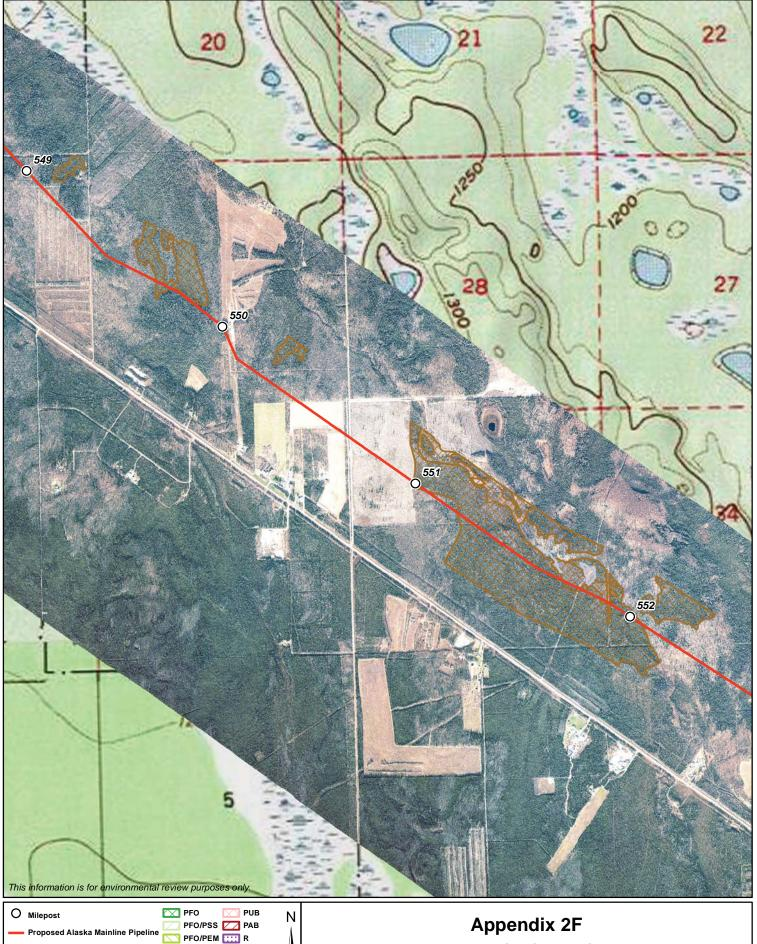
0) Milepost — Proposed Alaska Mainline Pipeline				PFO		PUB	N
					PFO/PSS		PAB	
					PFO/PEM		R	
-	Proposed Point Thomson Pipeline				PSS		L	4
	Gas Treatn	nent Plant Fa	acility	\square	PSS/PEM	\sim	PEM	1
	0	1,000	2,000		PSS/PFO		PEM/PSS	
			Feet		PSS/PUB			



0	Milepost Proposed Alaska Mainline Pipeline			\sim	PFO		PUB
					PFO/PSS	\square	PAB
					PFO/PEM		R
	Proposed Point Thomson Pipeline			\mathbf{X}	PSS		L
	Gas Treatment Plant Facility				PSS/PEM		PEM
	0	1.000	2.000		PSS/PFO		PEM/PSS
		.,	Feet		PSS/PUB		

Ν

Appendix 2F Alaska Pipeline Project Wetland Crossing Maps



Proposed Point Thomson Pipeline 🔀 PSS

2,000

Feet

Gas Treatment Plant Facility

1,000

.....L PSS/PEM 🔀 PEM

PEM/PSS

PSS/PFO [

PSS/PUB

FERC Docket No. PF09-11-000

DRAFT

Alaska Pipeline Project

Wetland Crossing Maps