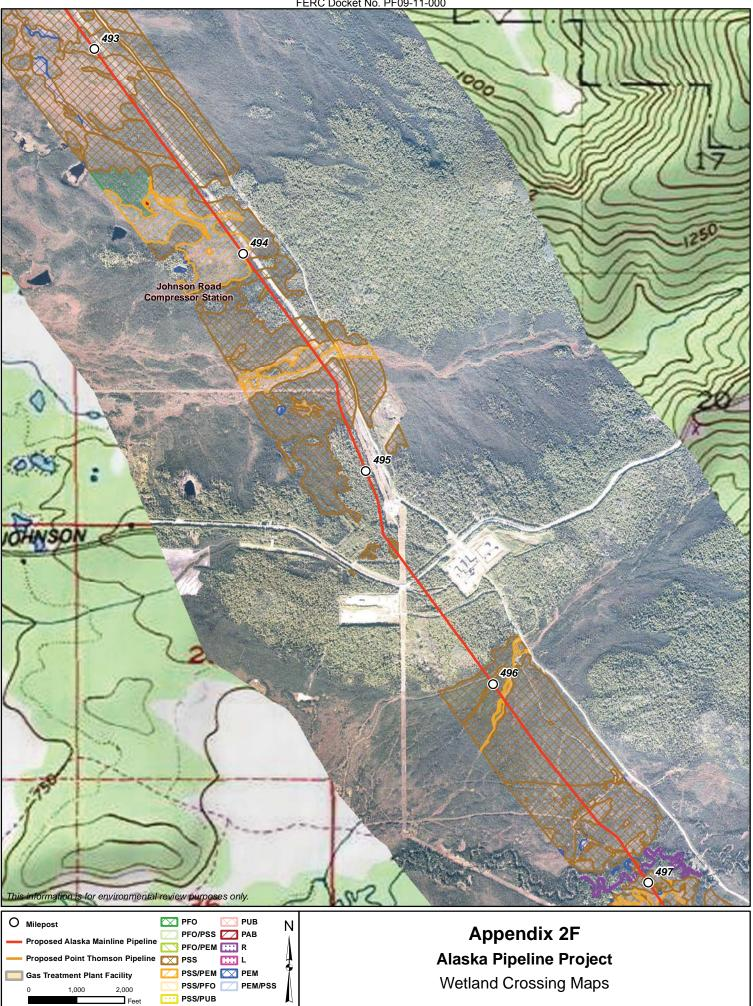
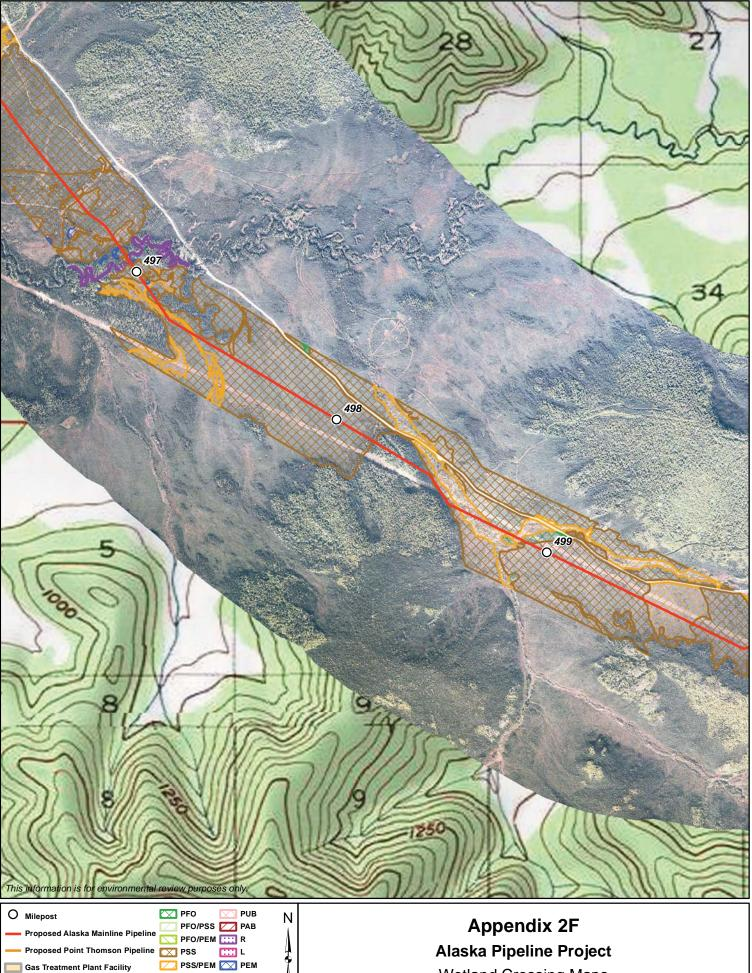


PSS/PUB

Feet





PSS/PFO Z PEM/PSS

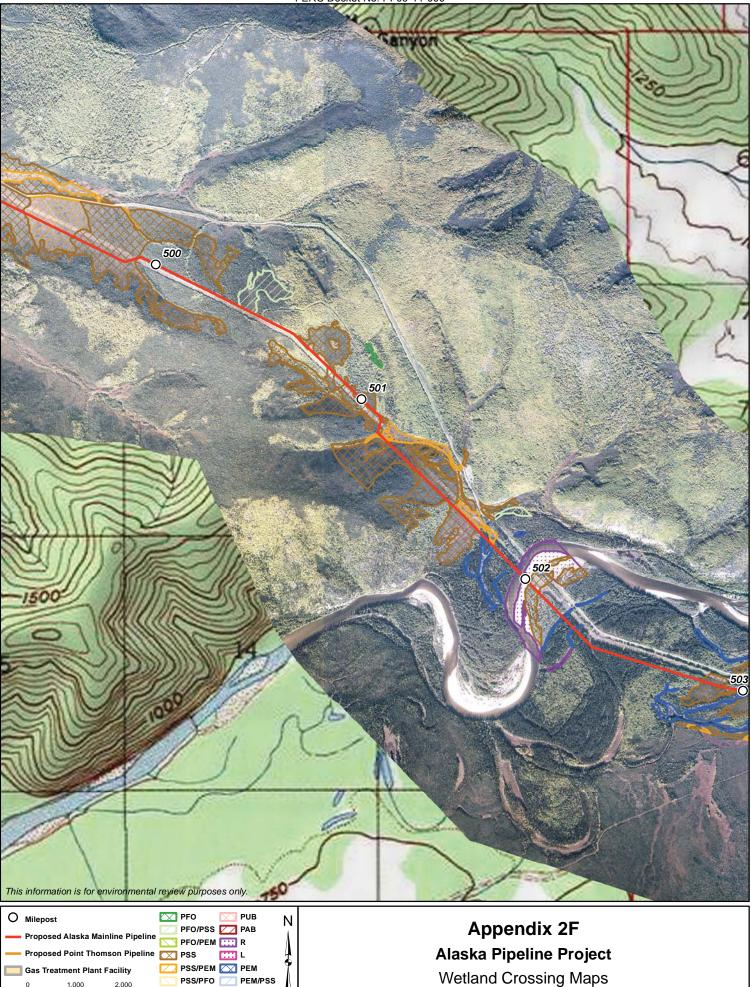
PSS/PUB

1,000

2,000

Feet

Wetland Crossing Maps

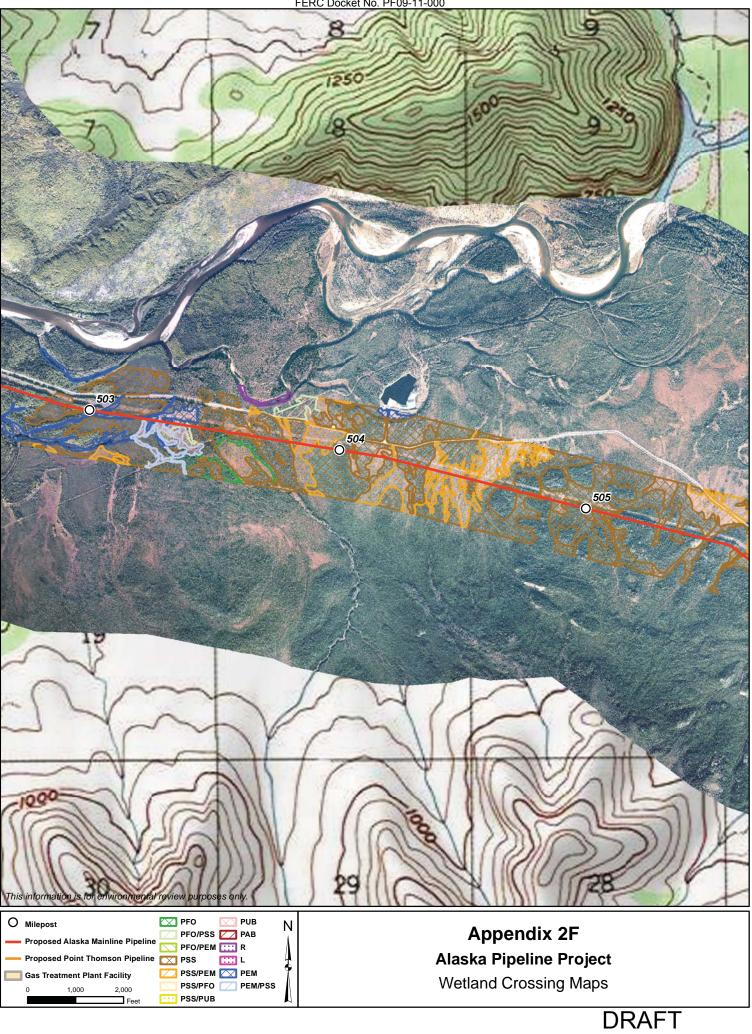


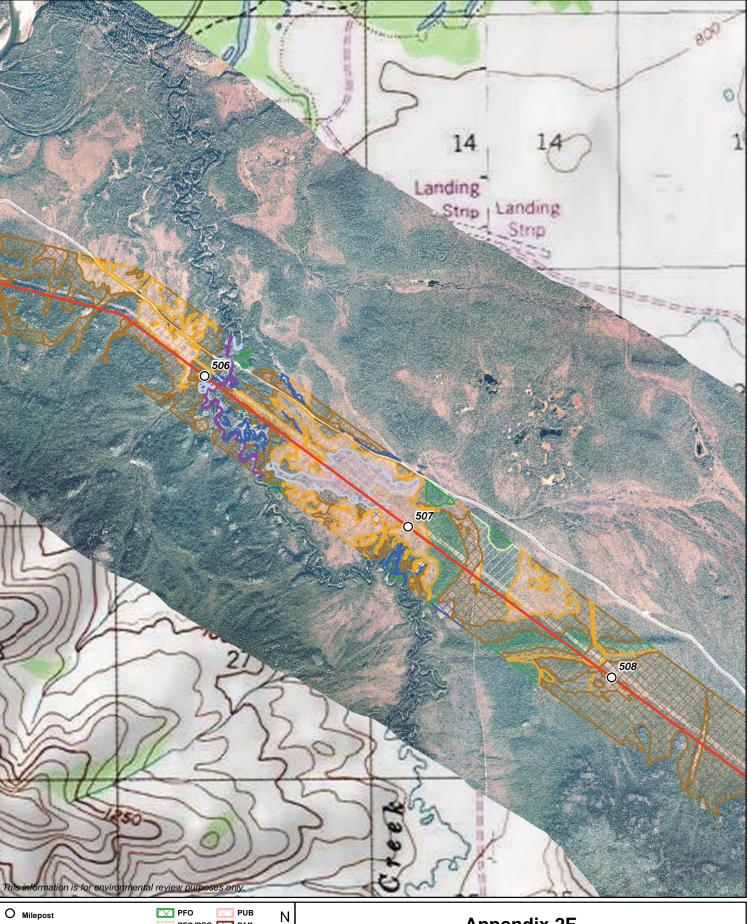
1,000

2,000

Feet

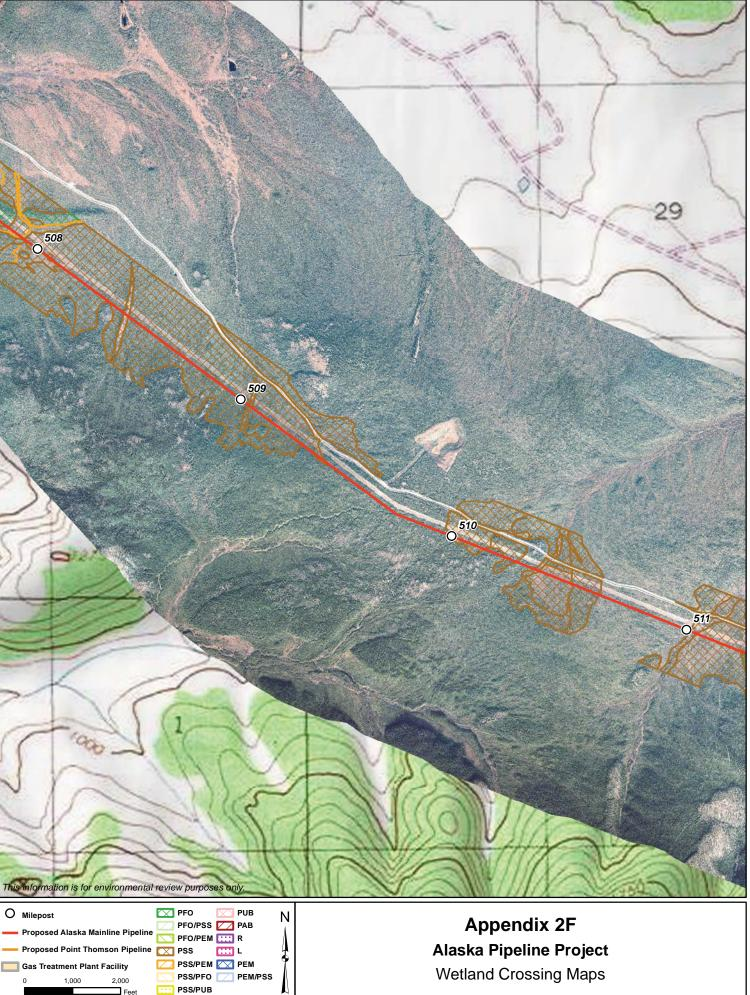
PSS/PUB





O
Milepost
Image: Constraint of the state of th

Appendix 2F Alaska Pipeline Project Wetland Crossing Maps



Feet