2006 Yukon Area Subsistence, Personal Use, and Commercial Salmon Fisheries Outlook and Management Strategies

by

Fred J. Bue

and

Steve J. Hayes

May 2006

Alaska Department of Fish and Game

Divisions of Sport Fish and Commercial Fisheries



Symbols and Abbreviations

The following symbols and abbreviations, and others approved for the Système International d'Unités (SI), are used without definition in the following reports by the Divisions of Sport Fish and of Commercial Fisheries: Fishery Manuscripts, Fishery Data Series Reports, Fishery Management Reports, and Special Publications. All others, including deviations from definitions listed below, are noted in the text at first mention, as well as in the titles or footnotes of tables, and in figure or figure captions.

Weights and measures (metric)		General		Measures (fisheries)	
centimeter	cm	Alaska Administrative		fork length	FL
deciliter	dL	Code	AAC	mideye-to-fork	MEF
gram	g	all commonly accepted		mideye-to-tail-fork	METF
hectare	ha	abbreviations	e.g., Mr., Mrs.,	standard length	SL
kilogram	kg		AM, PM, etc.	total length	TL
kilometer	km	all commonly accepted		6	
liter	L	professional titles	e.g., Dr., Ph.D.,	Mathematics, statistics	
meter	m	-	R.N., etc.	all standard mathematical	
milliliter	mL	at	@	signs, symbols and	
millimeter	mm	compass directions:		abbreviations	
		east	Е	alternate hypothesis	H _A
Weights and measures (English)		north	Ν	base of natural logarithm	e
cubic feet per second	ft ³ /s	south	S	catch per unit effort	CPUE
foot	ft	west	W	coefficient of variation	CV
gallon	gal	copyright	©	common test statistics	(F, t, χ^2 , etc.)
inch	in	corporate suffixes:	-	confidence interval	CI
mile	mi	Company	Co.	correlation coefficient	CI
nautical mile	nmi	Corporation	Corp.	(multiple)	R
ounce	OZ	Incorporated	Inc.	correlation coefficient	K
pound	lb	Limited	Ltd.	(simple)	r
1		District of Columbia	D.C.	covariance	cov
quart	qt	et alii (and others)	et al.		°
yard	yd	et cetera (and so forth)	etc.	degree (angular) degrees of freedom	df
T:		exempli gratia	eic.	0	
Time and temperature		(for example)	9.0	expected value	E
day	d °C	Federal Information	e.g.	greater than	>
degrees Celsius	°F	Code	FIC	greater than or equal to	≥ UDUE
degrees Fahrenheit		id est (that is)	i.e.	harvest per unit effort	HPUE
degrees kelvin	K	latitude or longitude	lat. or long.	less than	<
hour	h	monetary symbols	Tat. of Tolig.	less than or equal to	≤ 1
minute	min	(U.S.)	\$,¢	logarithm (natural)	ln
second	S	months (tables and	\$, ¢	logarithm (base 10)	log
		· ·		logarithm (specify base)	\log_{2} etc.
Physics and chemistry		figures): first three	La Da	minute (angular)	
all atomic symbols		letters	Jan,,Dec	not significant	NS
alternating current	AC	registered trademark	® tm	null hypothesis	Ho
ampere	A	trademark	114	percent	%
calorie	cal	United States	II O	probability	Р
direct current	DC	(adjective)	U.S.	probability of a type I error	
hertz	Hz	United States of	110.4	(rejection of the null	
horsepower	hp	America (noun)	USA	hypothesis when true)	α
hydrogen ion activity (negative log of)	рН	U.S.C.	United States Code	probability of a type II error (acceptance of the null	
parts per million	ppm	U.S. state	use two-letter	hypothesis when false)	β
parts per thousand	ppt,		abbreviations	second (angular)	
-	%		(e.g., AK, WA)	standard deviation	SD
volts	V			standard error	SE
watts	W			variance	
				population	Var
				sample	var
				*	

FISHERY MANAGEMENT REPORT NO. 06-32

2006 YUKON AREA SUBSISTENCE, PERSONAL USE, AND COMMERCIAL SALMON FISHERIES OUTLOOK AND MANAGEMENT STRATEGIES

by

Fred J. Bue, Division of Commercial Fisheries, Fairbanks

and

Steve J. Hayes Division of Commercial Fisheries, Anchorage

Alaska Department of Fish and Game Division of Sport Fish, Research and Technical Services 333 Raspberry Road, Anchorage, Alaska, 99518-1565

May 2006

The Division of Sport Fish Fishery Management Reports series was established in 1989 for the publication of an overview of Division of Sport Fish management activities and goals in a specific geographic area. Since 2004, the Division of Commercial Fisheries has also used the Fishery Management Report series. Fishery Management Reports are intended for fishery and other technical professionals, as well as lay persons. Fishery Management Reports are available through the Alaska State Library and on the Internet: http://www.sf.adfg.state.ak.us/statewide/divreports/html/intersearch.cfm. This publication has undergone regional peer review.

Fred J. Bue, Alaska Department of Fish and Game, Division of Commercial Fisheries, 1300 College Road, Fairbanks, AK 99701, USA

and

Steve J Hayes Alaska Department of Fish and Game, Division of Commercial Fisheries, 333 Raspberry Road, Anchorage, AK 99518, USA

This document should be cited as:

Bue, F. J., and S. J. Hayes. 2006. 2006 Yukon Area subsistence, personal use, and commercial salmon fisheries outlook and management strategies. Alaska Department of Fish and Game, Fishery Management Report No. 06-32, Anchorage.

The Alaska Department of Fish and Game administers all programs and activities free from discrimination based on race, color, national origin, age, sex, religion, marital status, pregnancy, parenthood, or disability. The department administers all programs and activities in compliance with Title VI of the Civil Rights Act of 1964, Section 504 of the Rehabilitation Act of 1973, Title II of the Americans with Disabilities Act of 1990, the Age Discrimination Act of 1975, and Title IX of the Education Amendments of 1972.

If you believe you have been discriminated against in any program, activity, or facility, or if you desire further information please write to ADF&G, P.O. Box 25526, Juneau, AK 99802-5526; U.S. Fish and Wildlife Service, 4040 N. Fairfax Drive, Suite 300 Webb, Arlington, VA 22203 or O.E.O., U.S. Department of the Interior, Washington DC 20240.

For information on alternative formats for this and other department publications, please contact the department ADA Coordinator at (voice) 907-465-6077, (TDD) 907-465-3646, or (FAX) 907-465-6078.

TABLE OF CONTENTS

Page

LIST OF	TABLES	ii
LIST OF	FIGURES	ii
PREFAC	CE	.iii
ABSTRA	ACT	1
1.0	INTRODUCTION	1
2.0	OUTLOOK FOR 2006	1
2.1 2.2 2.3 2.4	Chinook Salmon Summer Chum Salmon Fall Chum Salmon Coho Salmon	2 2
3.0	MANAGEMENT STRATEGY FOR 2006	4
3.1 3.2 3.2.1	Alaska Board Of Fisheries Actions Subsistence Fishery Districts 1, 2, and 3	6
3.2.2	District 4	8
3.2.3	District 5	8
3.2.4	District 6	9
3.3 3.4 3.5 3.5.1	Personal Use Fishery Commercial Fishery and Reporting Requirements Chinook and Summer Chum Salmon Commercial Season Districts 1, 2, and 3	9 10
3.5.2	District 4	11
3.5.3	Anvik River Management Area	12
3.5.4	District 5	12
3.5.5	District 6	12
3.6 3.6.1	Fall Chum and Coho Salmon Commercial Season Districts 1, 2, and 3	
3.6.2	District 4	14
3.6.3	Subdistricts 5-B, 5-C, and 5-D	14
3.6.4	Subdistrict 5-A and District 6	14
3.7	Guideline Harvest Ranges	15
4.0	U.S./CANADA YUKON RIVER SALMON PANEL AGREEMENT	15
REFERE	ENCES CITED	17
FIGURE	S	19

LIST OF TABLES

Table	I	Page
1.	Approximate age composition of fall chum salmon expected in 2006	3
2.	Escapement goals for Chinook salmon.	5
3.	Escapement goals for summer chum salmon.	5
4.	Escapement goals for fall chum salmon.	5
5.	Yukon Area subsistence salmon fishing schedule, 2006	7
6.	Summary of the Summer Chum Salmon Management Plan.	
7.	Summary of the Fall Chum Salmon Management Plan.	13
8.	Guideline harvest ranges and midpoints for commercial harvest of Yukon River Chinook, summer, and	1
	fall chum salmon.	16

LIST OF FIGURES

Figure		Page
1.	Yukon Area communities and fishing districts.	20
2.	Yukon River Chinook salmon subsistence and commercial harvests compared to the recent 10-year average, and the lower ANS range.	21
3.	Yukon River summer chum salmon subsistence and commercial harvests compared to the recent 10- year average, and the lower ANS range.	
4.	Subsistence and commercial harvest of fall chum salmon, 1961 to 2005.	
	Subsistence and commercial harvest of coho salmon, 1961 to 2005	
6.	Yukon River fall chum salmon management plan overview and comparison with historical run sizes.	25

PREFACE

The following important information is for fishers participating in subsistence, personal use and commercial fisheries in the Yukon Area during the 2006 season. Fishers may contact ADF&G, Division of Commercial Fisheries staff at the office locations listed below.

Emmonak Seasonal Field Office (June through August) Alaska Department of Fish and Game Division of Commercial Fisheries P.O. Box 127 Emmonak, Alaska 99581 Telephone: (907) 949-1320 Fax: (907) 949-1830

Recorded Information: (907) 949-1731

Fairbanks Office

Alaska Department of Fish and Game Division of Commercial Fisheries 1300 College Road Fairbanks, Alaska 99701 Telephone: (907) 459-7274 Fax: (907) 452-1668

Anchorage Office

Alaska Department of Fish and Game Division of Commercial Fisheries 333 Raspberry Road Anchorage, Alaska 99518 Telephone: (907) 267-2109 Fax: (907) 267-2442

For a recording of the <u>current fishing schedule</u> call toll free 1-866-479-7387 or in the Fairbanks area call (907) 459-7387.

For Subsistence and Personal Use Permit Reporting call (907) 459-7388.

Notice to Fishermen

Waters subject to Alaska National Interest Lands Conservation Act (ANILCA) Title VIII (including waters in which the United States has identified a reserved water right) or "federal subsistence jurisdiction". Subject to federal restrictions and closures, waters subject to ANILCA Title VIII are open to fishing under state regulations. If you are subsistence fishing in waters under federal subsistence jurisdiction, you must comply with federal subsistence regulations and some state permit conditions or state regulations may be pre-empted.

To familiarize yourself with the federal regulations you may consult the *Subsistence Management Regulations for the Harvest of Fish and Shellfish on Federal Public Lands and Waters in Alaska* for details. Copies may be obtained at federal offices. Calling the federal agencies is also recommended as inseason closures or temporary regulatory changes can occur at anytime and may not be reflected in the annual regulatory publication.

For more information, or a copy of federal regulations, please contact:

U. S. Fish and Wildlife Service, Office of Subsistence Management:1-800-801-5108
Or any of the following agencies:
National Park Service907-257-2649
U. S. Fish and Wildlife Service1-800-478-1456
Bureau of Land Management907-271-5960
National Forests: U.S. Forest Service

ABSTRACT

This management plan provides an overview of the expected salmon outlooks, management issues, and harvest strategies for Yukon River summer and fall salmon fisheries in 2006. Subsistence, personal use, and commercial fisheries occur throughout the Yukon Area. The Yukon Area includes all waters of the Yukon River drainage in Alaska and all coastal waters of Alaska from Point Romanof south to Naskonat Peninsula. Management strategies may change inseason based upon assessment of salmon runs.

Key words: Yukon, Chinook, summer chum, fall chum, coho, outlook, strategy, management plan

1.0 INTRODUCTION

This document provides the 2006 outlook for Yukon Area salmon runs, as well as management strategies for subsistence, personal use, and commercial salmon fisheries. Subsistence fishing in portions of the Yukon Area is under dual management authority of the Alaska Department of Fish and Game (ADF&G) and the U.S. Fish and Wildlife Service (USFWS). Fishermen are reminded that they should consult both the State of Alaska fishing regulations and the Federal Subsistence Management Regulations for Federal Public Lands before fishing in the Yukon Area.

The Yukon Area includes all waters of Alaska within the Yukon River drainage and coastal waters from Point Romanof, northeast of Kotlik, to the Naskonat Peninsula. For management purposes the Yukon Area is divided into 7 districts and 10 subdistricts (Figure 1). Commercial fishing may be allowed along the entire 1,224 miles of the Yukon River in Alaska and along the lower 225 miles of the Tanana River. The Coastal District includes the majority of coastal marine waters within the Yukon Area and is only open to subsistence fishing. The Lower Yukon Area (Districts 1, 2, and 3) includes coastal waters of the Yukon River delta and that portion of the Yukon River drainage downstream of Old Paradise Village (river mile 301). The Upper Yukon Area (Districts 4, 5, and 6) is the Alaskan portion of the Yukon River drainage upstream of Old Paradise Village.

Chinook *Oncorhynchus tshawytscha*, chum *O. keta*, and coho *O. kisutch* salmon are harvested in Yukon River commercial, subsistence and personal use fisheries. In recent years Chinook salmon have become the primary commercial species. Yukon River chum salmon consists of an earlier and typically more abundant summer chum salmon run and a later fall chum salmon run. No directed commercial fishing has occurred for pink *O. gorbuscha* salmon within the Yukon River. Aboriginal, commercial, domestic, and sport salmon fisheries also occur in Canada, which are managed by the Canadian Department of Fisheries and Oceans (DFO).

2.0 OUTLOOK FOR 2006

2.1 CHINOOK SALMON

Yukon River Chinook salmon return primarily as age-5 and age-6 fish although age-4 and age-7 fish also contribute to the run.¹ The 4-year old component in 2005 was below average and the 5-year old component was above average. The previous 2 years (2004 and 2005) runs have been near average indicating good production from the poor runs of 1999 and 2000. Spawning ground

¹ Salmon ages contained in this document represent the combined freshwater and saltwater age.

escapements in 2000, the brood year producing 6-year old fish returning in 2006 were well below escapement goals throughout the drainage; however, the 2000 low return year produced a strong age-5 class that exceeded most escapement objectives in 2005. Recognizing strong Chinook salmon sibling relationships, the observed good production of the age-5 fish from the 2000 brood year increases expectations of an improved age-6 component for the coming 2006 run.

Assuming an approximately normal return of 5-year old and 6-year old fish, the 2006 run is expected to be average to below average and similar to the 2005 run. Given the uncertainties associated with 1999 and 2000 declines in escapement, it is anticipated the run will provide for escapements, support a normal subsistence harvest, and a below average commercial harvest. Fishery management will be based upon inseason assessments of the run. If inseason indicators of run strength suggest sufficient abundance exists to have a commercial fishery, the commercial harvest in Alaska could range from 30,000 to 60,000 Chinook salmon. This range of commercial catch is below the 10-year (1996-2005, not including the low return years of 2000-2001) average of approximately 58,766 Chinook salmon (Figure 2).

2.2 SUMMER CHUM SALMON

The strength of the summer chum salmon run in 2006 will be dependent on the production of the escapements from 2002 (age-4 fish) and 2001 (age-5 fish). The 2001 run of summer chum salmon was one of the poorest on record and none of the escapement goals were met. The summer chum salmon runs have exhibited steady improvements since 2001 with harvestable surpluses in each of the last 4 years (2002–2005). However, it appears that production was poorer for spawning tributaries in the lower portion of the drainage such as the Andreafsky and Anvik rivers the last 4 years, whereas production was much higher for spawning tributaries upstream of the Anvik River. Weak returns in chum salmon runs from 1998 through 2001 are attributed to reduced productivity, and not the result of low levels of parent year escapements. In 2005, a large number of 4-year old summer chum salmon returns were observed throughout the Arctic-Yukon-Kuskokwim Region (AYK). The BASIS (Bering-Aleutian Salmon International Survey) study has observed significant increases in juvenile chum salmon in the Bering Sea. Further, Bering Sea trawl bycatch has observed increases in adult chum. Although all of these fish are not bound for Western Alaska, it is an indicator of favorable ocean conditions and that chum ocean survival may have increased significantly.

If ocean conditions are more conducive to survival, the run is anticipated to be average and provide for escapements, support a normal subsistence and commercial harvest. If inseason indicators of run strength suggest sufficient abundance exists for a commercial fishery, the commercial harvest in Alaska could range from 500,000 to 900,000 summer chum salmon depending on salmon market conditions.

2.3 FALL CHUM SALMON

A considerable amount of uncertainty has been associated with these run projections because unexpected run failures (1997 to 2002) were followed by a strong improvement in productivity from 2003 through 2005. Weakness in salmon runs before 2003 has generally been attributed to reduced productivity in the marine environment and not a result of low levels of parental escapement. Likewise, the recent improvements in productivity may be attributed to the marine environment. Projections have been presented as ranges since 1999 to allow for adjustments based on more recent trends in production. Historical ranges included the normal point projection as the upper end and the lower end was determined by reducing the projection by the average ratio of observed to predicted returns from 1998 to each consecutive current year through 2004. In 2005, the average ratio of the years 2001 to 2004 was used, in attempts to capture some of the observed improvement in the run.

Yukon River fall chum salmon return primarily as age-4 and age-5 fish, although age-3 and age-6 fish also contribute to the run (Table 1). The 2006 run will be comprised of parent years 2000 to 2003. Estimates of return per spawner based on brood year return were used to estimate production for 2000 and 2001 and an auto-regressive Ricker spawner-recruit model was used to predict returns from 2002 and 2003. The point estimate utilizes 1974 to 1983 odd/even maturity schedules to represent years of higher production. The 2006 projected point estimate is 1.2 million fall chum salmon with the following approximate age composition:

Brood		Estimated Production	Estimated	Contribution	2006
Year	Escapement	(R /S)	Production	Based on Age	Return
2000	212,376	1.87	397,143	0.1%	933
2001	337,904	8.04	2,716,748	37.7%	455,847
2002	384,932	2.52	970,029	56.5%	684,126
2003	684,310	1.92	1,313,875	5.8%	69,771
Total expected run (unadjusted)				1,210,676	
Total expressed as a range based on the forecasted vs. observed returns from 1987 to 2005 (80% CI):				1.0 to 1.4 million	

Table 1.-Approximate age composition of fall chum salmon expected in 2006.

The forecast range is based on the upper and lower values of the 80% confidence bounds for the point projection. Confidence bounds were calculated using deviation of point estimates and observed returns from 1987 through 2005. Therefore, the 2006 run size projection is expressed as a range from 1.0 to 1.4 million fall chum salmon.

Escapements for the 2000 parent year that will contribute age-6 fish to the 2006 run were extremely poor and below the minimum drainage-wide escapement goal of 300,000 fall chum salmon. Both 2001 and 2002 escapements were within the drainage-wide escapement goal range but in the lower third. The major contributor to the 2006 fall chum salmon run is anticipated to be age-4 fish returning from the 2002 parent year. This is the second year of returns from the 2002 brood year, however stocks within the Tanana River drainage may have been affected by a magnitude 7.9 earthquake which occurred November 3, 2002. The epicenter was located within the Alaska Range on the Denali fault line and could have affected fall chum and coho salmon eggs incubating in gravels from the Toklat River in the Kantishna River drainage to the upper Tanana River mainstem including the Delta River area.

Age-3 fish are typically a small portion of the return, however of concern was the total lack of them in the 2005 return. In 2004, an exceptional return of approximately 130,000 age-3 fish, followed by a return of approximately 1.9 million age-4 fish in 2005 from the 2001 brood year may indicate a significant contribution of age-5 fish returning in 2006. The age-3 fish that returned in 2004 represented the second highest return on record and age-4 fish that returned in 2005 represented the highest return on record, both from the 2001 brood year. The return of age-4 fish from even-numbered brood years during the time period 1974 to 1999 typically averages 390,000 chum salmon, and ranges from a low of 175,000 for brood year 1988 to a high of 653,000 for brood year 1992. Based on the high production years from 1974 to 1983, the return of even-numbered brood

years averages only 619,000 chum salmon. Return of age-5 fish from even-numbered brood years during the time period 1974 to 1999 typically averages 179,000 chum salmon, and ranges from a low of 57,000 for brood year 1998 to a high of 418,000 for brood year 1990. Reduction in age-5 fish could be a function of competition with pink salmon or an indication during years of extremely high production fish come back earlier as indicated by extremely high percentages of age-3 and age-4 fish observed in the last 3 years. If the 2006 run materializes within the projected range it will be only the second time an even-numbered year will exceed 1.0 million fish, the only other being 1996.

The projection for 2006 is based on evident improvements in production observed in 2003, 2004 and the exceptional return in 2005. If the return is anywhere near the projected range, it will be well above the upper end of the Biological Escapement Goal (BEG) of 600,000 fall chum salmon. The run will be monitored in season to determine strength in relation to estimated range and what amount of harvest can be provided based on the levels stipulated in the Alaska *Yukon River Drainage Fall Chum Salmon Management Plan.* The 2006 projected run size should support normal subsistence fishing activities and indicates potential commercial harvests of 400,000 or more dependent upon available markets.

2.4 COHO SALMON

Although comprehensive escapement information on Yukon River drainage coho salmon is lacking, it is known coho salmon primarily return as age-4 fish and overlap in run timing with fall chum salmon. The major contributor to the 2006 coho salmon run will be the age-4 fish returning from the 2002 parent year. Based on Pilot Station sonar operations from 1995, and 1997 through 2005, the 2002 return was below average in abundance and near average in run timing. The Delta Clearwater River (DCR) was well above average in abundance in 2002, however evaluations of escapement in the Andreafsky (second lowest weir count), Nenana, and Richardson Clearwater River were average to below average. DCR is the major producer of coho in the upper Tanana River drainage, and the parent year escapement of 38,625 fish was more than double the upper end of the Sustainable Escapement Goal (SEG) range of 5,200 to 17,000 coho salmon. Based on coho escapements in the DCR abundance has been on the increase since 1972, in particular within the last decade. Assuming average survival, the 2006 coho salmon run, is anticipated to be average to above average based on good escapements in 2002.

The Alaska *Yukon River Coho Salmon Management Plan* allows a directed commercial coho salmon fishery, but only under unique conditions. Directed coho salmon fishing is dependent on the assessed levels of return of both coho and fall chum salmon since they migrate together. Based on the projected 2006 fall chum salmon run expectations and the anticipated strong coho salmon outlook, the combined 2006 Yukon River fall runs should be adequate to support a commercial coho harvest of 50,000 to 70,000 fish.

3.0 MANAGEMENT STRATEGY FOR 2006

ADF&G manages Yukon Area salmon according to policies and regulations established by the Alaska Board of Fisheries (BOF). Management of the Yukon Area commercial salmon fishery is complex due the mixed stock nature of the fishery, increased efficiency of the commercial fleet, allocation issues, and the complication of State/Federal dual management regimes for the subsistence fishery in approximately half the drainage. The Yukon River Drainage Subsistence Salmon Fishery Management Protocol provides guidelines for coordinated management with federal agencies concerning subsistence fisheries in waters subject to Federal reserved water

rights within the Yukon River drainage. However, state and federal managers may not agree on specific management actions, which results in differing regulations for waters subject to applicable federal management.

The *Policy for Statewide Salmon Escapement Goals* (Escapement Goal Policy: 5 AAC 39.223) and the *Policy for the Management of Sustainable Salmon Fisheries* (Sustainable Salmon Policy: 5 AAC 39.222) define various levels of escapement in a manner consistent with sustained yield. Escapement objectives that were previously estimated in the absence of a stock specific catch estimate and used as an index, or as an escapement estimate, are now defined as a SEG. Tables 2, 3, and 4 list BEGs, SEGs, and Optimal Escapement Goals (OEGs) that will be used for inseason management and postseason assessment. The Canadian Chinook salmon objective and fall chum salmon escapement objectives are based on limited scientific information and are not classified as a SEG or a BEG. These objectives are negotiated by the U.S./Canada Panel annually as stipulated in the treaty agreement.

Table 2Escapement goals for Chinook salmon.

Stream	Goal	Type of Goal
East Fork Andreafsky River Aerial Survey	960-1,900	SEG
West Fork Andreafsky River Aerial Survey	640-1,600	SEG
Anvik River Aerial Survey	1,100-1,700	SEG
Nulato River Aerial Survey	940-1,900	SEG
Gisasa River Aerial Survey	420-1,100	SEG
Chena River Tower	2,800-5,700	BEG
Salcha River Tower	3,300-6,500	BEG
Canada Mainstem Tagging Rebuilding Goal	28,000	*

* The US-Canada Panel agreed to an interim spawning escapement objective of 28,000 in Canada for 2006.

Table 3.-Escapement goals for summer chum salmon.

Stream	Goal	Type of Goal
East Fork Andreafsky River Weir	65,000-130,000	BEG
Anvik River Sonar	350,000-700,000	BEG
Drainage-wide Escapement (above Pilot Station)*	600,000-1,600,000	OEG

• Inriver run goal: This is a specific management objective for salmon stocks that are subject to harvest upstream of the point where escapement is estimated.

Table 4.-Escapement goals for fall chum salmon.

Stream	Goal	Type of Goal
Drainage-wide Escapement	300,000-600,000	BEG
Tanana River drainage	61,000–136,000	BEG
Delta River	6,000–13,000	BEG
Toklat River	15,000–33,000	BEG
Upper Yukon Tributaries	152,000-312,000	BEG
Chandalar River	74,000–152,000	BEG
Sheenjek River	50,000-104,000	BEG
Fishing Branch	28,000	*
Canadian Yukon River Mainstem	80,000	**

*Interim Goal agreed to by the Yukon River Panel for the 2006 season

**Goal agreed to by the Yukon River Panel for the 2006 season.

3.1 ALASKA BOARD OF FISHERIES ACTIONS

In response to the guidelines established in the Sustainable Salmon Policy, the BOF determined the Yukon River Chinook and fall chum salmon stocks to be yield concerns during the September 2000 work session. This determination was based on the inability, despite the use of specific management measures, to maintain expected yields, or harvestable surpluses, above the stock's escapement needs since 1998 and the anticipated low harvest level in 2001. In addition, the BOF classified the Yukon River summer chum and Toklat and Fishing Branch River fall chum salmon stocks as management concerns. The determination of the management concerns was based on the chronic inability to meet existing escapement goals for the summer chum stock since 1998 and for the Toklat and Fishing Branch Rivers fall chum salmon stocks since 1997.

During the January 2004 BOF meeting, the BOF addressed stocks of concern action plans and regulatory proposals. The Chinook salmon stock was continued as a stock of concern at the yield level and summer chum at the management level. The drainage-wide fall chum salmon stock also remains unchanged as a yield concern. In 2001, the Toklat River fall chum salmon stock was declared a management concern because it did not meet the established escapement goal at the time. Since then, the BEG analysis has been finalized and the BOF found that the Toklat River stock does not meet the criteria of a management concern. Also, the Fishing Branch River fall chum salmon stock is under the purview of the US/Canada Panel and therefore the BOF does not have the authority to make the designation. Both the Toklat and Fishing Branch River fall chum salmon stocks were removed from the yield concern list, but remain included in the drainage-wide Yukon River fall chum salmon stock classification as a yield concern.

3.2 SUBSISTENCE FISHERY

Subsistence fishing has the highest priority among all uses of the resource in the State of Alaska and occurs throughout most of the Yukon River Area. When the salmon stocks are abundant and commercial fishing will occur, it is necessary to place some restrictions on the subsistence fishery in order to enforce commercial fishing regulations. For example, subsistence salmon fishing is closed in most areas 24 hours prior to the commercial salmon fishing season to discourage the illegal sale of subsistence caught salmon or salmon roe. However, substantially more fishing time is allowed throughout the fishing season for subsistence than for commercial activities.

The subsistence salmon fishery will be based on a schedule and implemented chronologically by ADF&G consistent with migratory timing as the run progresses upstream. The subsistence salmon fishing schedule is based on current or past fishing schedules and provides reasonable opportunity for subsistence during years of normal to below average runs. The objectives of the schedule are to 1) reduce harvest early in the run when there is a higher level of uncertainty, 2) spread the harvest throughout the run to reduce harvest impacts on any particular component of the run and 3) provide subsistence fishing opportunity among all users during years of low salmon runs. Table 5 shows the 2006 subsistence fishing schedule based in regulation 5 AAC 01.210 and 5 AAC 05.360. Depending on run strength, the schedule is subject to change.

Table 5.-Yukon Area subsistence salmon fishing schedule, 2006.

Area	Regulatory subsistence salmon fishing periods	Schedule to begin	Days of the week
Coastal District	7 days/week	by regulation	M/T/W/TH/F/SA/SU – 24 hours
District 1	Two 36-hour periods/week	May 29, 2006	Mon. 8 pm to Wed. 8 am /Thu. 8 pm to Sat. 8 am
District 2	Two 36-hour periods/week	May 31, 2006	Wed. 8 pm to Fri. 8 am / Sun. 8 pm to Tue. 8 am
District 3	Two 36-hour periods/week	June 2, 2006	Tue. 8 am to Wed. 8 pm / Fri. 8 am to Sat. 8 pm
District 4	Two 48-hour periods/week	June 11, 2006	Sun. 6 pm to Tue. 6 pm / Wed. 6 pm to Fri. 6 pm
Koyukuk River	7 days/week	By Regulation	M/T/W/TH/F/SA/SU – 24 hours
Subdistricts 5-A, B, C	Two 48-hour periods/week	June 20, 2006	Tue. 6 pm to Thu. 6 pm /Fri. 6 pm to Sun. 6 pm
Subdistrict 5-D	7 days/week	By Regulation	M/T/W/TH/F/SA/SU – 24 hours
District 6	Two 42-hour periods/week	By Regulation	Mon. 6 pm to Wed. Noon /Fri. 6 pm to Sun. Noon
Old Minto Area	5 days/week	By Regulation	Friday 6pm to Wednesday 6pm

Note: this schedule	is subject to	change depending of	on run strength.
i totet this selled and	is subject to	enange aepenang (

Once it has been determined there is a harvestable surplus of salmon in excess of subsistence uses, the subsistence fishing schedule can revert to the schedule specified in 5 AAC 01.210, (c-h) FISHING SEASONS AND PERIODS, unless modified by emergency order.

During closed subsistence salmon fishing periods, subsistence fishing for whitefish, suckers, and other non-salmon species will be allowed throughout the drainage. Gillnets with greater than 4 inch mesh must be removed from the water and fish wheels may not be operated during closed subsistence salmon fishing periods in an effort to avoid salmon species. In addition, gillnets used to take species other than salmon during subsistence salmon closures are limited to 60 feet in length. This opportunity to target non-salmon species, while protecting the salmon stocks of concern, may be discontinued if found ineffective at adequately reducing salmon harvest. Subsistence fishing permits are required for Subdistricts 6-A and 6-B in the Tanana River drainage, portions of District 5 in the upper Yukon River drainage near the Haul Road Bridge, and from above the community of Fort Yukon to the U.S./Canada border.

The summer and fall chum salmon management plans adopted by the BOF provide guidelines for managing subsistence salmon fisheries based on inseason run size projections. If subsistence harvest reductions are necessary, efforts will be made to spread the burden of conservation throughout the drainage. Potential harvest reduction measures include gear restrictions, reductions in fishing time, or extended periods of closed fishing. Conservation of salmon may require fish wheels to be equipped with a live box or live chute.

ADF&G requires fishermen to keep track of their subsistence salmon harvests on their permit in permit areas. Subsistence fishers in permit areas are reminded that they must have their permit in possession while fishing. In non-permit areas, ADF&G conducts a postseason harvest survey and encourages fishermen to use catch calendars to keep track of their harvest. Non-permitted fishermen who did not receive a subsistence salmon calendar by mail may obtain one by contacting ADF&G in Emmonak or Fairbanks. ADF&G has prepaid postage for the calendar in an effort to encourage fishermen to use and return catch calendars. Additionally, a lottery

awarding two \$100 cash prizes will be conducted following the season for which all households that have returned properly filled out calendars will be entered.

3.2.1 Districts 1, 2, and 3

The subsistence salmon fishing schedule in Districts 1, 2, and 3 will begin with two, 36-hour periods per week. During the Chinook and summer chum salmon commercial fishing season, subsistence salmon fishing will be closed 18 hours before, during, and 12 hours following a commercial salmon fishing period. During the fall season, subsistence salmon fishing will be closed 12 hours before, during, and 12 hours following each District 1, 2, or 3 commercial salmon fishing period. During the commercial season, dorsal fins are required to be removed from subsistence caught Chinook salmon.

3.2.2 District 4

The subsistence salmon fishing schedule in District 4 is two, 48-hour periods per week. Regulations separate subsistence fishing periods from commercial fishing periods in Subdistrict 4-A. By regulation, during the commercial salmon fishing season, subsistence salmon fishing with set nets and fish wheels will be closed 12 hours before, during, and 12 hours following each Subdistrict 4-A commercial salmon fishing period. Also by regulation, subsistence fishing for Chinook salmon with drift gillnets will be allowed for two 48-hour periods each week by emergency order during the commercial fishing season. However, if a small commercial fishery with little effort occurs in Subdistrict 4-A, subsistence fishing may be allowed five days per week and uninterrupted by commercial periods.

If the commercial salmon fishing season is opened in Subdistricts 4-B and 4-C, managers will attempt to coincide allowable commercial salmon fishing periods with the traditional subsistence salmon fishing schedule. If subsistence salmon fishing opportunities in District 4 are not sufficient to meet needs due to the commercial fishing schedule, additional subsistence-only fishing time will be allowed. When ADF&G announces a commercial fishing closure that will last longer than 5 days in duration during the commercial salmon season in District 4, subsistence salmon fishing will be allowed 5 days per week, unless modified by emergency order.

From November 1 through June 31, waters open for subsistence fishing in the Koyukuk River drainage are expanded to include the Middle Fork of the Koyukuk River upstream of its confluence with the North Fork, and the South Fork of the Koyukuk River upstream from the mouth of the Jim River. A household subsistence fishing permit is required as a condition of this increased fishing opportunity. Only gillnet gear is allowed and the mesh size may not exceed $3\frac{1}{2}$ inches. This was done in an effort to protect salmon species.

3.2.3 District 5

The Subdistricts 5-A, 5-B, and 5-C subsistence fishing schedule is two, 48-hour fishing periods per week. In Subdistrict 5-D, subsistence salmon fishermen may harvest salmon 7 days per week throughout the season unless restricted by emergency order. Attempts will be made to coincide the subsistence salmon fishing schedule with commercial periods. Additionally, "subsistence only" salmon fishing periods may also be scheduled. When ADF&G announces a commercial fishing closure that will last longer than 5 days in duration during the commercial salmon season in Subdistricts 5-A, 5-B, and 5-C, subsistence salmon fishing will be allowed 5 days per week, unless modified by emergency order.

Regulations require subsistence fishermen to obtain subsistence fishing permits in portions of District 5. Permits are required on the Yukon River from the western tip of Garnet Island to the Dall River including the community of Rampart and the Haul Road bridge area. Permits are also required for portions of the Yukon River near the communities of Circle and Eagle from Twenty-two Mile Slough to the U.S./Canada border. Subsistence fishermen must obtain a permit prior to subsistence fishing which can be done by contacting ADF&G's office in Fairbanks. Permits can be issued in person, by mail, and more recently by email. All permit holders are required to report harvest information on their permits and return their permits to ADF&G at the end of the fishing season.

3.2.4 District 6

Within the majority of Subdistricts 6-A and 6-B, the subsistence salmon fishing schedule is two, 42-hour periods per week from 6:00 p.m. Monday until 12 noon Wednesday and from 6:00 p.m. Friday until 12 noon Sunday. Exceptions are within the Old Minto Area where subsistence salmon fishing is allowed 5 days a week from 6:00 p.m. Friday until 6:00 p.m. Wednesday and within the Kantishna River, which is open 7 days per week.

Regulations require subsistence salmon permits in District 6, the Tanana River drainage, except for Subdistrict 6-C, which is managed under personal use regulations (see Section 3.3). Subsistence salmon fishermen can obtain a permit by contacting the ADF&G office in Fairbanks. Subsistence permit holders in that portion of Subdistrict 6-B, from a point 3 miles upstream of the mouth of Totchaket Slough to the upper boundary of Subdistrict 6-B, are required to report the number of salmon taken to ADF&G each week. Permit holders can report their weekly catch on a message recording at (907) 459-7388. All Tanana River subsistence permit holders are required to record their harvest information on their permit and return expired permits to ADF&G's office in Fairbanks at the end of the fishing season.

3.3 PERSONAL USE FISHERY

Subdistrict 6-C falls entirely within the Fairbanks Nonsubsistence Area and is managed under personal use regulations. Personal use salmon fishing permits are required in Subdistrict 6-C and can be obtained from ADF&G's office in Fairbanks. Personal use fishermen must possess a valid State of Alaska resident sport fishing license and report their harvests to ADF&G each week. Only one personal use salmon permit per household is allowed annually. The annual possession limit per permit holder is 10 Chinook salmon and 75 chum salmon for periods through August 15, and 75 chum and coho salmon in combination for the time period after August 15. Subdistrict 6-C fishery harvest limits are 750 Chinook, 5,000 summer chum, and 5,200 fall chum and coho salmon combined. If a harvest limit is reached inseason, the Subdistrict 6-C personal use fishery will be closed.

The personal use fishing schedule is two, 42-hour periods/week by regulation and fishing is from 6:00 p.m. Monday until noon Wednesday and 6:00 p.m. Friday until noon Sunday. Whitefish and suckers may also be taken with dip nets under personal use fishing regulations and a separate personal use whitefish/sucker permit is required.

3.4 COMMERCIAL FISHERY AND REPORTING REQUIREMENTS

All processors, buyers, and catcher/sellers of salmon are required to register with ADF&G before operating in the Yukon Area. Processors, buyers and catcher/sellers in Districts 1, 2, and 3 must register with ADF&G's office in Emmonak. Processors, buyers, and catcher/sellers in Districts 4, 5, and 6 must register with ADF&G's office in Fairbanks. Registered salmon buyers are required to

provide a verbal report of their salmon purchases within 18 hours following the closure of a commercial fishing period. Buyers may verbally report harvest information in the Upper Yukon Area after office hours by calling a 24-hour message recording at (907) 459-7388. Buyers are also required to mail or deliver fish tickets to ADF&G within 48 hours following the closure of each commercial fishing period in the Lower Yukon Area. In the Upper Yukon Area, buyers are required to mail or deliver fish tickets to ADF&G within 36 hours following the closure of each commercial fishing period. If there is incomplete reporting, ADF&G may delay additional commercial fishing periods until the needed harvest reports are received. In addition, it is very important for buyers to accurately report on each fish ticket the statistical area where salmon were harvested.

All salmon caught by Alaska Commercial Fisheries Entry Commission (CFEC) permit holders during commercial periods in which salmon roe was sold shall be reported as numbers of fish on fish tickets in numbers of males and females. Buyers are requested to ensure this information is reported on fish tickets. Regulations also require commercial fishermen in Subdistrict 6-C to report, on each fish ticket, the number of salmon harvested but not sold during commercial fishing periods.

3.5 CHINOOK AND SUMMER CHUM SALMON COMMERCIAL SEASON

Inseason Chinook salmon run assessment will be based on lower river test fisheries, subsistence catch reports, age and sex composition, and preliminary sonar passage and escapement monitoring information. As in years past, ADF&G will participate in Yukon River Drainage Fisheries Association (YRDFA) teleconferences inseason to gather information from the public, disseminate project information, and to discuss run status and management actions. The YRDFA teleconferences have provided an excellent venue for not only distributing information, but also to provide tentative management actions for YRDFA and public participants to comment on. More recently, management decisions have been made with recommendations from these teleconferences.

There is a Chinook salmon and a Summer Chum Salmon Management Plan which guide ADF&G management actions. Table 6 summarizes the Summer Chum Salmon Management Plan. If the abundance of summer chum salmon in 2006 is similar to that in 2005, a directed summer chum salmon fishery will be allowed provided markets are available to sell the catch.

Summer Chum Salmon Management Plan Overview							
	RECO	OMMENDED N	MANAGEMEN	ΓΑCTION			
Projected Run Size ¹	Commercial	Personal Use	Sport	Subsistence	Targeted Drainage-wide Escapement		
600,000 or less	Closure	Closure	Closure	Closure ²	≤600,000		
600,001 to 700,000	Closure	Closure	Closure	Possible Restrictions ²			
700,001 to 1,000,000	Restrictions ²	Restrictions ²	Restrictions ²	Normal Fishing Schedules	-		
Greater than 1,000,000	Open ³	Open	Open	Normal Fishing Schedules	<u>≥</u> 800,000		

Table 6.–Summary of the Summer Chum Salmon Management Plan.

¹ PROJECTED RUN SIZE: Mainstem river sonar passage estimate plus the estimated harvests below the sonar site and the Andreafsky River escapement.

² The fishery may be opened or less restrictive in areas that indicator(s) suggest the escapement goal(s) in that area will be achieved.

³ DRAINAGE-WIDE COMMERCIAL FISHERIES: The harvestable surplus will be distributed by district or subdistrict in proportion to the guidelines harvest levels established in 5 AAC 05.362 (f) and (g) and 5 AAC 05.365 if buying capacity allows.

3.5.1 Districts 1, 2, and 3

If the Chinook salmon run in 2006 is similar to the run in 2005, a directed Chinook salmon commercial fishery will be possible. Typically, the first commercial opening occurs at the first quarter point of the run. This management strategy provides for passage of a portion of the early run segment through the lower river districts before commercial fishing starts. In 2006, based on the preseason projection, the management strategy is to schedule a commercial fishing period, near the first quarter point (historically, June 15) for Chinook salmon in District 1 or 2, which may be of short duration, and continue with spreading the harvest over the middle 50% of the run. Additional harvest after the third quarter point depends on information from assessment projects and available markets. Lower Yukon River setnet test fishing catch per unit effort (CPUE) and Pilot Station sonar data will be used for relative timing and abundance information. The opening of the fishing season is normally announced 48 hours in advance to provide fishermen and buyers adequate time to prepare.

Directed Chinook salmon commercial fishing periods with unrestricted mesh size gillnets are anticipated to be 6 to 9 hours in duration, but may be as short as 2 hours. The fishery has become more actively managed and fishing periods may be scheduled further apart, if necessary, to spread the commercial harvest across the run. Districts 1 and 2 have a combined guideline harvest range and because of the influence of tides affecting efficiency in the coastal portion of District 1 and market conditions, there may not be an equal amount of fishing time for each district.

Any summer chum salmon directed commercial fishing in Districts 1 and 2 will be dependent on market conditions. If a market exists, 6 inches or smaller mesh size gillnets will be utilized to direct the harvest toward summer chum salmon.

Commercial fishing periods may be established in District 3 based on input from buyers and fishermen. Regulations allow a permit holder registered in District 1, 2 or 3 to transfer to another district by contacting a representative of ADF&G and following a 72-hour waiting period. Only one district transfer per fisher is allowed in the Lower Yukon Area prior to July 15.

3.5.2 District 4

Historically, the first District 4 commercial fishing period usually occurs between June 21 and June 25. A BOF regulation passed in January 2004 allows fish wheel permit holders to use set gillnets in Subdistrict 4-A during commercial fishing periods established by emergency order when it is necessary for the conservation of chum salmon. This allows commercial fishermen, who normally target summer chum salmon, to participate and direct their efforts towards Chinook salmon during a poor chum run. Management for summer chum salmon will be dependent on buyer input in consideration of market quality and capacity. Permit holders are reminded that Chinook salmon roe taken in Subdistrict 4-A may not be sold.

If commercial fishing is allowed, it is anticipated Subdistricts 4-B and 4-C would be placed on a schedule of two 48-hour periods per week beginning at 6:00 p.m. Sunday and 6:00 p.m. Wednesday. Subdistricts 4-B and 4-C may open earlier than Subdistrict 4-A to allow harvest of earlier migrating Chinook salmon. Historically, there is a much lower harvest of summer chum salmon in Subdistricts 4-B and 4-C than in Subdistrict 4-A when directing harvest at Chinook salmon.

3.5.3 Anvik River Management Area

The Anvik River may be opened to summer chum salmon commercial fishing if the escapement is anticipated to exceed 500,000 fish. Fishing periods in the Anvik River will be based upon size of the surplus available for commercial harvest and the availability of a commercial market. The intent is to allow a harvest of Anvik River summer chum salmon that is in excess of the spawning escapement goal and to decrease harvest pressure on non-Anvik River summer chum salmon stocks. Permit holders are reminded that all Chinook salmon caught during Anvik River commercial fishing periods must be released alive.

3.5.4 District 5

Assessment of run abundance and timing from downstream districts, along with subsistence catch reports, will be used to determine a commercial season opening. By regulation, no commercial fishing will be allowed in Subdistrict 5-A during the Chinook and summer chum salmon fishing season.

If commercial fishing is allowed in Subdistricts 5-B and 5-C, it is anticipated that fishing periods would be 12-hours in duration. For Subdistrict 5-D, 24-hour commercial fishing periods are typical. This allows ADF&G to monitor and maintain the harvest within guideline harvest ranges. In years with average returns and run timing, the first commercial fishing period usually occurs between June 25 and July 5 in Subdistricts 5-B and 5-C, and between July 1 and July 10 in Subdistrict 5-D.

3.5.5 District 6

District 6 is managed inseason using salmon run strength and timing indicators in the Tanana River drainage including test fish wheel catches near the community of Nenana and escapement information on Chinook and summer chum salmon collected by tower counting projects on the Chena and Salcha Rivers. The District 6 commercial fishing season typically opens in early to mid-July. ADF&G can exceed the upper end of the guideline harvest ranges in years when it has been determined that escapement goals and subsistence needs will be met.

Directed summer chum salmon commercial fishing periods would likely occur later in July and into August and will depend on inseason run assessment. The length and duration of commercial fishing periods will depend on run strength and buyer capacity.

3.6 FALL CHUM AND COHO SALMON COMMERCIAL SEASON

The 2006 fall chum salmon outlook is for an above average run and coho salmon are expected to be average to above average. A commercial fishery for both chum and coho salmon is anticipated. In managing the 2006 Yukon River fall chum salmon fishery, ADF&G will follow guidelines provided by the BOF in 5 AAC 01.249 *Yukon River Drainage Fall Chum Salmon Management Plan,* which was amended by the BOF in January 2004. The plan stipulates that directed fall chum salmon commercial fisheries may only be allowed on the projected surplus of the run above 600,000 fall chum salmon for the entire Yukon River drainage. There is an exception to this plan where commercial fishing may be allowed in portions of the drainage where escapement and subsistence needs are projected to be exceeded and when the drainage-wide run size is projected to be greater than 500,000. Since the 2006 preseason projection is for a run size ranging from 1.0 to 1.4 million fall chum salmon, it is anticipated that

the run will provide sufficient abundance for escapement and subsistence needs and may exceed commercial market capacity. Table 7 summarizes the fall chum salmon management plan.

Fall Chum Salmon Management Plan Overview								
Projected Run	RECON	- Targeted Drainage-wide						
Size ¹	Commercial	Personal Use	Sport	Subsistence	Escapement			
300,000 or less	Closure	Closure	Closure	Closure ²				
300,000 to 500,000	Closure	Closure ²	Closure ²	Possible Restrictions ^{2,3}	-			
500,000 to 600,000	Restrictions ²	Open	Open	Pre-2001 Fishing Schedules	- 300,000 to 600,000			
Greater than 600,000	Open ⁴	Open	Open	Pre-2001 Fishing Schedules	-			

Table 7.-Summary of the Fall Chum Salmon Management Plan.

¹ PROJECTED RUN SIZES use the best available data (including preseason projections, mainstem river sonar passage estimates, test fisheries indices, subsistence and commercial fishing reports, and passage estimates from escapement monitoring projects)

² The fishery may be opened or less restrictive in areas that indicator(s) suggest the escapement goal(s) in that area will be achieved.

³ Subsistence fishing will be managed to achieve a minimum drainage-wide escapement goal of 300,000.

⁴ DRAINAGE-WIDE COMMERCIAL FISHERIES may be open and the harvestable surplus above 600,000 will be distributed by district or subdistrict (in proportion to the guidelines harvest levels established in 5 AAC 05.365 and 5 AAC 05.367.

The 2006 coho salmon fishery will be managed consistent with regulation 5 AAC 05.369 *Yukon River Coho Salmon Management Plan.* The plan allows a directed coho salmon commercial fishery under certain conditions due to overlapping run timing with fall chum salmon. Therefore, the commercial harvest of coho salmon will likely be dependent upon the abundance of fall chum salmon and accompanying management strategies used to harvest fall chum salmon. In 2006 it is anticipated that some commercial fishing for both fall chum and coho salmon will occur simultaneously.

ADF&G will monitor the fall salmon runs inseason by using the Pilot Station sonar passage estimates, lower Yukon River drift gillnet test fishery near Emmonak, the Mountain Village drift gillnet test fishery, subsistence catch reports, and, if available, commercial catch statistics. This information, in combination with the preseason expectation and the performance of the summer chum salmon run, will be the basis for initial management. The fall season outlook anticipates a commercial harvest of fall chum salmon of 100,000 to 400,000 and a potential coho salmon harvest of 50,000 to 70,000. Fishery managers will work closely with commercial buyers to maximize market capacity and distribute harvest.

3.6.1 Districts 1, 2, and 3

The majority of fall chum salmon enter the Yukon River from mid-July through early September in erratic pulses usually lasting 2 to 3 days. Typically, 4 or 5 large pulses occur each season. These pulses are often associated with onshore wind events and/or high tides. This entry pattern makes it difficult to accurately assess run strength inseason, particularly early in the season. Therefore, initial commercial fishing period length and frequency will be based on the performance of the summer chum salmon return, the distribution of fishing interest and on the assumption that there will likely be a surplus of fall chum salmon available drainage-wide for commercial harvest. Maintaining good salmon flesh-quality will be a primary objective. Managers will work closely with buyers to maximize opportunities to harvest good quality fish, to maximize available processing capacities and transportation opportunities, and to spread harvest throughout the fall salmon runs.

Regulations require District 1 commercial fishermen to register for the coastal *Set Net Only Area* prior to opening of the fall commercial season. Registration "sign-in" sheets will be available at Lower Yukon Area village post offices and at ADF&G's field office in Emmonak. There are provisions that allow fishermen to transfer into and out of the *Set Net Only Area*. After initial registration for the *Set Net Only Area*, a permit holder may not commercially fish for salmon in the remainder of District 1, or in another district, until 72 hours after re-registration with ADF&G. After the first fall season commercial fishing period, a permit holder not registered for the *Set Net Only Area* after re-registration with ADF&G. The re-registration and 72-hour waiting period begins at the time the notification is received and noted by ADF&G.

3.6.2 District 4

In January 2001, the BOF took regulatory action to include Subdistrict 4-A with the Subdistricts 4-B and 4-C guideline harvest range of 5,000 to 40,000 fall chum salmon. In years with average run timing and a commercially harvestable surplus, the first District 4 fall season commercial fishing period normally occurs in early to mid-August. In the event a directed coho salmon commercial fishery is allowed, a commercial fishing period in Subdistrict 4-A may only occur on or after August 20 and would close by September 15. No more than 32 hours of commercial fishing time may be allowed per week. It is anticipated that there will be a surplus available for commercial harvest, however weak market conditions may limit commercial harvests in the district for 2006.

3.6.3 Subdistricts 5-B, 5-C, and 5-D

In years with average run timing and a commercially harvestable surplus, the first fall season commercial fishing period in Subdistricts 5-B and 5-C typically occurs in mid-August with Subdistrict 5-D starting later in August or early September. Market interest has been weak in recent years and will likely dictate commercial fishing opportunity. Commercial fishing periods are usually scheduled concurrent with subsistence periods, but may be shifted to accommodate market limitations.

3.6.4 Subdistrict 5-A and District 6

Management of Subdistrict 5-A and District 6 is outlined in regulation 5 AAC 05.367 *Tanana River Salmon Management Plan.* This management plan directs ADF&G to manage Subdistrict 5-A and District 6 based on the stock status and timing of salmon bound for, and into, the Tanana River. Based on tagging studies conducted in 1979 and 1980, it is believed that the majority of fall chum and coho salmon harvested in Subdistrict 5-A are bound for the Tanana River, located in District 6.

ADF&G will initially manage the fall season in Subdistrict 5-A and District 6 based on the run strength and timing of the overall Yukon River fall chum salmon run. As the run progresses into the Tanana River, the Tanana and Kantishna River mark–recapture tagging projects will be used to assess the run size in the Tanana River portion of the drainage along with other harvest and test fish wheel information.

The Tanana River management plan allows Subdistrict 5-A commercial activities only during the fall season. In most years, the Subdistrict 5-A commercial fishery would be managed for a guideline harvest range of 0 to 4,000 pounds of fall chum salmon roe. No waste of carcasses will be permitted. In adopting this regulation, the BOF recognized that carcasses produced by this commercial roe fishery should be incorporated into the subsistence utilization in the village of Tanana.

Depending on the inseason Tanana River fall chum salmon run strength and timing indicators, ADF&G does have the authority to manage Subdistrict 5-A and District 6 for a different harvest level within the guideline harvest range or to exceed the guideline harvest range. The first fall season commercial salmon fishing period normally occurs in early to mid-September. Managers will work closely with commercial buyers and fishermen in coordinating fishing periods to utilize available markets efficiently. Commercial and subsistence fishing periods are typically opened concurrently.

3.7 GUIDELINE HARVEST RANGES

Table 8 shows a summary of the guideline harvest ranges for all districts in the Yukon Area for the commercial harvest of Chinook, summer, and fall chum salmon.

4.0 U.S./CANADA YUKON RIVER SALMON PANEL AGREEMENT

Negotiations were initiated in 1985 between the U.S. and Canada regarding a Yukon River salmon treaty. In December 2002, the United States and Canada signed an agreement that set salmon harvest share target ranges based on a postseason assessment of run strength for Chinook and fall chum salmon into the Canadian mainstem of the Yukon River. The Alaskan and Canadian fisheries will be managed consistent with stock rebuilding and conservation objectives that have been jointly developed.

For the 2006 season, the U.S./Canada panel has recommended to forego the Canadian Yukon River Mainstem Chinook salmon escapement goal of 33,000–44,000 and have agreed to a rebuilding spawning escapement goal of 28,000 Chinook salmon (for escapement options see JTC 2006). The panel agreed to a fall chum salmon Canadian Yukon River Mainstem spawning escapement objective of 80,000 chum salmon, and an interim spawning escapement goal of 28,000 chum salmon into the Fishing Branch River. Management plans were laid out to rebuild the Canadian Mainstem Chinook salmon stocks over two life cycles and rebuild the Canadian Branch River fall chum salmon stock over three lifecycles which is considered a 12-year period. The intent of these interim goals is to minimize hardships in the subsistence and aboriginal fisheries while continuing efforts towards rebuilding the stocks to higher levels.

	Chinook Salmon Guideline Harvest Range ^a							
District or	Lower		Midp	oint	Upper			
Subdistrict	Numbers	Percent	Numbers	Percent	Numbers	Percent		
1 and 2	0 to 60,000	89.1	90,000	91.6	120,000	92.9		
3	0 to 1,800	2.7	2,000	2.0	2,200	1.7		
4	0 to 2,250	3.3	2,550	2.6	2,850	2.2		
5-B & 5-C	0 to 2,400	3.6	2,600	2.6	2,800	2.2		
5-D	0 to 300	0.4	400	0.4	500	0.4		
6	0 to 600	0.9	700	0.7	800	0.6		
Total	67,350	100.0	98,250	100.0	129,150	100.0		

Table 8Guideline harvest ranges	and midpoin	its for com	imercial harvest	of Yukon River	Chinook,
summer, and fall chum salmon.					

			Summer Ch	um Salmon		
			Guideline Har	vest Range ^b		
District or	Low	er	Midp	oint	Upper	
Subdistrict	Numbers	Percent	Numbers	Percent	Numbers	Percent
1 and 2	0 to 251,000	62.8	503,000	62.9	755,000	62.9
3	0 to 6,000	1.5	12,500	1.6	19,000	1.6
4-A ^c	0 to 113,000	28.3	225,500	28.2	338,000	28.2
4-B & 4-C	0 to 16,000	4.0	31,500	3.9	47,000	3.9
5-B, -C, -D	0 to 1,000	0.3	2,000	0.3	3,000	0.3
6	0 to 13,000	3.3	25,500	3.2	38,000	3.2
Total	400,000	100.0	800,000	100.0	1,200,000	100.0

Anvik River Management Area roe cap of 100,000 pounds.^d

			Fall Chun	n Salmon					
_	Guideline Harvest Range ^e								
District or	Low	ver	Midp	oint	Upper				
Subdistrict	Numbers	Percent	Numbers	Percent	Numbers	Percent			
1, 2, and 3	60,000	82.5	140,000	71.2	220,000	68.6			
4	5,000	6.9	22,500	11.4	40,000	12.5			
5-B and 5-C	4,000	5.5	20,000	10.2	36,000	11.2			
5-D	1,000	1.4	2,500	1.3	4,000	1.2			
6	2,750	3.8	11,625	5.9	20,500	6.4			
Total	72,750	100.0	196,625	100.0	320,500	100.0			

Subdistrict 5A range of 0 to 4,000 pounds of roe.^f

^a The Chinook salmon guideline harvest ranges have been in effect since 1981.

^b Summer chum salmon guideline harvest ranges were established in February 1990 based on the average harvest shares from 1975–1989.

^c Or the equivalent roe poundage of 61,000 to 183,000 pounds or some combination of fish and pounds of roe.

^d The current Anvik River Management Area roe cap was established in March 1996.

^e The current fall chum salmon guideline harvest ranges were established in 1990.

^f Subdistrict 5-A was removed from the guideline harvest ranges for Chinook and summer chum and a separate guideline harvest range of 0–4,000 pounds of fall chum salmon roe was established in November 1998.

REFERENCES CITED

JTC (Joint Technical Committee of the Yukon River US/Canada Panel). 2006. Yukon River salmon 2005 season summary and 2006 season outlook. Alaska Department of Fish and Game, Division of Commercial Fisheries, Regional Information Report No. 3A06-03, Anchorage.

FIGURES

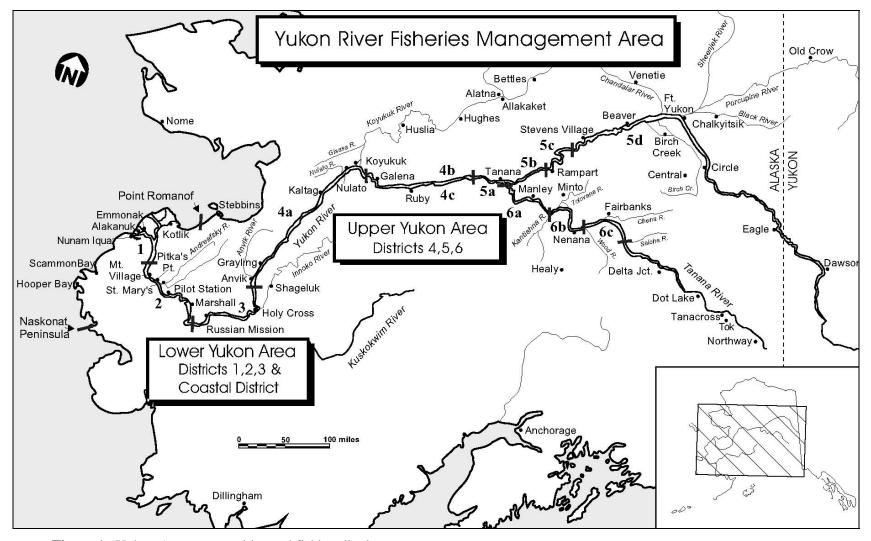
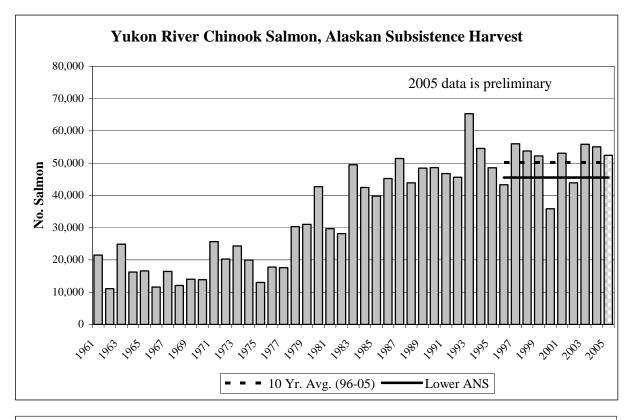
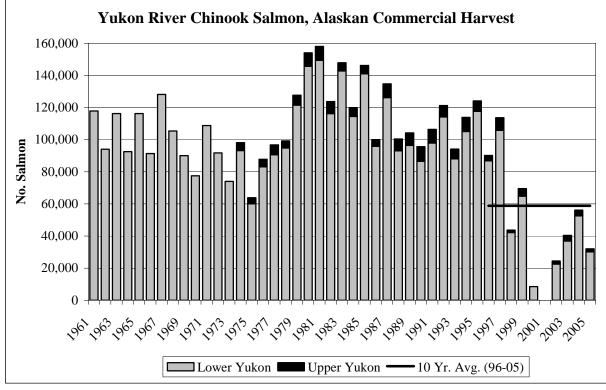


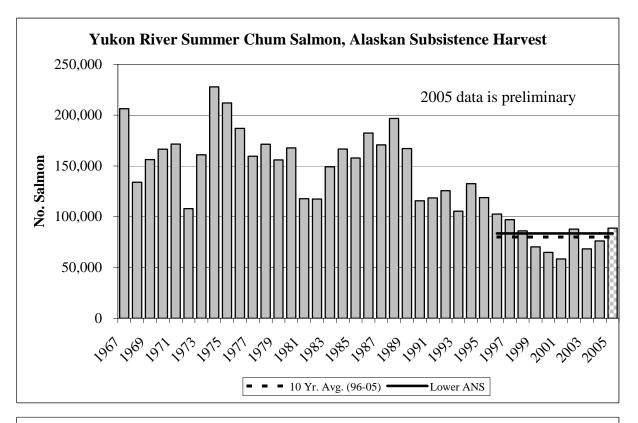
Figure 1.-Yukon Area communities and fishing districts.

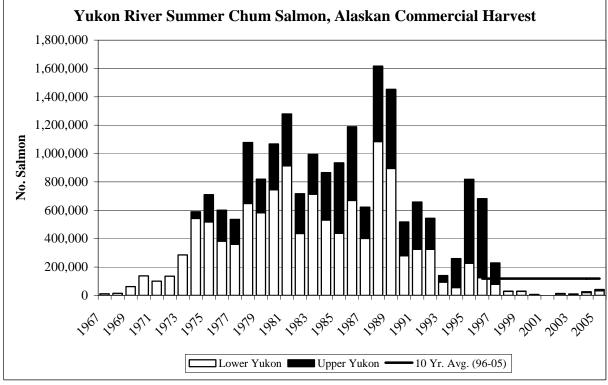




Note: ANS = Amount necessary for subsistence. 2005 subsistence data is preliminary.

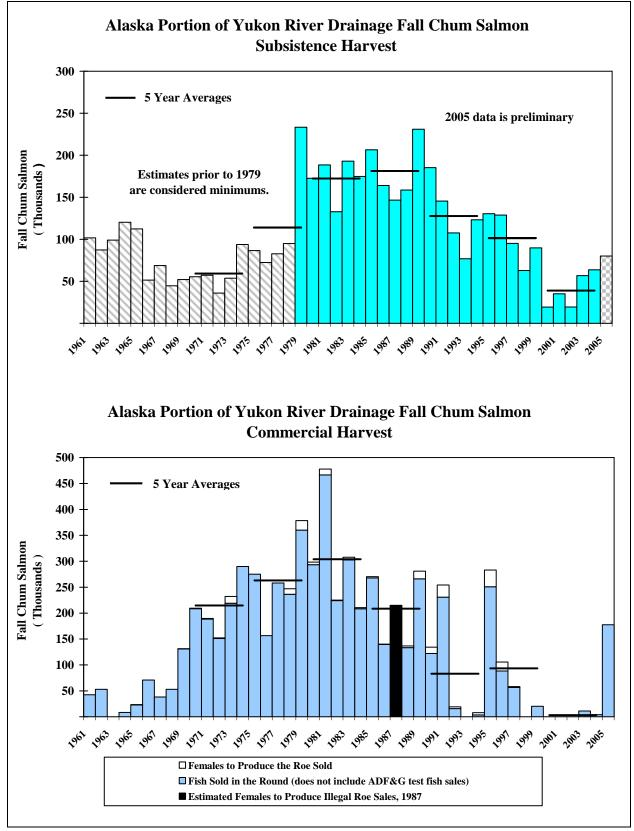
Figure 2.–Yukon River Chinook salmon subsistence and commercial harvests compared to the recent 10-year average, and the lower ANS range.





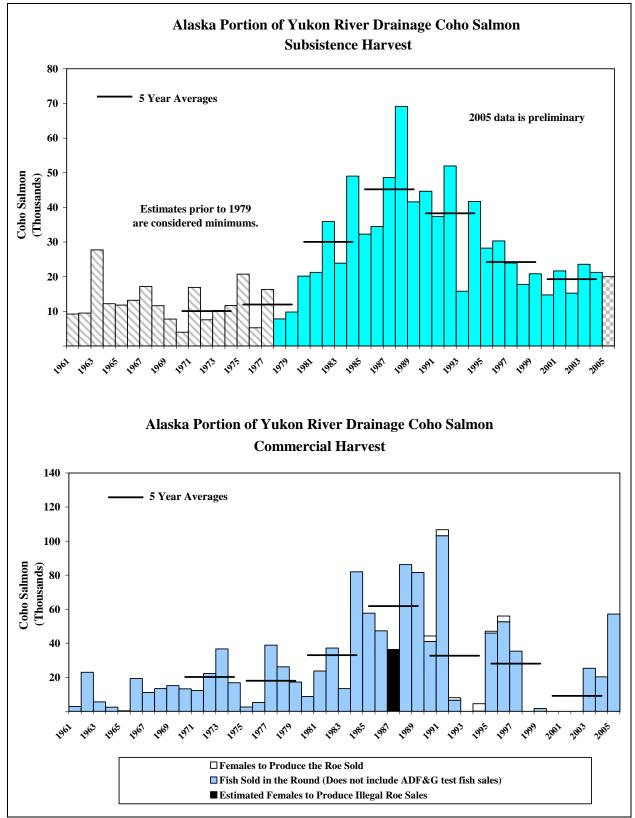
Note: ANS = Amount necessary for subsistence. 2005 subsistence data preliminary.

Figure 3.–Yukon River summer chum salmon subsistence and commercial harvests compared to the recent 10-year average, and the lower ANS range.



Note: 2005 subsistence data preliminary.

Figure 4.–Subsistence and commercial harvest of fall chum salmon, 1961 to 2005.



Note: 2005 subsistence data preliminary.

Figure 5.-Subsistence and commercial harvest of coho salmon, 1961 to 2005.

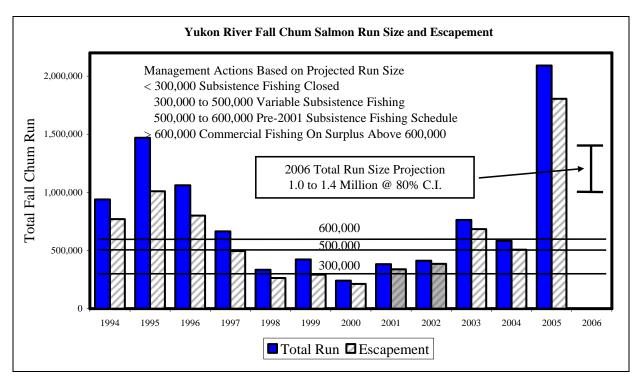


Figure 6.–Yukon River fall chum salmon management plan overview and comparison with historical run sizes.